





Identifier 12849

Land Registration District Wellington

Date Issued 25 February 2003

**Prior References** 

WN58B/202 WNB2/641

**Estate** Fee Simple

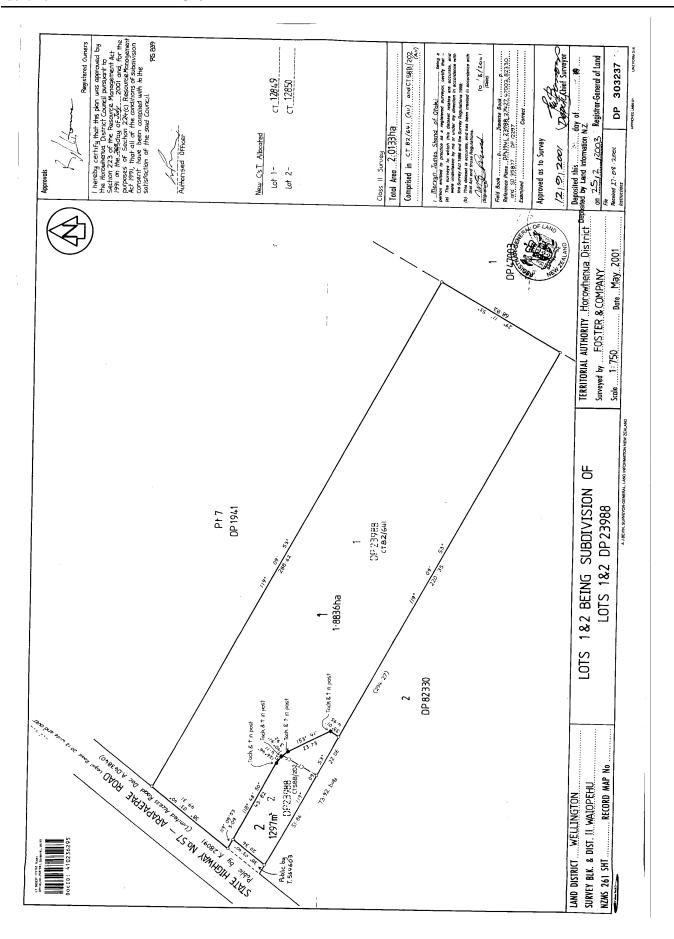
Area 1.8836 hectares more or less
Legal Description Lot 1 Deposited Plan 303237

**Registered Owners** 

Ronald James Horne and Robin Anne Horne

#### **Interests**

A043840 Gazette Notice declaring portion of No.57 State Highway to be a limited access road - 24.6.1974 at 9.30 am









Identifier 33713

Land Registration DistrictWellingtonDate Issued07 August 2002

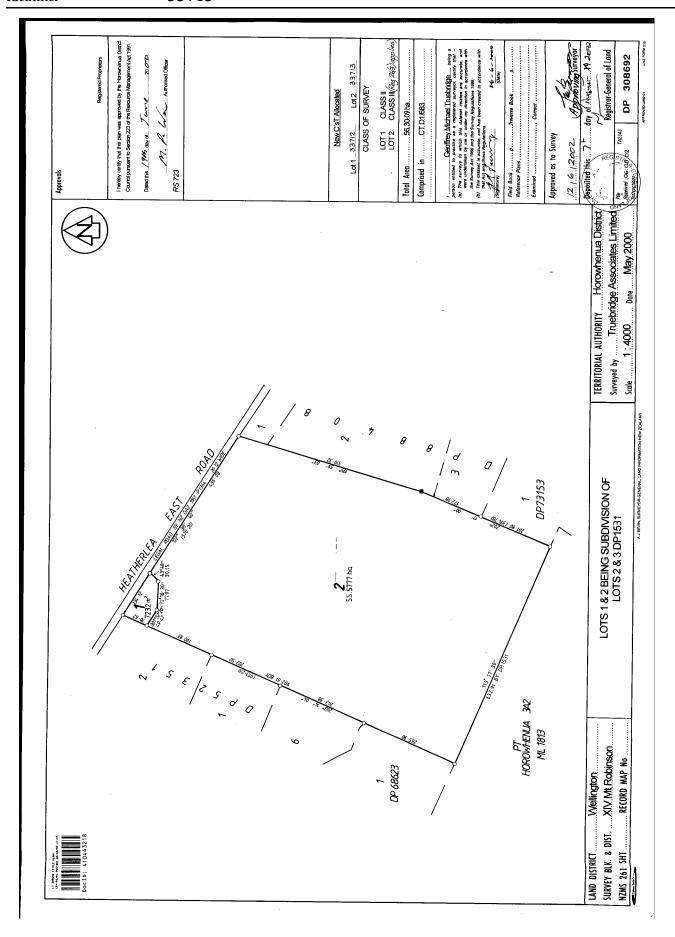
**Prior References** WND1/683

**Estate** Fee Simple

Area 55.5777 hectares more or less **Legal Description** Lot 2 Deposited Plan 308692

**Registered Owners** Murray John Spiers

**Interests** 





**Search Copy** 



Identifier 65662

Land Registration District Wellington

Date Issued 14 March 2003

Prior References WN12B/1382

**Estate** Fee Simple

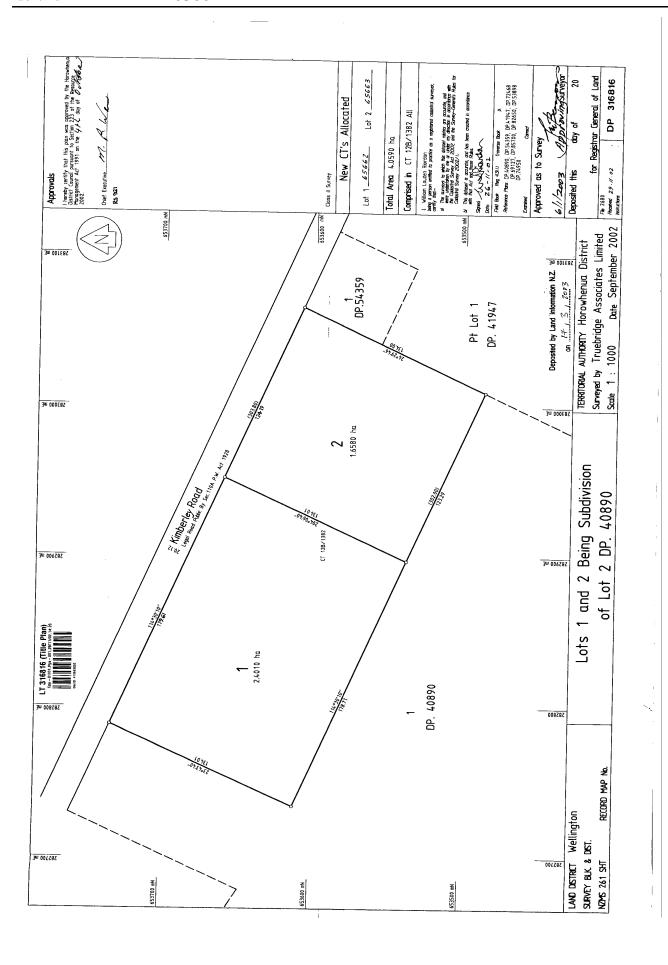
Area 2.4010 hectares more or less

Legal Description Lot 1 Deposited Plan 316816

Purpose For use in connection with a road

**Registered Owners** Her Majesty The Queen

Interests









Identifier 81692

Land Registration District Wellington

Date Issued 22 September 2003

**Prior References** WN56C/969

**Estate** Fee Simple

Area 1.5004 hectares more or less

Legal Description Lot 2 Deposited Plan 320610

Purpose Use in connection with a road

Registered Owners
Her Majesty The Queen

### **Interests**

516880 Subject to reservations as to coal, gold and silver

Appurtenant hereto is a right of way specified in Easement Certificate 582605.2 - 20.9.1983 at 1.37 pm

5737708.2 Consent Notice pursuant to Section 221 Resource Management Act 1991 - 22.9.2003 at 9:00 am

5737708.3 Consent Notice pursuant to Section 221 Resource Management Act 1991 - 22.9.2003 at 9:00 am

5737708.5 Consent Notice pursuant to Section 221 Resource Management Act 1991 - 22.9.2003 at 9:00 am

5737708.7 Consent Notice pursuant to Section 221 Resource Management Act 1991 - 22.9.2003 at 9:00 am

5737708.8 Consent Notice pursuant to Section 221 Resource Management Act 1991 - 22.9.2003 at 9:00 am

Land Covenant in Easement Instrument 5737708.15 - 22.9.2003 at 9:00 am

Subject to a right to supply water over part marked J on DP 320610 created by Easement Instrument 5749432.1 - 2.10.2003 at 9:00 am

Appurtenant hereto is a right to supply water created by Easement Instrument 5749432.1 - 2.10.2003 at 9:00 am

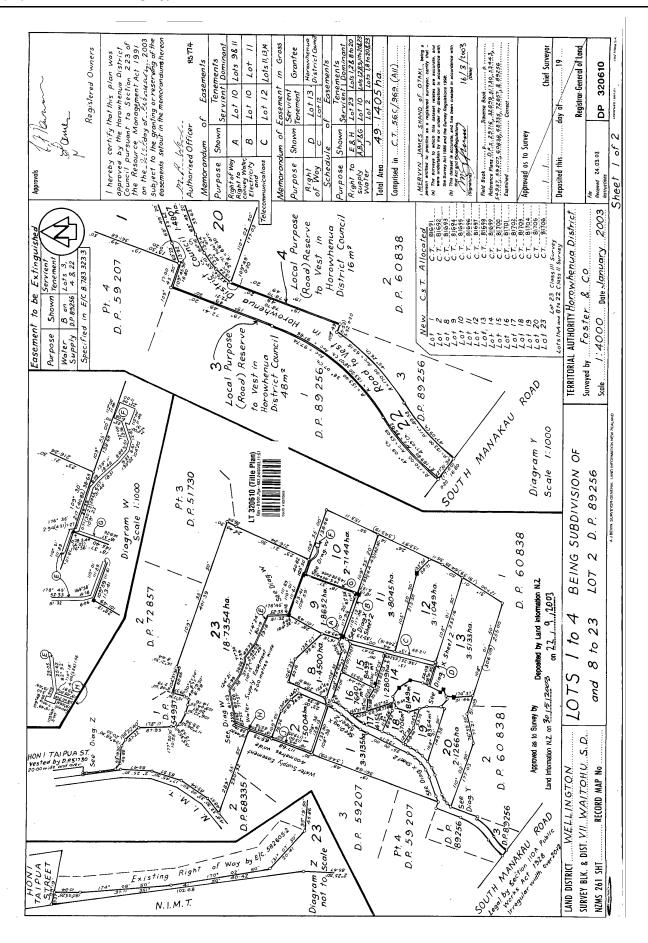
Subject to a right (in gross) to take, convey & supply water over part marked J on DP 320610 in favour of Glenmorgen Limited created by Easement Instrument 5749432.2 - 2.10.2003 at 9:00 am

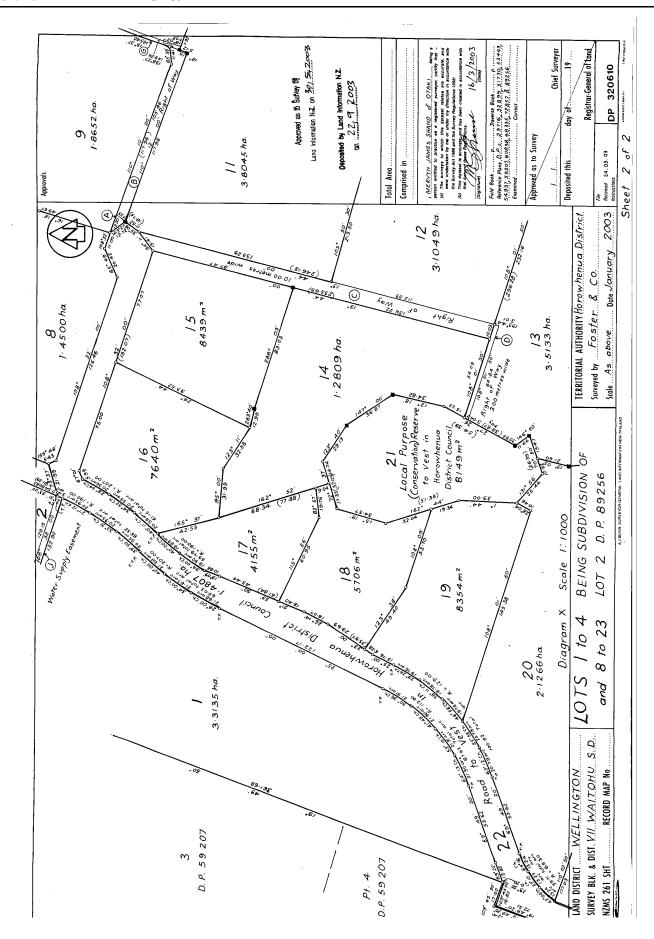
Land Covenant in Easement Instrument 5749432.2 - 2.10.2003 at 9:00 am

5783081.1 Variation of the conditions of the easement specified in Easement Instrument 5737708.15 - 31.10.2003 at 9:00 am

Fencing Covenant in Transfer 6208915.1 - 9.11.2004 at 9:00 am

12093917.1 Compensation Certificate pursuant to Section 19 Public Works Act 1981 by Her Majesty the Queen - 19.4.2021 at 4:04 pm







### **Search Copy**



Identifier 83009

Land Registration District Wellington

Date Issued 30 June 2003

**Prior References** 

WN41C/254 WN55A/975

**Estate** Fee Simple

Area 11.0065 hectares more or less
Legal Description Lot 1 Deposited Plan 320898

**Purpose** for use in connection with a road purpose

**Registered Owners**Her Majesty the Queen

### **Interests**

516880 Subject to reservations as to coal, gold and silver

053860.1 Gazette Notice declaring portion of State Highway No.1 to be a limited access road

281823.1 Gazette Notice revoking Gazette Notice 053860.1 as to part

Appurtenant hereto is a right of way specified in Easement Certificate 425966.3

The easement specified in Easement Certificate 425966.3 is subject to Section 309 (1) (a) Local Government Act 1974

532630.1 Gazette Notice declaring portion of State Highway No. 1 to be a limited access road

Appurtenant hereto is a right of way created by Transfer B243347.2

Some of the easements created by Transfer B243347.2 are subject to Section 309 (1) (a) Local Government Act 1974

Subject to a right of way over parts marked B and C on DP 320898 created by Transfer B243347.2 - 13.7.1992

Appurtenant hereto are rights of way and electricity and telecommunication rights created by Transfer B243347.2 - 13.7.1992 (Affects part formerly CT WN41C/254)

B646643.2 Notice pursuant to Section 91 Transit New Zealand Act 1989 - 22.1.1998 at 1.34 pm (Affects part formerly CT WN41C/254)

B646877.3 Crossing Place Notice pursuant to Section 91 Transit New Zealand Act 1989 - 23.1.1998 at 12.46 pm (Affects part formerly CT WN55A/975)

B770961.5 Consent Notice pursuant to Section 221 Resource Management Act 1991 by The Kapiti Coast District Council - 28.2.2000 at 11.05 am (Affects part formerly CT WN55A/975)

Appurtenant hereto are rights to supply and convey water created by Transfer B770961.13 - 28.2.2000 at 11.05 am (Affects part formerly CT WN41C/254)

Appurtenant hereto are electricity rights specified in Easement Certificate B770961.14 - 28.2.2000 at 11.05 am (Affects part formerly CT WN55A/975)

Appurtenant hereto is a electricity right specified in Easement Certificate B770961.15 - 28.2.2000 at 11.05 am (Affects part formerly CT WN55A/975)

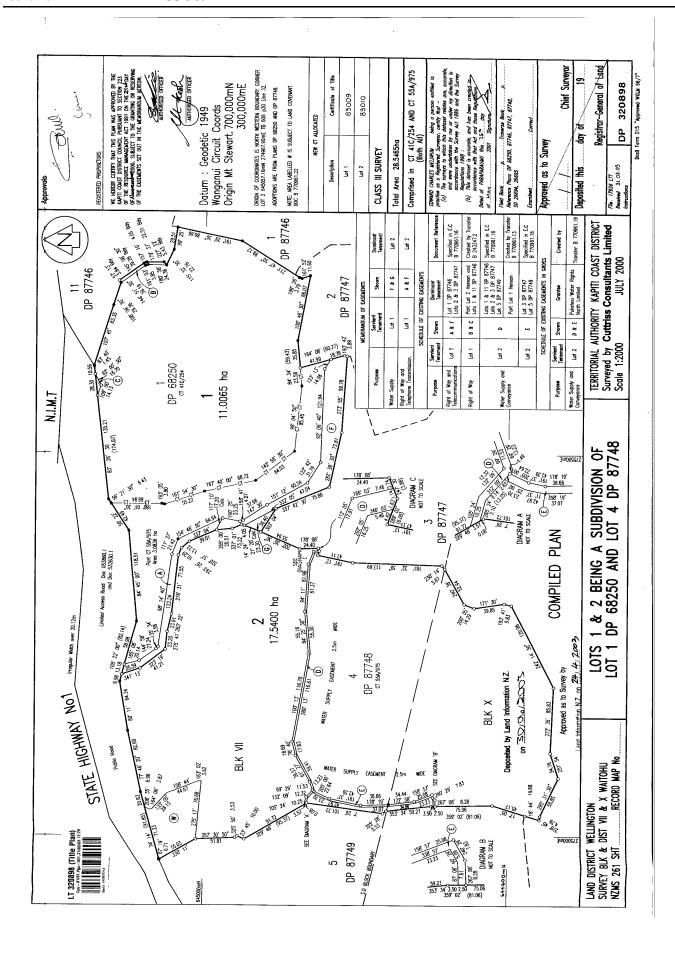
Subject to a right of way and rights to telecommunications over part marked A and F on DP 320898 specified in Easement Certificate B770961.16 - 28.2.2000 at 11.05 am

Some of the easements specified in Easement Certificate B770961.16 are subject to Section 243 (a) Resource Management Act 1991 (See DP 87748)

Appurtenant hereto are rights to water supply and conveyance specified in Easement Certificate B770961.17 - 28.2.2000 at 11.05 am (Affects part formerly CT WN55A/975)

Subject to a right to convey water over part marked F and G and a right of way and rights of telecommunications and computer media over part marked A and F all on DP 320898 created by Easement Instrument 5640355.5 - 30.6.2003 at 9:00 am

Some of the easements created by Easement Instrument 5640355.5 are subject to Section 243 (a) Resource Management Act 1991





### **Search Copy**



Identifier 83010

Land Registration District Wellington

Date Issued 30 June 2003

**Prior References** WN55A/975

**Estate** Fee Simple

Area 17.5400 hectares more or less
Legal Description Lot 2 Deposited Plan 320898

**Purpose** for use in connection with a road purpose

**Registered Owners**Her Majesty the Queen

### **Interests**

516880 Subject to reservations as to coal, gold and silver

053860.1 Gazette Notice declaring portion of State Highway No.1 to be a limited access road

281823.1 Gazette Notice revoking Gazette Notice 053860.1 as to part

Appurtenant hereto is a right of way specified in Easement Certificate 425966.3 (affects part formerly in CT WN46C/883)

The easement specified in Easement Certificate 425966.3 is subject to Section 309 (1) (a) Local Government Act 1974

532630.1 Gazette Notice declaring portion of State Highway No. 1 to be a limited access road

Appurtenant hereto is a right of way created by Transfer B243347.2 (affects part formerly in CT WN46C/883)

The easement created by Transfer B243347.2 is subject to Section 309 (1) (a) Local Government Act 1974

B646877.3 Crossing Place Notice pursuant to Section 91 Transit New Zealand Act 1989 - 23.1.1998 at 12.46 pm

B770961.5 Consent Notice pursuant to Section 221 Resource Management Act 1991 by The Kapiti Coast District Council - 28.2.2000 at 11.05 am

Subject to rights to supply and convey water over part marked D on DP 320898 created by Transfer B770961.13 - 28.2.2000 at 11.05 am

Appurtenant hereto are electricity rights specified in Easement Certificate B770961.14 - 28.2.2000 at 11.05 am

Appurtenant hereto is a electricity right specified in Easement Certificate B770961.15 - 28.2.2000 at 11.05 am

Subject to rights to water supply and conveyance over parts marked D and E on DP 320898 specified in Easement Certificate B770961.16 - 28.2.2000 at 11.05 am

Appurtenant hereto are rights to water supply and conveyance specified in Easement Certificate B770961.17 - 28.2.2000 at 11.05 am

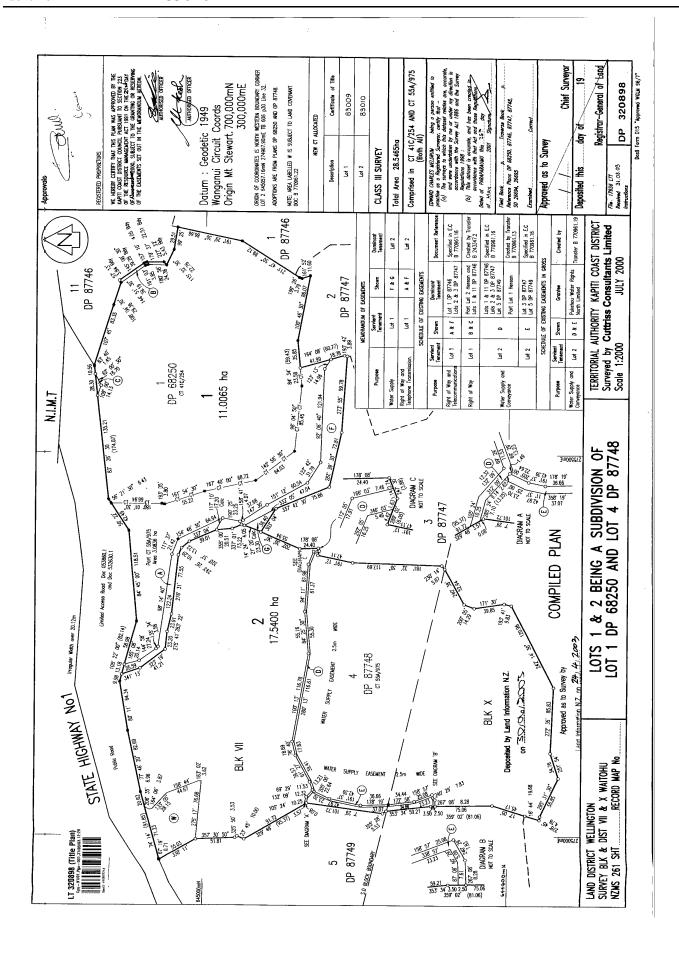
Subject to rights to supply and convey water (in gross) over parts marked D and E on DP 320898 in favour of Pukehou Water Rights North Limited created by Transfer and Grant of Easement B770961.19 - 28.2.2000 at 11.05 am

B770961.22 Encumbrance to Kapiti Coast District Council - 28.2.2000 at 11:05 am (affects part marked W on DP 320898)

5640355.3 Consent Notice pursuant to Section 221 Resource Management Act 1991 - 30.6.2003 at 9:00 am

Appurtenant hereto is a right to convey water, right of way and rights to convey telecommunications and computer media created by Easement Instrument 5640355.5 - 30.6.2003 at 9:00 am

Some of the easements created by Easement Instrument 5640355.5 are subject to Section 243 (a) Resource Management Act 1991





### **Search Copy**



Identifier 202580

Land Registration District Wellington

Date Issued 17 October 2005

**Prior References** 

81706

**Estate** Fee Simple

Area 4.9018 hectares more or less
Legal Description Lot 1 Deposited Plan 349423

**Registered Owners** 

Paul William McEvedy as to a 1/2 share Terongopai Regina Reihana as to a 1/2 share

#### **Interests**

516880 Subject to reservations as to coal, gold and silver

Appurtenant hereto is a right of way specified in Easement Certificate 582605.2 - 20.9.1983 at 1.37 pm

Subject to a right to supply water over part marked F on DP 349423 created by Easement Instrument 5749432.1 - 2.10.2003 at 9:00 am

Appurtenant hereto is a right to supply water created by Easement Instrument 5749432.1 - 2.10.2003 at 9:00 am

6612725.6 Consent Notice pursuant to Section 221 Resource Management Act 1991 - 17.10.2005 at 9:00 am

6612725.9 Consent Notice pursuant to Section 221 Resource Management Act 1991 - 17.10.2005 at 9:00 am

6612725.10 Consent Notice pursuant to Section 221 Resource Management Act 1991 - 17.10.2005 at 9:00 am

6612725.11 Consent Notice pursuant to Section 221 Resource Management Act 1991 - 17.10.2005 at 9:00 am

6612725.12 Consent Notice pursuant to Section 221 Resource Management Act 1991 - 17.10.2005 at 9:00 am

6612725.14 Consent Notice pursuant to Section 221 Resource Management Act 1991 - 17.10.2005 at 9:00 am

Subject to a right (in gross) to convey electricity over part marked A on DP 349423 in favour of Electra Limited created by Easement Instrument 6612725.18 - 17.10.2005 at 9:00 am

The easements created by Easement Instrument 6612725.18 are subject to Section 243 (a) Resource Management Act 1991 Subject to a right to supply water over part marked F on DP 349423 created by Easement Instrument 6612725.20 -

17.10.2005 at 9:00 am

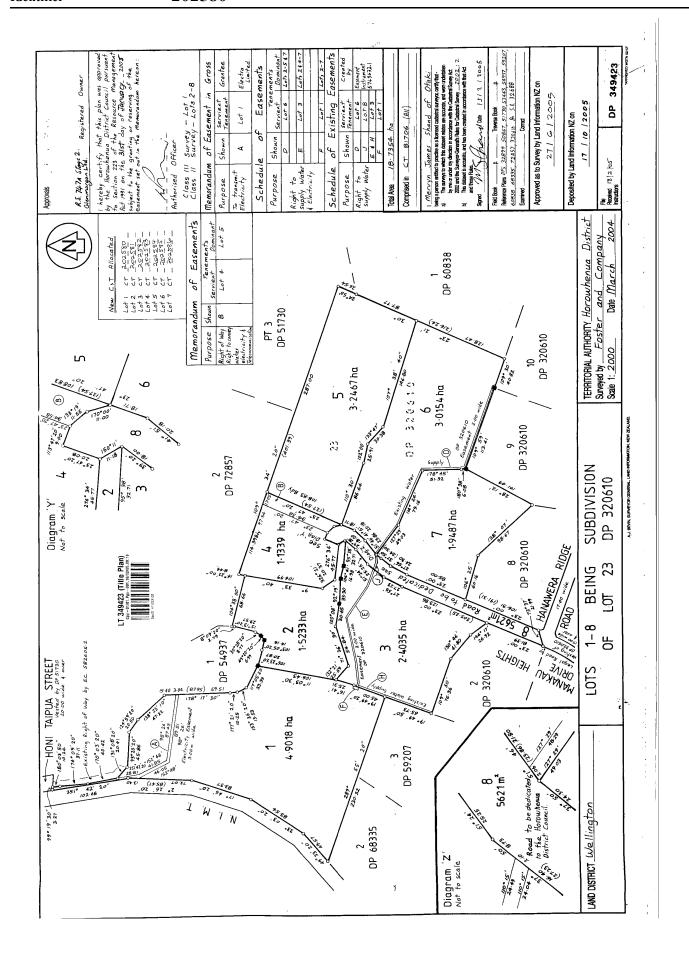
Appurtenant hereto is a right to supply water and electricity created by Easement Instrument 6612725.20 - 17.10.2005 at 9:00 am

Land Covenant in Easement Instrument 6612725.21 - 17.10.2005 at 9:00 am

Subject to a right to take, convey and supply water (in gross) over part marked F on DP 349423 in favour of Glenmorgen Limited created by Easement Instrument 6612725.22 - 17.10.2005 at 9:00 am

Land Covenant in Easement Instrument 6612725.22 - 17.10.2005 at 9:00 am

Fencing Covenant in Transfer 7119392.1 - 24.11.2006 at 11:37 am









Identifier 202581

Land Registration District Wellington

Date Issued 17 October 2005

**Prior References** 

81706

**Estate** Fee Simple

Area 1.5233 hectares more or less
Legal Description Lot 2 Deposited Plan 349423

**Registered Owners** 

Glenn Robert Ryan and Rochelle Ann Smith

#### **Interests**

516880 Subject to reservations as to coal, gold and silver

Appurtenant hereto is a right of way specified in Easement Certificate 582605.2 - 20.9.1983 at 1.37 pm

Appurtenant hereto is a right to supply water created by Easement Instrument 5749432.1 - 2.10.2003 at 9:00 am

6612725.6 Consent Notice pursuant to Section 221 Resource Management Act 1991 - 17.10.2005 at 9:00 am

6612725.7 Consent Notice pursuant to Section 221 Resource Management Act 1991 - 17.10.2005 at 9:00 am

6612725.9 Consent Notice pursuant to Section 221 Resource Management Act 1991 - 17.10.2005 at 9:00 am

6612725.10 Consent Notice pursuant to Section 221 Resource Management Act 1991 - 17.10.2005 at 9:00 am

6612725.11 Consent Notice pursuant to Section 221 Resource Management Act 1991 - 17.10.2005 at 9:00 am

6612725.13 Consent Notice pursuant to Section 221 Resource Management Act 1991 - 17.10.2005 at 9:00 am

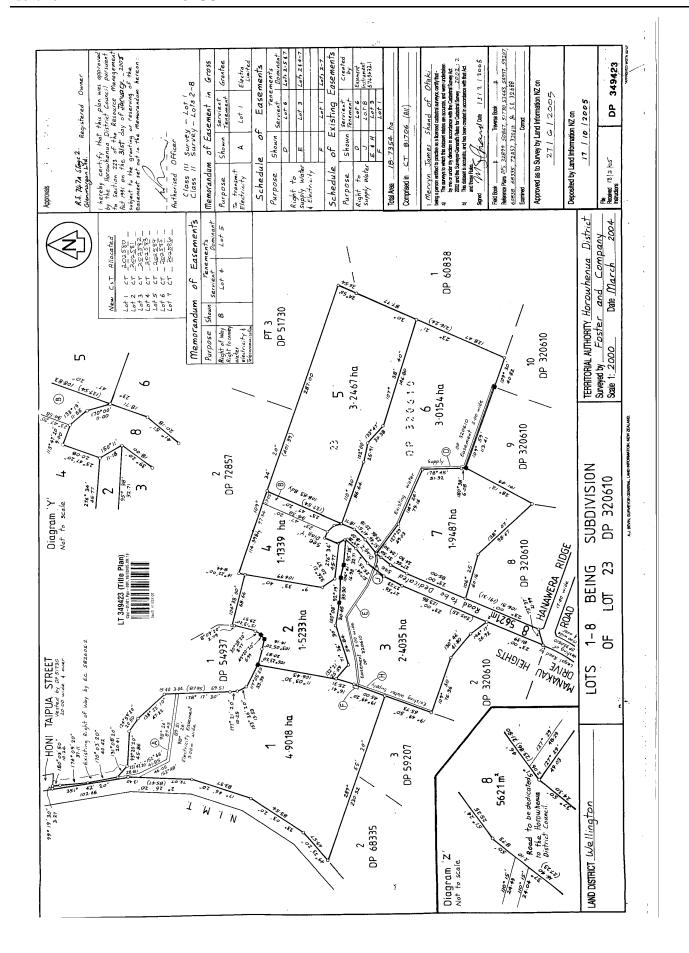
Appurtenant hereto is a right to supply water created by Easement Instrument 6612725.20 - 17.10.2005 at 9:00 am

Land Covenant in Easement Instrument 6612725.21 - 17.10.2005 at 9:00 am

Land Covenant in Easement Instrument 6612725.22 - 17.10.2005 at 9:00 am

Fencing Covenant in Transfer 6674320.1 - 2.12.2005 at 9:00 am

12543014.1 Compensation Certificate pursuant to Section 19 Public Works Act 1981 by Her Majesty the Queen - 23.8.2022 at 3:09 pm









Identifier 202582

Land Registration District Wellington

Date Issued 17 October 2005

**Prior References** 

81706

**Estate** Fee Simple

Area 2.4035 hectares more or less
Legal Description Lot 3 Deposited Plan 349423

Registered Owners
Paul William McEvedy

#### **Interests**

516880 Subject to reservations as to coal, gold and silver

Appurtenant hereto is a right of way specified in Easement Certificate 582605.2 - 20.9.1983 at 1.37 pm Subject to a right to supply water over part marked E and H on DP 349423 created by Easement Instrument 5749432.1 - 2.10.2003 at 9:00 am

Appurtenant hereto is a right to supply water created by Easement Instrument 5749432.1 - 2.10.2003 at 9:00 am

6612725.6 Consent Notice pursuant to Section 221 Resource Management Act 1991 - 17.10.2005 at 9:00 am

6612725.7 Consent Notice pursuant to Section 221 Resource Management Act 1991 - 17.10.2005 at 9:00 am

6612725.9 Consent Notice pursuant to Section 221 Resource Management Act 1991 - 17.10.2005 at 9:00 am

6612725.10 Consent Notice pursuant to Section 221 Resource Management Act 1991 - 17.10.2005 at 9:00 am

6612725.14 Consent Notice pursuant to Section 221 Resource Management Act 1991 - 17.10.2005 at 9:00 am

Subject to a right to supply water and electricity over part marked E on DP 349423 created by Easement Instrument 6612725.20 - 17.10.2005 at 9:00 am


Appurtenant hereto is a right to supply water created by Easement Instrument 6612725.20 - 17.10.2005 at 9:00 am Land Covenant in Easement Instrument 6612725.21 - 17.10.2005 at 9:00 am

Subject to a right to take, convey and supply water (in gross) over part marked E and H on DP 349423 in favour of Glenmorgen Limited created by Easement Instrument 6612725.22 - 17.10.2005 at 9:00 am

Land Covenant in Easement Instrument 6612725.22 - 17.10.2005 at 9:00 am

Fencing Covenant in Transfer 6669663.1 - 30.11.2005 at 9:00 am

9616533.1 Mortgage to Bank of New Zealand - 15.1.2014 at 3:17 pm









Identifier 202583 Part-Cancelled

Land Registration District Wellington

Date Issued 17 October 2005

**Prior References** 

81706

**Estate** Fee Simple

Area 1.1339 hectares more or less

Legal Description Lot 4 Deposited Plan 349423

Purpose For use in connection with a road

**Registered Owners**Her Majesty the Queen

#### **Interests**

516880 Subject to reservations as to coal, gold and silver

Appurtenant hereto is a right of way specified in Easement Certificate 582605.2 - 20.9.1983 at 1.37 pm

Appurtenant hereto is a right to supply water created by Easement Instrument 5749432.1 - 2.10.2003 at 9:00 am

6612725.6 Consent Notice pursuant to Section 221 Resource Management Act 1991 - 17.10.2005 at 9:00 am

6612725.7 Consent Notice pursuant to Section 221 Resource Management Act 1991 - 17.10.2005 at 9:00 am

6612725.9 Consent Notice pursuant to Section 221 Resource Management Act 1991 - 17.10.2005 at 9:00 am

6612725.10 Consent Notice pursuant to Section 221 Resource Management Act 1991 - 17.10.2005 at 9:00 am

Subject to a right of way and right to convey water, electricity and telecommunications over part marked B on DP 349423 created by Easement Instrument 6612725.19 - 17.10.2005 at 9:00 am

The easements created by Easement Instrument 6612725.19 are subject to Section 243 (a) Resource Management Act 1991

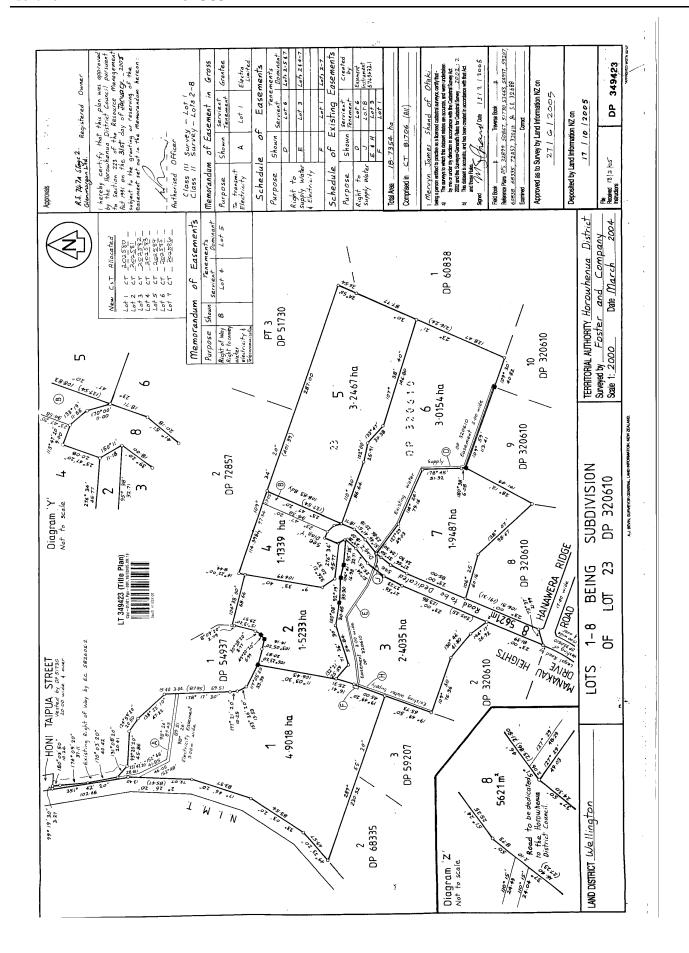
Appurtenant hereto is a right to supply water created by Easement Instrument 6612725.20 - 17.10.2005 at 9:00 am

Land Covenant in Easement Instrument 6612725.21 - 17.10.2005 at 9:00 am

Land Covenant in Easement Instrument 6612725.22 - 17.10.2005 at 9:00 am

Fencing Covenant in Transfer 6727341.1 - 24.1.2006 at 9:00 am

8382014.1 Gazette Notice (2009 pg 4529) declaring part herein Section 4 SO 416937 (2036m2) to be road and shall vest in the Horowhenua District Council - 22.12.2009 at 9:00 am









Identifier 256150

Land Registration District Wellington

Date Issued 07 February 2006

**Prior References** 

60503

**Estate** Fee Simple

Area 25.0412 hectares more or less Legal Description Lot 2 Deposited Plan 362812

**Registered Owners** 

Gary Dynel Holland and Leisa Kerine Holland

#### **Interests**

516880 Reservations as to coal, gold and silver

B797916.2 Consent Notice pursuant to Section 221(1) Resource Management Act 1991 by The Horowhenua District Council - 18.8.2000 at 10.41 am(affects part formerly in CT WN57A/909)

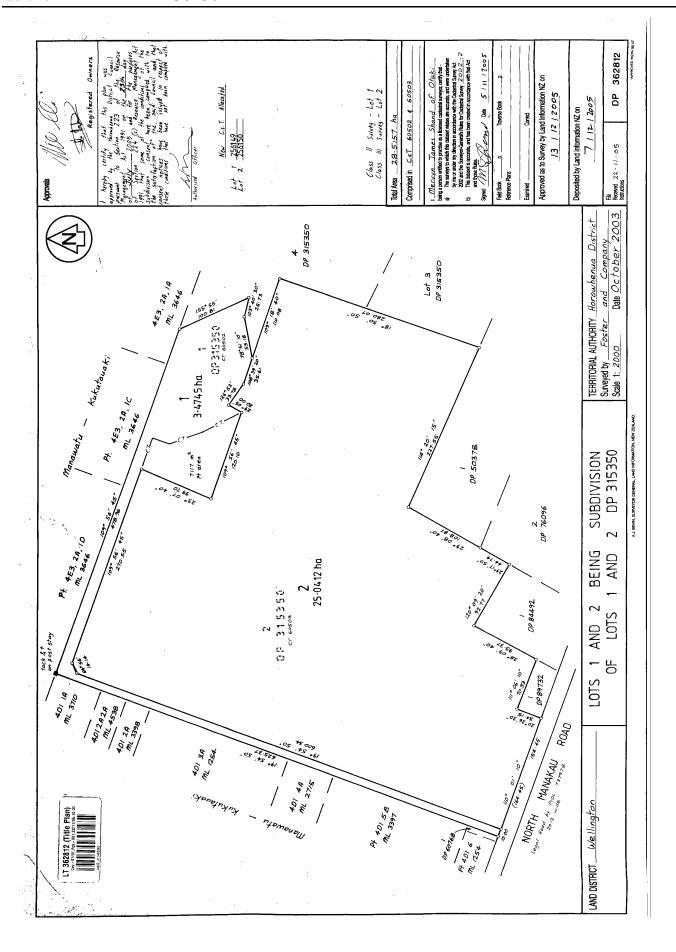
5535676.2 Consent Notice pursuant to Section 221 Resource Management Act 1991 - 28.3.2003 at 9:00 am

6743437.4 Consent Notice pursuant to Section 221 Resource Management Act 1991 - 7.2.2006 at 9:00 am

6743437.6 Consent Notice pursuant to Section 221 Resource Management Act 1991 - 7.2.2006 at 9:00 am

9402862.2 Mortgage to Gary William Holland and Jeune Raewyn Holland - 31.5.2013 at 2:28 pm

12345937.1 Compensation Certificate pursuant to Section 19 Public Works Act 1981 by Her Majesty the Queen - 24.12.2021 at 7:00 am









Identifier 278001

Land Registration District Wellington

Date Issued 20 March 2008

**Prior References** 

WN280/80

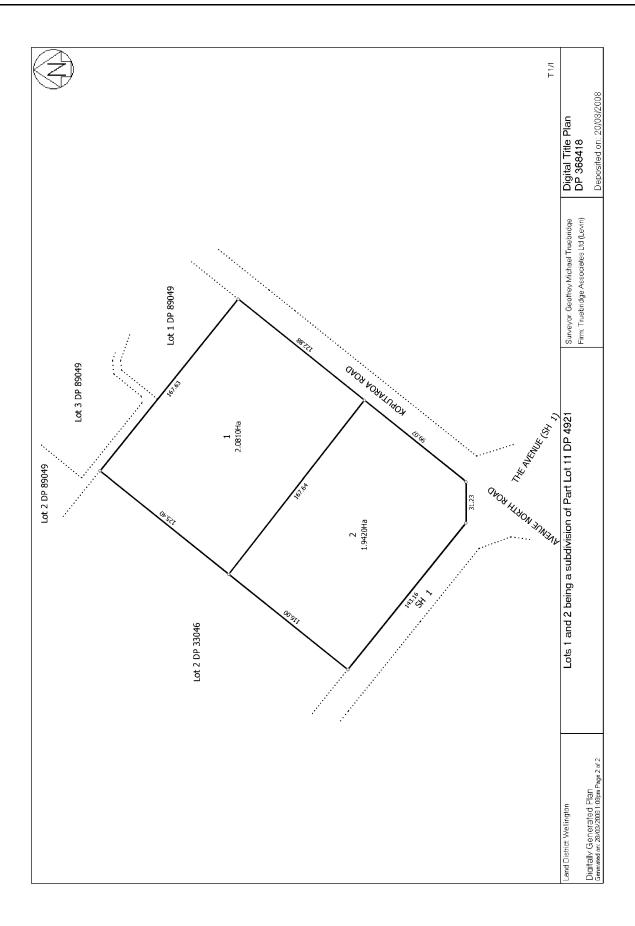
**Estate** Fee Simple

Area 1.9420 hectares more or less
Legal Description Lot 2 Deposited Plan 368418

**Registered Owners** Cher McCartney

#### **Interests**

A043839 Gazette Notice declaring portion of State Highway No. 1 to be a limited access road - 24.6.1974 at 9.05 am 11329335.4 Mortgage to (now) Kiwibank Limited - 17.1.2019 at 5:05 pm 11733658.1 Variation of Mortgage 11329335.4 - 14.4.2020 at 5:29 pm









Identifier 280732

Land Registration District Wellington

Date Issued 15 December 2006

**Prior References** WN30B/937

**Estate** Fee Simple

Area 1.0987 hectares more or less

Legal Description Lot 3 Deposited Plan 369031

Purpose For use in connection with a road

**Registered Owners**Her Majesty the Queen

### **Interests**

516880 Subject to the reservations as to Coal, Gold and Silver - 15.1.1962 at 2.25 pm

Appurtenant hereto are rights of way specified in Easement Certificate 853957.3 - 29.5.1987 at 9:44 am

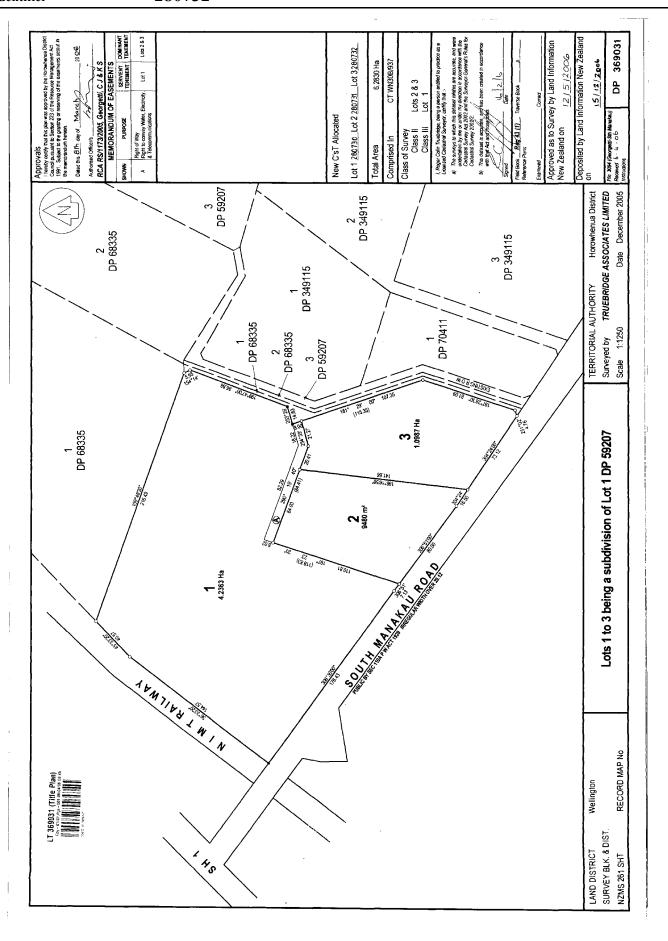
7167010.2 Consent Notice pursuant to Section 221 Resource Management Act 1991 - 15.12.2006 at 9:00 am

7167010.3 Consent Notice pursuant to Section 221 Resource Management Act 1991 - 15.12.2006 at 9:00 am

7167010.4 Consent Notice pursuant to Section 221 Resource Management Act 1991 - 15.12.2006 at 9:00 am

Appurtenant hereto is a right of way and a right to convey water, electricity and telecommunications created by Easement Instrument 7167010.6 - 15.12.2006 at 9:00 am

The easements created by Easement Instrument 7167010.6 are subject to Section 243 (a) Resource Management Act 1991 11657546.1 Compensation Certificate pursuant to Section 19 Public Works Act 1981 by Her Majesty The Queen - 14.1.2020 at 3:28 pm





**Search Copy** 



Identifier 288364

Land Registration District Wellington
Date Issued 31 July 2006

**Prior References** WN27C/644

**Estate** Fee Simple

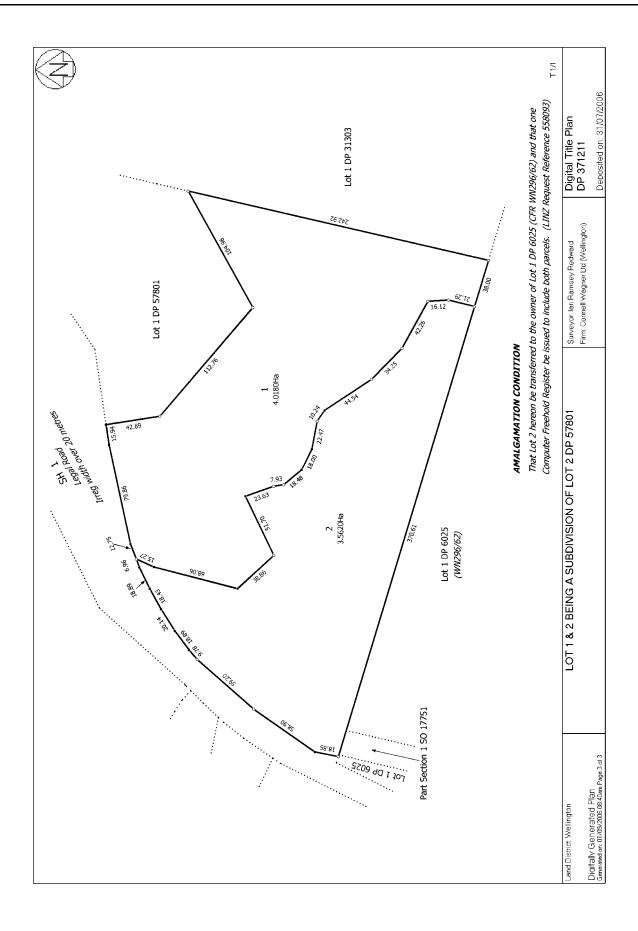
Area 4.0180 hectares more or less
Legal Description Lot 1 Deposited Plan 371211

**Registered Owners** 

Claire Makareta Moffatt and Stephen John Moffatt as Executors

#### **Interests**

516880 Reservation as to coal, gold and silver (Affects part formerly Section 73 Block IX Waitohu Survey District) 053860.1 Gazette Notice declaring portion of State Highway No 1 to be a limited access road - 10.9.1974 at 9.30 am B646595.1 Notice pursuant to Section 91 Transit New Zealand Act 1989 - 22.1.1998 at 10.56 am









Identifier 288365

Land Registration District Wellington

Date Issued 31 July 2006

**Prior References** 

WN27C/644 WN296/62

**Estate** Fee Simple

**Area** 60.2147 hectares more or less

**Legal Description** Lot 2 Deposited Plan 371211 and Lot 1

Deposited Plan 6025

**Registered Owners**Ratanui Farm Limited

#### Interests

516880 Reservation as to coal, gold and silver (Affects part formerly Section 73 Block IX Waitohu Survey District)

053860.1 Gazette Notice declaring portion of State Highway No 1 to be a limited access road - 10.9.1974 at 9.30 am

B208248.1 Mortgage to Bank of New Zealand - 6.12.1991 at 9.35 am (Affects part formerly in CT WN296/62)

B646595.1 Notice pursuant to Section 91 Transit New Zealand Act 1989 - 22.1.1998 at 10.56 am (Affects part formerly in CT WN27C/644)

B646594.1 Notice pursuant to Section 91 Transit New Zealand Act 1989 affecting State Highway 1 adjoining the within land - 22.1.1998 at 10.56 am (Affects part formerly in CT WN296/62)

B646595.4 Notice pursuant to Section 91 Transit New Zealand Act 1989 affecting State Highway 1 adjoining the within land - 22.1.1998 at 10.56 am (Affects part formerly in CT WN296/62)

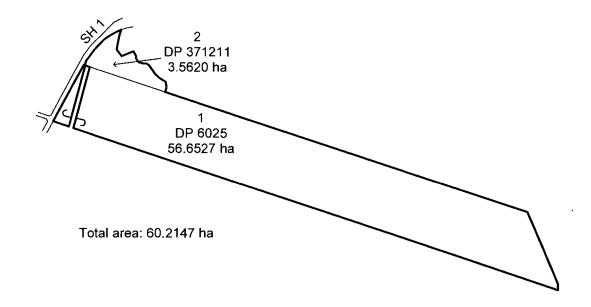
Subject to Section 241(2) and Sections 242(1) and (2) Resource Management Act 1991(affects DP 371211)

9968108.1 Notice pursuant to Section 18 Public Works Act 1981.- 11.2.2015 at 7:00 am (affects Lot 1 DP 6025)

10260775.1 Compensation Certificate pursuant to Section 19 Public Works Act 1981 by Her Majesty the Queen - 20.11.2015 at 2:36 pm

11739442.1 Compensation Certificate pursuant to Section 19 Public Works Act 1981 by Her Majesty the Queen - 24.4.2020 at 12:55 pm











Identifier 292208 Part-Cancelled

Land Registration District Wellington

Date Issued 24 July 2006

**Prior References** 

WN32D/382 WN32D/383

**Estate** Fee Simple

Area 9.4128 hectares more or less
Legal Description Lot 1 Deposited Plan 372252

**Registered Owners** 

Robert James Bloomfield, Carol Dorothy Bloomfield and Errol Alexander Macdonald

#### **Interests**

Subject to water rights over part marked A on DP 372252 created by Transfer 356038

516880 Reservations as to coal, gold and silver

A043840 Gazette Notice declaring the adjoining State Highway 57 to be a limited access road

Subject to a right of way over part marked C & E on DP 372252 specified in Easement Certificate 935468.3 - 22.7.1988 at 11.32 am

Subject to rights to convey water over parts marked A, G & H on DP 372252 specified in Easement Certificate B606270.1 - 8.7.1997 at 9.12 am

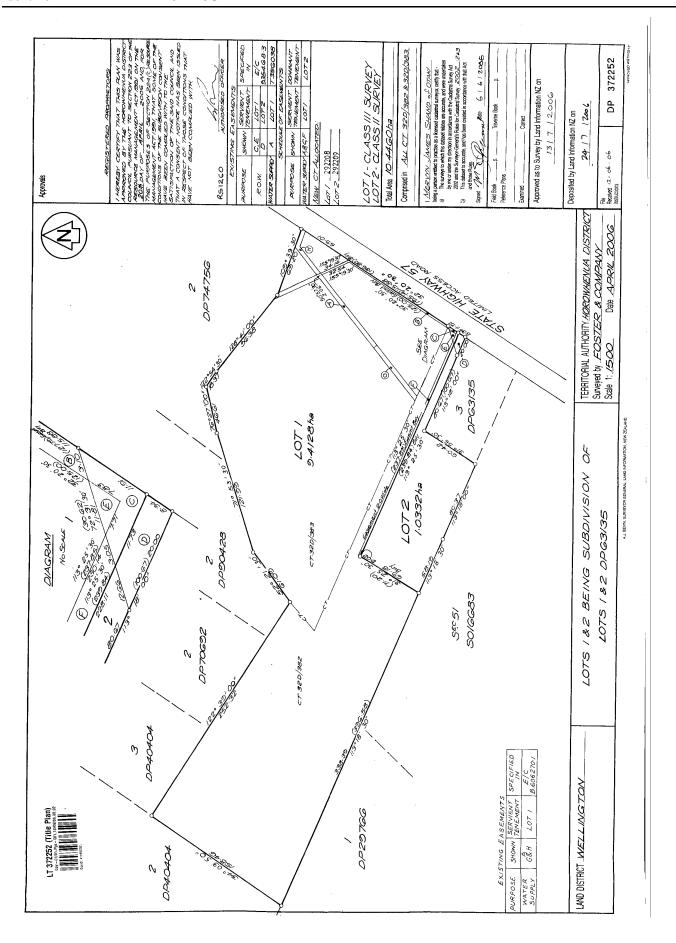
Appurtenant to the part formerly in CFR WN32D/382 is a right to convey water specified in Easement Certificate B606270.1 - 8.7.1997 at 9.12 am

6959858.2 Consent Notice pursuant to Section 221 Resource Management Act 1991 - 24.7.2006 at 9:00 am

Subject to a water supply right over part marked A, B, C & F on DP 372252 created by Easement Instrument 6959858.4 - 24.7.2006 at 9:00 am

8535890.2 Gazette Notice 2010 p 2134 declaring part within land (50m²) now shown as Section 7 SO 405188 to be road which, pursuant to Section 88(2) of the Government Roading Powers Act 1989, becomes road, limited access road and State highway and shall vest in Her Majesty the Queen - 5.7.2010 at 2:58 pm

12562177.1 Compensation Certificate pursuant to Section 19 Public Works Act 1981 by His Majesty the King - 15.9.2022 at 3:09 pm









Identifier 338454

Land Registration District Wellington

Date Issued 01 December 2008

**Prior References** 

WN33B/568 WN979/17

**Estate** Fee Simple

Area 10.9076 hectares more or less
Legal Description Lot 2 Deposited Plan 384664

**Registered Owners** 

New Zealand Greyhound Racing Association Incorporated

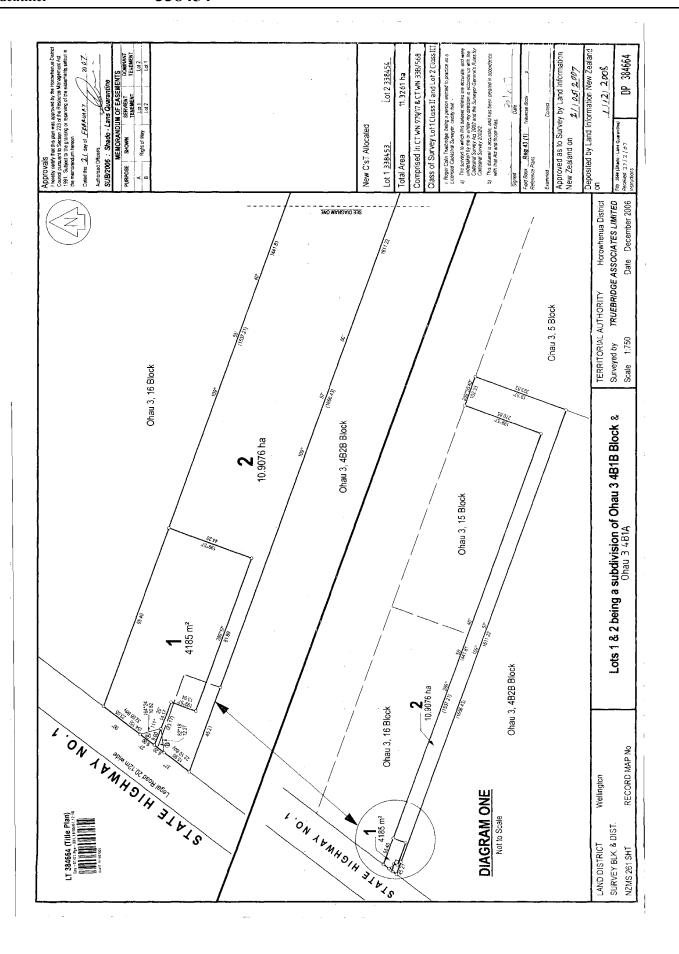
#### **Interests**

806665 Gazette Notice declaring portion of No. 1 State Highway (Awapuni-Bluff) to be a limited access road - 18.11.1969 at 1.31 pm

8012472.3 Consent Notice pursuant to Section 221 Resource Management Act 1991 - 1.12.2008 at 9:00 am Subject to a right of way over part marked B on DP 384664 created by Easement Instrument 8012472.5 - 1.12.2008 at 9:00 am

Appurtenant hereto is a right of way created by Easement Instrument 8012472.5 - 1.12.2008 at 9:00 am

The easements created by Easement Instrument 8012472.5 are subject to Section 243 (a) Resource Management Act 1991





### **Search Copy**



Identifier 377781

Land Registration District Wellington

Date Issued 02 November 2009

**Prior References** 

WN53A/640 WN53A/641

**Estate** Fee Simple

Area 1.0989 hectares more or less

Legal Description Lot 1 Deposited Plan 394488

Purpose for use in connection with a road

**Registered Owners**Her Majesty the Queen

### **Interests**

516880 Reservations as to Coal, Gold and Silver

8326568.1 Consent Notice pursuant to Section 221 Resource Management Act 1991 - 2.11.2009 at 11:56 am

8326568.2 Consent Notice pursuant to Section 221 Resource Management Act 1991 - 2.11.2009 at 11:56 am

8326568.3 Consent Notice pursuant to Section 221 Resource Management Act 1991 - 2.11.2009 at 11:56 am

8326568.4 Consent Notice pursuant to Section 221 Resource Management Act 1991 - 2.11.2009 at 11:56 am

Subject to a right of way and rights to convey electricity, telecommunications and water over part marked A on DP 394488 created by Easement Instrument 8326568.7 - 2.11.2009 at 11:56 am

Appurtenant hereto is a right of way and rights to convey electricity, telecommunications and water created by Easement Instrument 8326568.7 - 2.11.2009 at 11:56 am

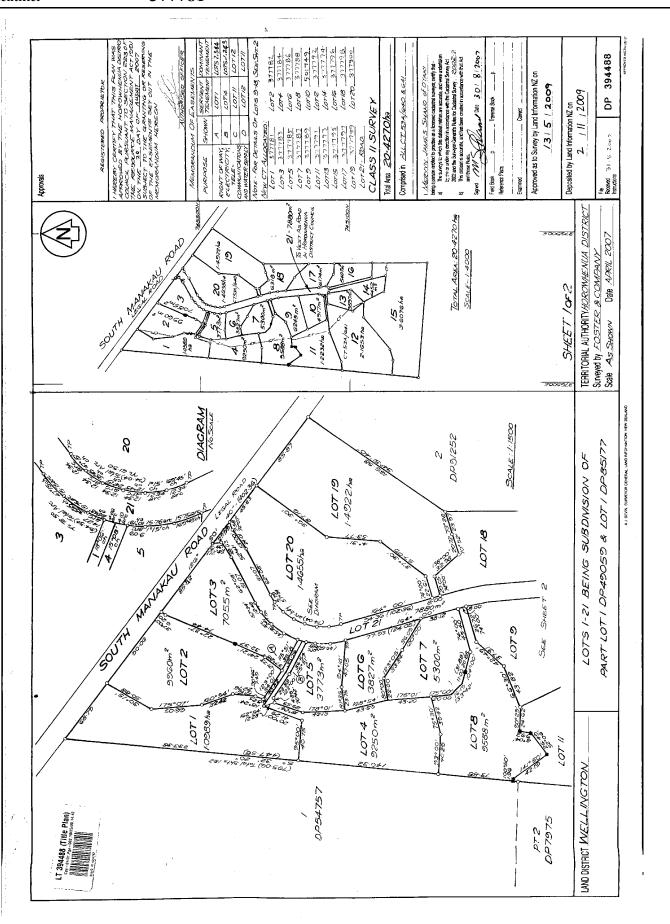
The easements created by Easement Instrument 8326568.7 are subject to Section 243 (a) Resource Management Act 1991

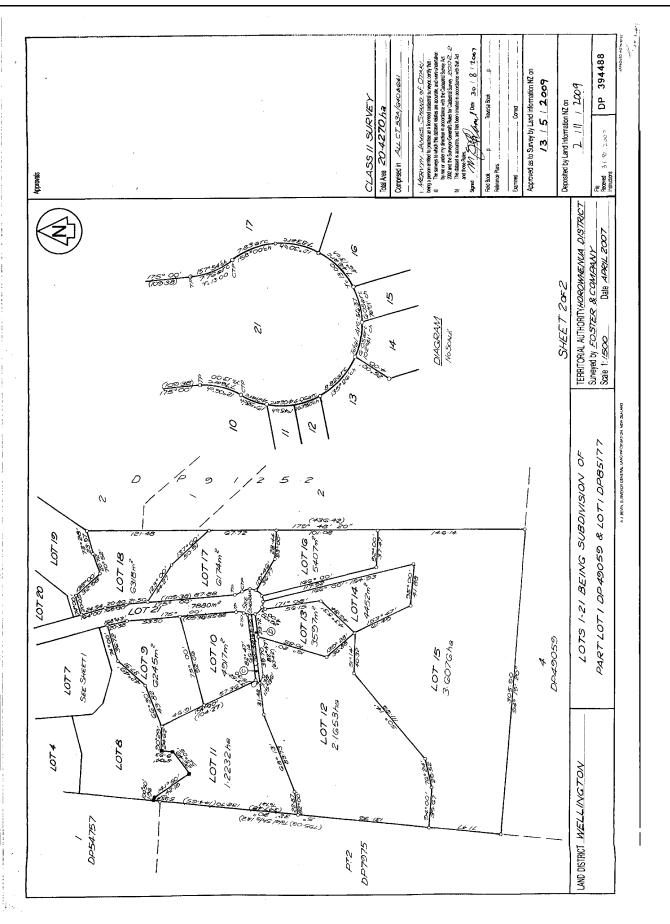
Land Covenant in Easement Instrument 8326568.8 - 2.11.2009 at 11:56 am

8381969.2 Encumbrance to Glenmorgen Limited - 22.12.2009 at 2:55 pm

8643772.1 Variation of the conditions of the Land Covenant created by easement instrument 8326568.8 - 29.11.2010 at 2:33 pm

Fencing Covenant in Transfer 10899729.1 - 13.10.2017 at 3:32 pm











Identifier 377782

Land Registration District Wellington

Date Issued 02 November 2009

**Prior References** 

WN53A/640 WN53A/641

**Estate** Fee Simple

Area 9960 square metres more or less

Legal Description Lot 2 Deposited Plan 394488

Purpose For use in connection with a road

Registered Owners
Her Majesty The Queen

### **Interests**

516880 Reservations as to Coal, Gold and Silver

8326568.1 Consent Notice pursuant to Section 221 Resource Management Act 1991 - 2.11.2009 at 11:56 am

8326568.2 Consent Notice pursuant to Section 221 Resource Management Act 1991 - 2.11.2009 at 11:56 am

8326568.3 Consent Notice pursuant to Section 221 Resource Management Act 1991 - 2.11.2009 at 11:56 am

8326568.4 Consent Notice pursuant to Section 221 Resource Management Act 1991 - 2.11.2009 at 11:56 am

Appurtenant hereto is a right of way and rights to convey electricity, telecommunications and water created by Easement Instrument 8326568.7 - 2.11.2009 at 11:56 am

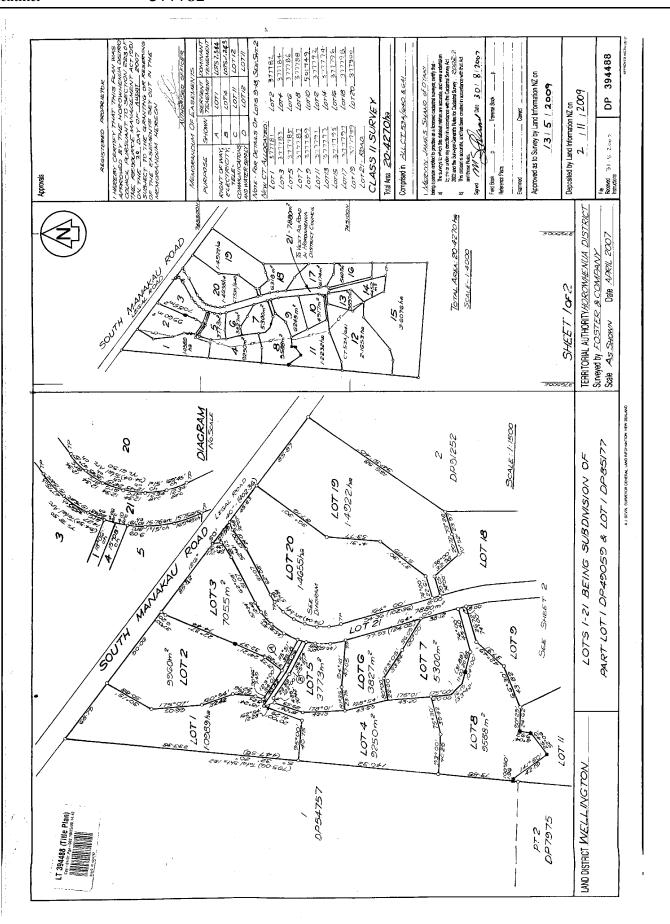
The easements created by Easement Instrument 8326568.7 are subject to Section 243 (a) Resource Management Act 1991

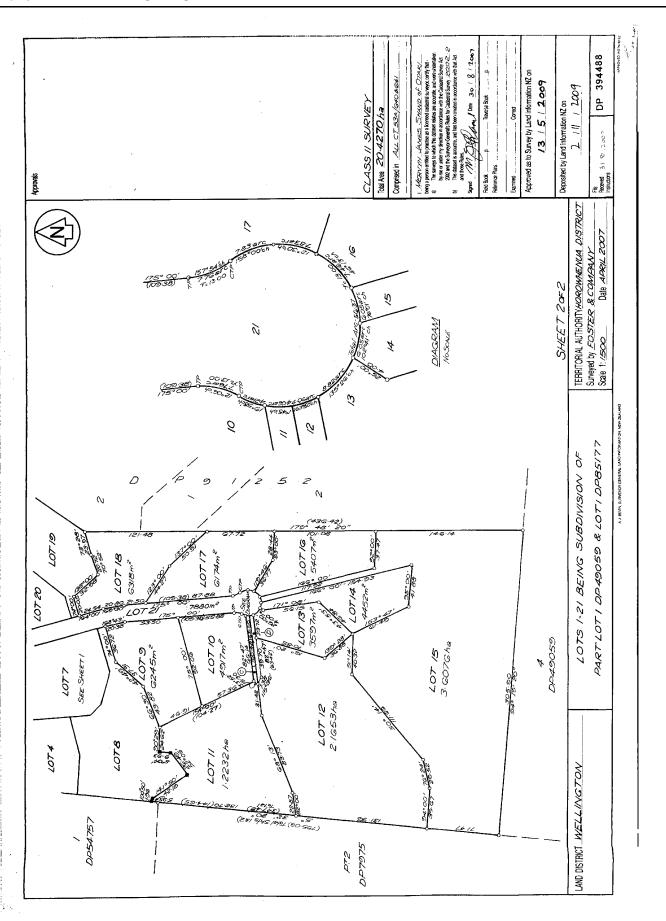
Land Covenant in Easement Instrument 8326568.8 - 2.11.2009 at 11:56 am

8381969.2 Encumbrance to Glenmorgen Limited - 22.12.2009 at 2:55 pm

8643772.1 Variation of the conditions of the Land Covenant created by easement instrument 8326568.8 - 29.11.2010 at 2:33 pm

Fencing Covenant in Transfer 10855580.1 - 18.8.2017 at 3:56 pm











Identifier 377783

Land Registration District Wellington

Date Issued 02 November 2009

**Prior References** WN53A/640

**Estate** Fee Simple

Area 7055 square metres more or less
Legal Description Lot 3 Deposited Plan 394488

Purpose For use in connection with a road

Registered Owners
Her Majesty The Queen

### **Interests**

516880 Reservations as to Coal, Gold and Silver

8326568.1 Consent Notice pursuant to Section 221 Resource Management Act 1991 - 2.11.2009 at 11:56 am

8326568.2 Consent Notice pursuant to Section 221 Resource Management Act 1991 - 2.11.2009 at 11:56 am

8326568.3 Consent Notice pursuant to Section 221 Resource Management Act 1991 - 2.11.2009 at 11:56 am

8326568.4 Consent Notice pursuant to Section 221 Resource Management Act 1991 - 2.11.2009 at 11:56 am

Appurtenant hereto is a right of way and rights to convey electricity, telecommunications and water created by Easement Instrument 8326568.7 - 2.11.2009 at 11:56 am

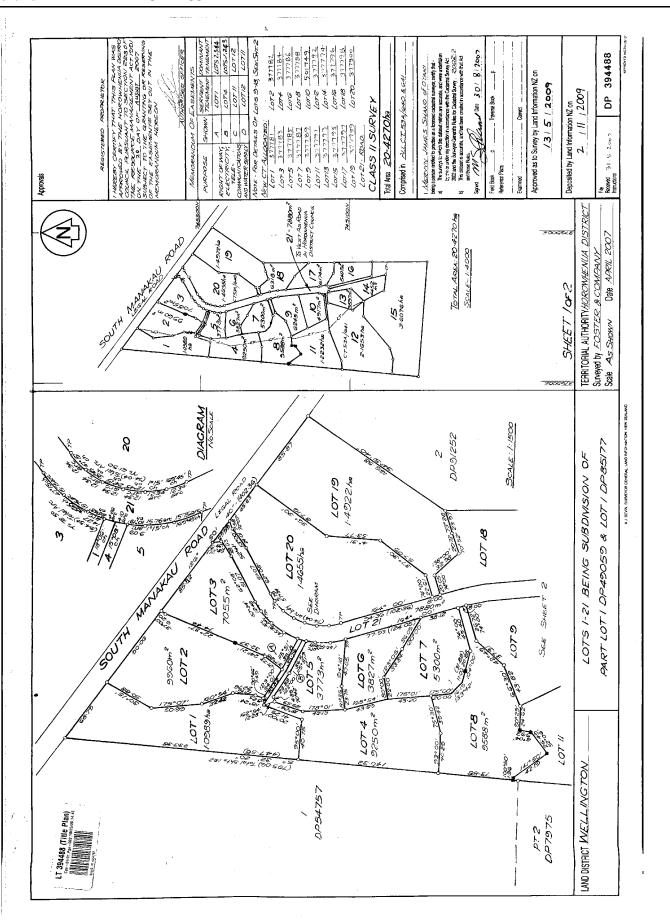
The easements created by Easement Instrument 8326568.7 are subject to Section 243 (a) Resource Management Act 1991

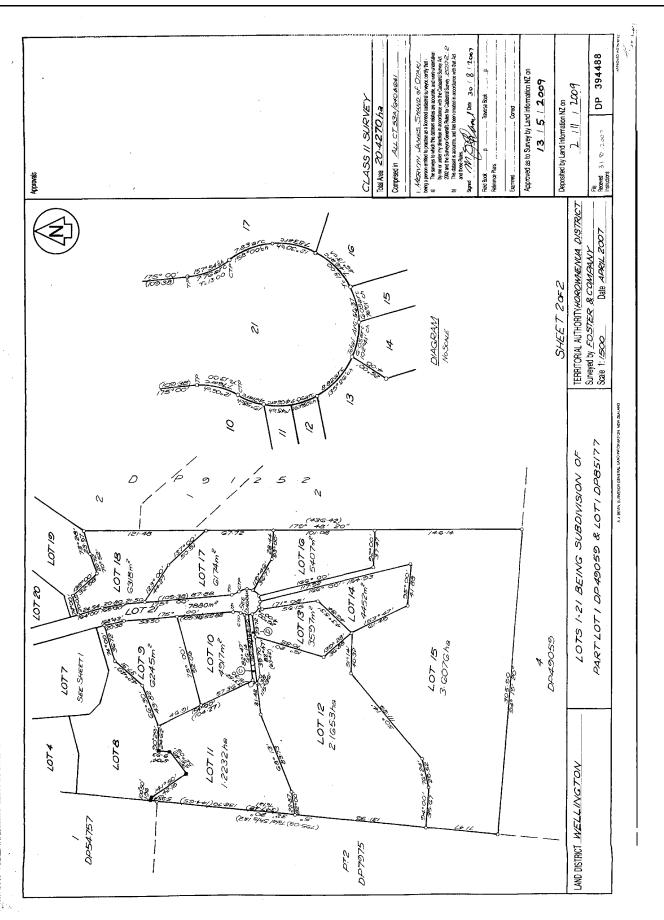
Land Covenant in Easement Instrument 8326568.8 - 2.11.2009 at 11:56 am

8381969.2 Encumbrance to Glenmorgen Limited - 22.12.2009 at 2:55 pm

8643772.1 Variation of the conditions of the Land Covenant created by easement instrument 8326568.8 - 29.11.2010 at 2:33 pm

Fencing Covenant in Transfer 10796150.1 - 19.6.2017 at 12:52 pm











Identifier 377784

Land Registration District Wellington

Date Issued 02 November 2009

**Prior References** 

WN53A/640 WN53A/641

**Estate** Fee Simple

Area 9250 square metres more or less
Legal Description Lot 4 Deposited Plan 394488

**Purpose** For use in connection with a road purpose

**Registered Owners**Her Majesty the Queen

### **Interests**

516880 Reservations as to Coal, Gold and Silver

8326568.1 Consent Notice pursuant to Section 221 Resource Management Act 1991 - 2.11.2009 at 11:56 am

8326568.2 Consent Notice pursuant to Section 221 Resource Management Act 1991 - 2.11.2009 at 11:56 am

8326568.3 Consent Notice pursuant to Section 221 Resource Management Act 1991 - 2.11.2009 at 11:56 am

Subject to a right of way and rights to convey electricity, telecommunications and water over part marked B on DP 394488 created by Easement Instrument 8326568.7 - 2.11.2009 at 11:56 am

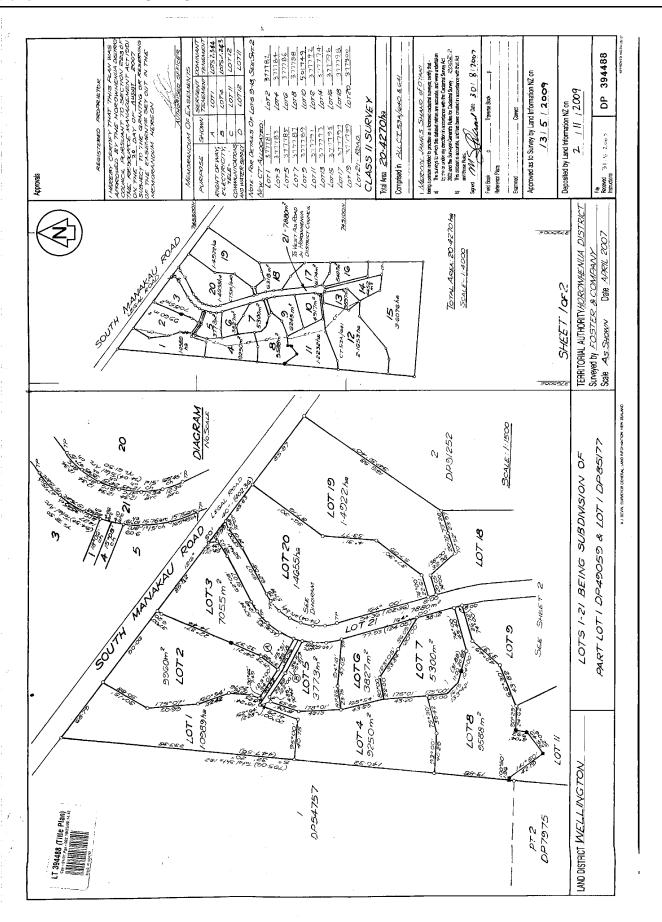
Appurtenant hereto is a right of way and rights to convey electricity, telecommunications and water created by Easement Instrument 8326568.7 - 2.11.2009 at 11:56 am


The easements created by Easement Instrument 8326568.7 are subject to Section 243 (a) Resource Management Act 1991

Land Covenant in Easement Instrument 8326568.8 - 2.11.2009 at 11:56 am 8381969.2 Encumbrance to Glenmorgen Limited - 22.12.2009 at 2:55 pm

8643772.1 Variation of the conditions of the Land Covenant created by easement instrument 8326568.8 - 29.11.2010 at 2:33 pm

Fencing Covenant in Transfer 10861403.1 - 29.9.2017 at 1:10 pm











Identifier 382873

Land Registration District Wellington

Date Issued 17 January 2008

**Prior References** WN6C/734

**Estate** Fee Simple

Area 1.1977 hectares more or less
Legal Description Lot 1 Deposited Plan 395949

**Registered Owners** 

Brent Andrew Tasi and Deborah Leigh Tasi

#### **Interests**

Appurtenant hereto is a right of way 20 links over part created by or referred to in Partition Order (Maori Land Court) 763500 - 6.11.1968 at 11:43 am

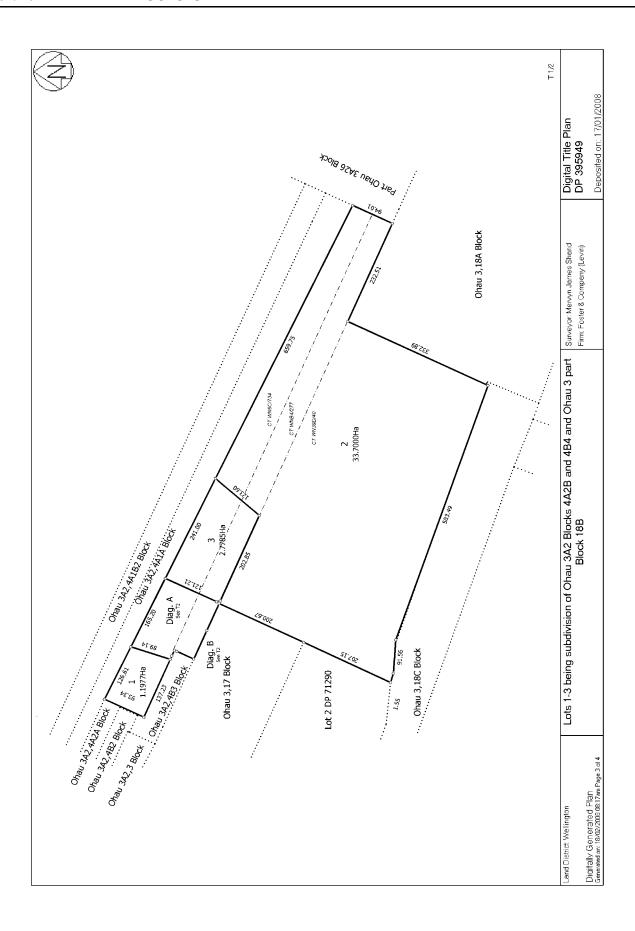
806665 Gazette Notice declaring portion of No.1 State Highway (Awapuni-Bluff) to be a limited access road - 18.11.1969 at 1.31 pm

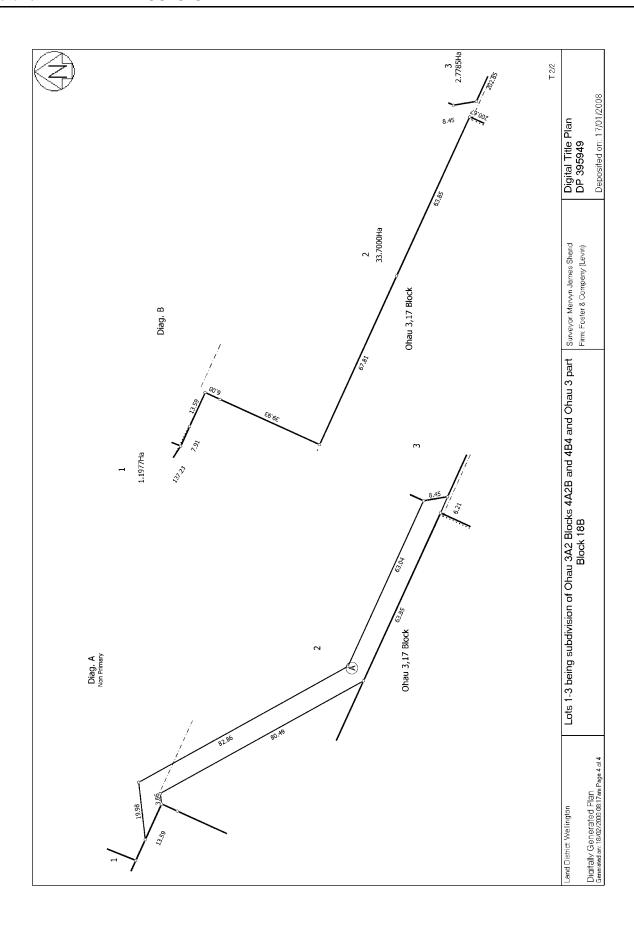
7681524.3 Consent Notice pursuant to Section 221 Resource Management Act 1991 - 17.1.2008 at 9:00 am

Appurtenant hereto is a right of way, right to convey electricity, telecommunications and computer media created by Easement Instrument 7681524.6 - 17.1.2008 at 9:00 am

Fencing Covenant in Transfer 7720813.2 - 24.4.2008 at 9:04 am

10751255.3 Mortgage to ASB Bank Limited - 28.4.2017 at 3:17 pm







**Search Copy** 



Identifier 384995

Land Registration District Wellington

Date Issued 21 November 2007

**Prior References** WN56C/694

**Estate** Fee Simple

Area 2.2677 hectares more or less
Legal Description Lot 2 Deposited Plan 396584
Purpose Use in conection with a road

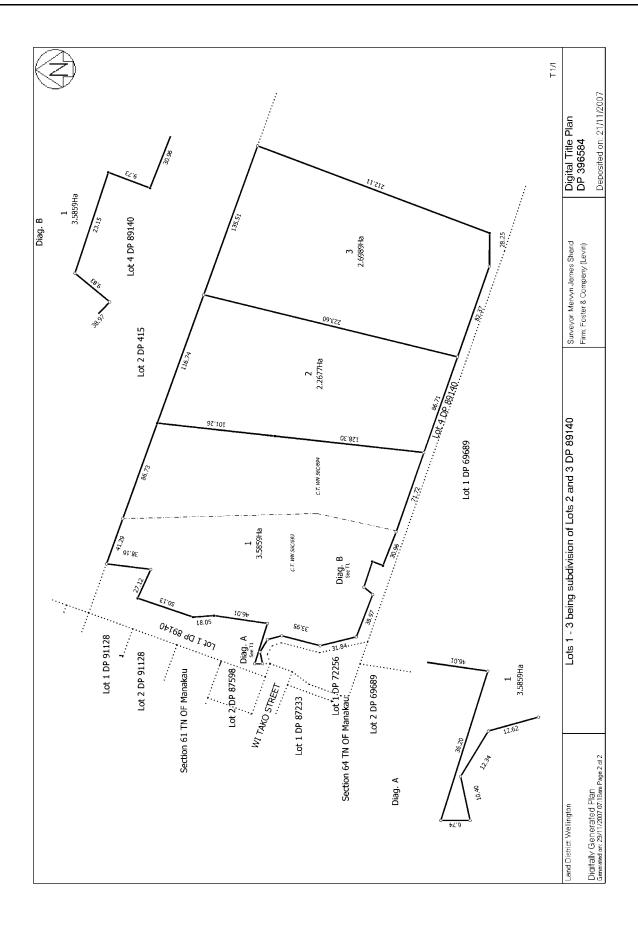
**Registered Owners** Her Majesty the Queen

### Interests

516880 Subject to reservations as to coal, gold and silver - 21.7.2000 at 3.11 pm

Appurtenant hereto are rights of way specified in Easement Certificate B794007.7 - 21.7.2000 at 3.11 pm

The easements specified in Easement Certificate B794007.7 are subject to Section 243(a) Resource Management Act 1991









Identifier 385892

Land Registration District Wellington

Date Issued 03 October 2008

**Prior References** WN20D/468

**Estate** Fee Simple

Area 5039 square metres more or less Legal Description Lot 1 Deposited Plan 396758

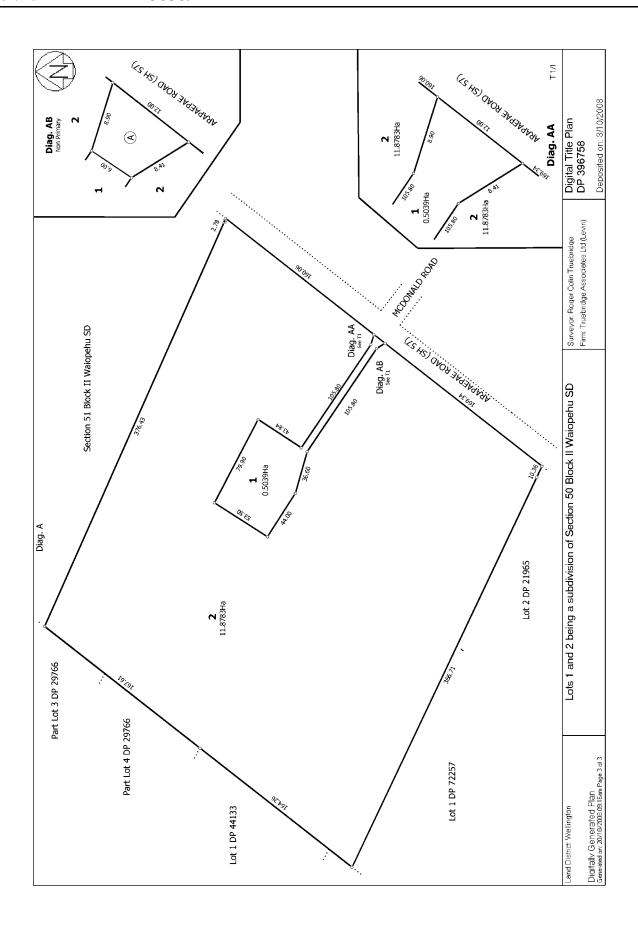
**Registered Owners** 

Ethan Michael Eddie Yeow and Lauren Jessica Cocks

#### **Interests**

Subject to Section 59 Land Act 1948

A043840 Gazette Notice declaring portion of State Highway No. 57 to be a limited access road - 24.6.1974 at 9.30 am 7955822.2 Consent Notice pursuant to Section 221 Resource Management Act 1991 - 3.10.2008 at 9:00 am 7955822.3 Consent Notice pursuant to Section 221 Resource Management Act 1991 - 3.10.2008 at 9:00 am Subject to a right of way and a right to convey gas, water, electricity, telecommunications and a right to drain water and sewage over part marked A on DP 396758 created by Easement Instrument 7955822.6 - 3.10.2008 at 9:00 am The easements created by Easement Instrument 7955822.6 are subject to Section 243 (a) Resource Management Act 1991 12488833.1 Compensation Certificate pursuant to Section 19 Public Works Act 1981 by Her Majesty the Queen - 17.6.2022 at 4:31 pm









Identifier 385893

Land Registration District Wellington

Date Issued 03 October 2008

**Prior References** WN20D/468

**Estate** Fee Simple

Area 11.8783 hectares more or less
Legal Description Lot 2 Deposited Plan 396758

**Registered Owners** 

Robert James Bloomfield, Carol Dorothy Bloomfield and Errol Alexander Macdonald

#### **Interests**

Subject to Section 59 Land Act 1948

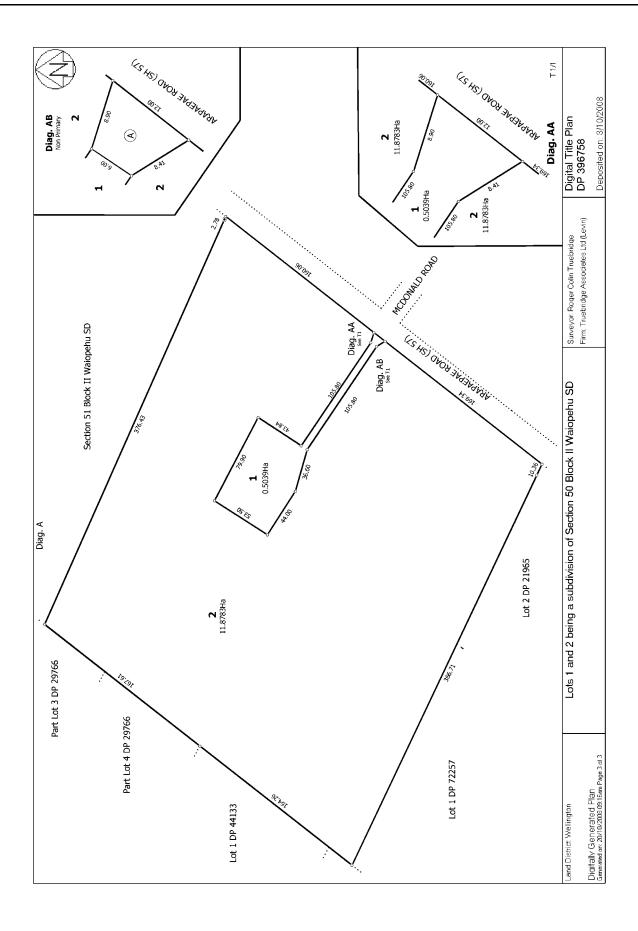
A043840 Gazette Notice declaring portion of State Highway No. 57 to be a limited access road - 24.6.1974 at 9.30 am

7955822.2 Consent Notice pursuant to Section 221 Resource Management Act 1991 - 3.10.2008 at 9:00 am

7955822.3 Consent Notice pursuant to Section 221 Resource Management Act 1991 - 3.10.2008 at 9:00 am

Appurtenant hereto is a right of way and a right to convey gas, water, electricity, telecommunications and a right to drain water and sewage created by Easement Instrument 7955822.6 - 3.10.2008 at 9:00 am

The easements created by Easement Instrument 7955822.6 are subject to Section 243 (a) Resource Management Act 1991 12562177.1 Compensation Certificate pursuant to Section 19 Public Works Act 1981 by His Majesty the King - 15.9.2022 at 3:09 pm









Identifier 386943

Land Registration District Wellington

Date Issued 03 January 2008

**Prior References** 

WN92/163

**Estate** Fee Simple

Area 1.0634 hectares more or less

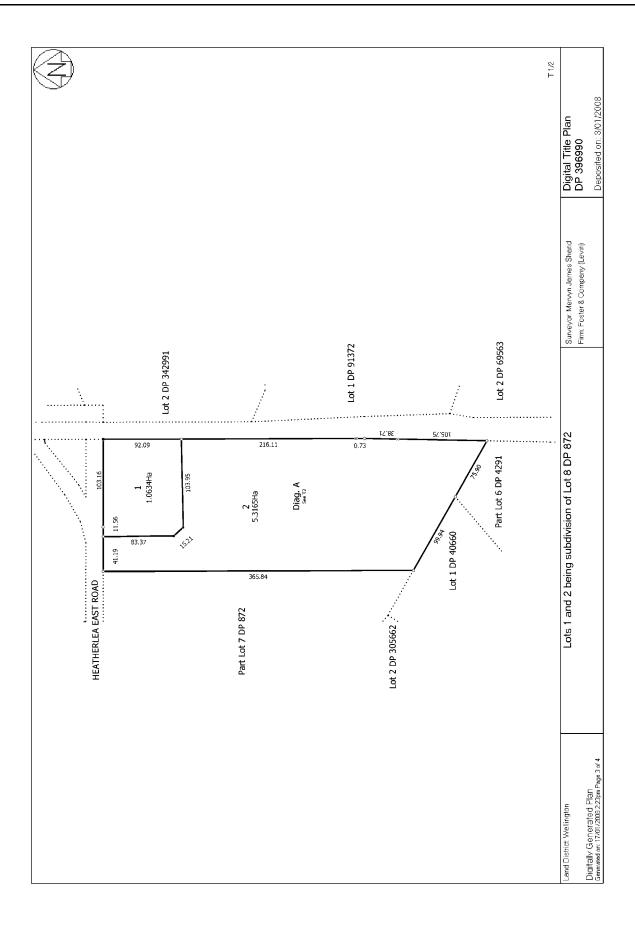
Legal Description Lot 1 Deposited Plan 396990

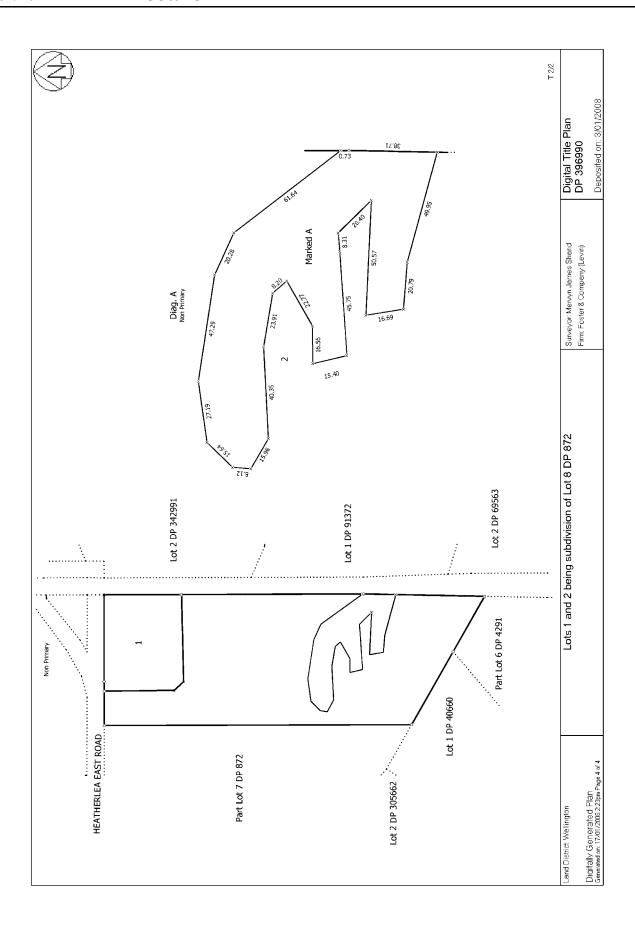
Purpose For use in connection with a road.

**Registered Owners** Her Majesty The Queen

### Interests

7671408.2 Consent Notice pursuant to Section 221 Resource Management Act 1991 - 3.1.2008 at 9:00 am 7671408.4 Consent Notice pursuant to Section 221 Resource Management Act 1991 - 3.1.2008 at 9:00 am











Identifier 386944

Land Registration District Wellington

Date Issued 03 January 2008

**Prior References** 

WN92/163

**Estate** Fee Simple


Area 5.3165 hectares more or less
Legal Description Lot 2 Deposited Plan 396990

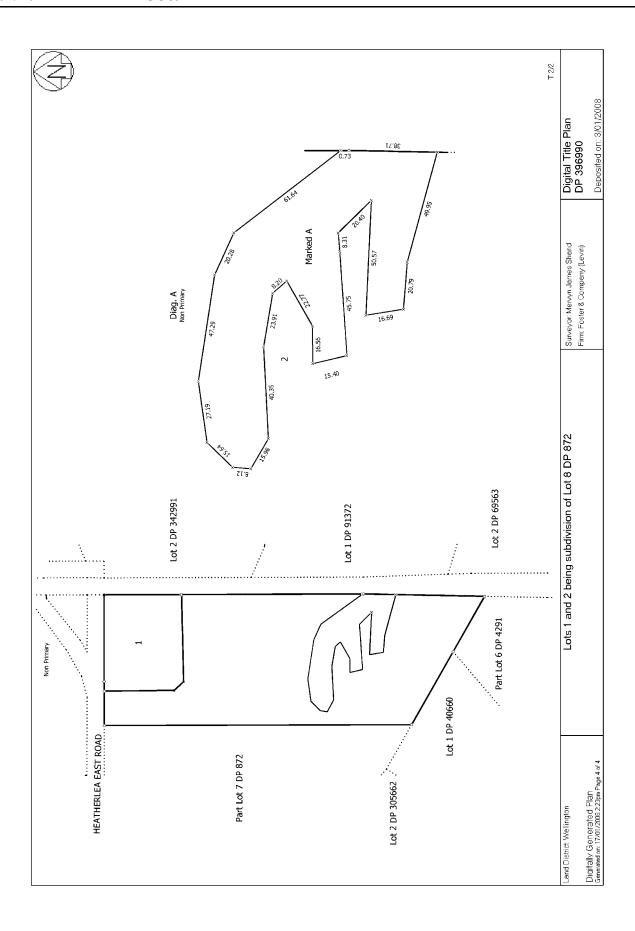
**Registered Owners** 

Han Wen Luo, Sharon Shook Yen Luo and Hamid & McHutchon Trustees (2003) Limited

#### **Interests**

7671408.2 Consent Notice pursuant to Section 221 Resource Management Act 1991 - 3.1.2008 at 9:00 am 7671408.3 Consent Notice pursuant to Section 221 Resource Management Act 1991 - 3.1.2008 at 9:00 am 7671408.4 Consent Notice pursuant to Section 221 Resource Management Act 1991 - 3.1.2008 at 9:00 am 10002922.3 Mortgage to Westpac New Zealand Limited - 7.4.2015 at 2:59 pm











Identifier 420530

Land Registration District Wellington

Date Issued 22 August 2011

**Prior References** WN17C/529

**Estate** Fee Simple

Area 6.5629 hectares more or less

Legal Description Lot 1 Deposited Plan 405870

Purpose for use in connection with a road

**Registered Owners**Her Majesty the Queen

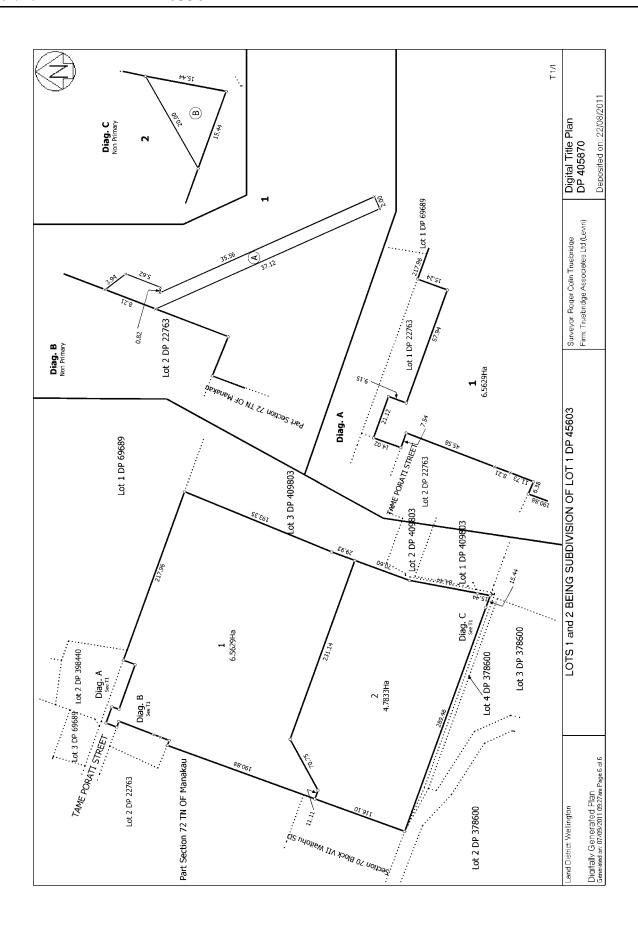
### **Interests**

Subject to the reservation as to coal, gold and silver set out in 516880

Subject to a right to drain sewage over part marked A on DP 405870 created by Transfer B830682.1 - 17.4.2001 at 10.25 am

Appurtenant hereto is a right of way, right to convey water, electricity, gas, telecommunications and right to drain water and sewage created by Easement Instrument 8699465.6 - 8.4.2011 at 11:56 am

The easements created by Easement Instrument 8699465.6 are subject to Section 243 (a) Resource Management Act 1991 8731215.2 Consent Notice pursuant to Section 221 Resource Management Act 1991 - 22.8.2011 at 3:12 pm









Identifier 423307

Land Registration District Wellington

Date Issued 14 March 2012

**Prior References** WN6C/289

**Estate** Fee Simple

Area 2.5641 hectares more or less
Legal Description Lot 2 Deposited Plan 406641

**Registered Owners** 

Michael George Tompson and ARL Tompson Trust Limited

#### **Interests**

Subject to a right of way and a right to convey water, electric power and telephone rights over part marked B on DP 406641 specified in Easement Certificate 761081 - 15.10.1968 at 11:13 am

Appurtenant hereto is a right of way and a right to convey water, electric power and telephone rights as specified in Easement Certificate 761081 - 15.10.1968 at 11:13 am

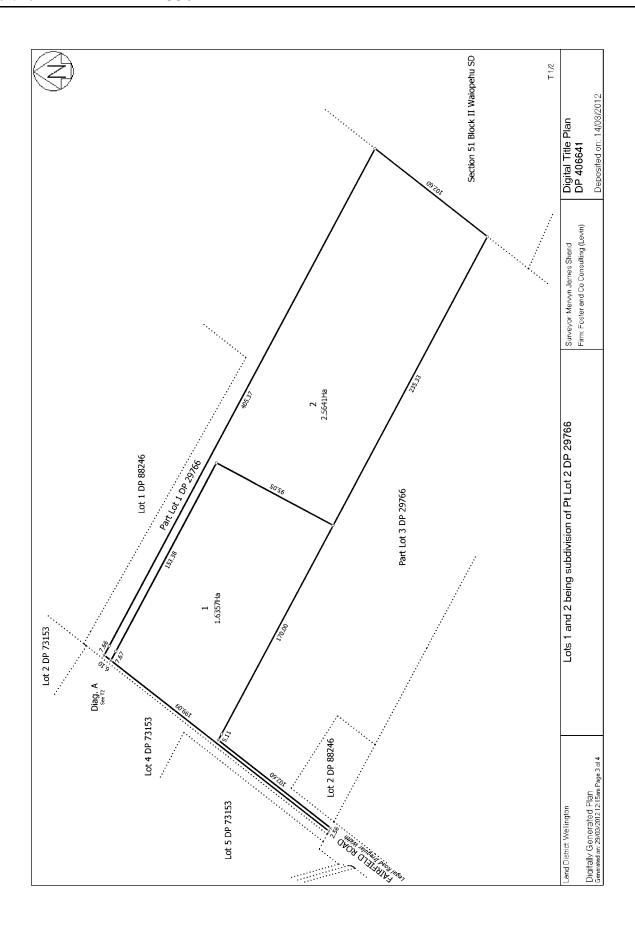
Subject to Section 206 Land Act 1924

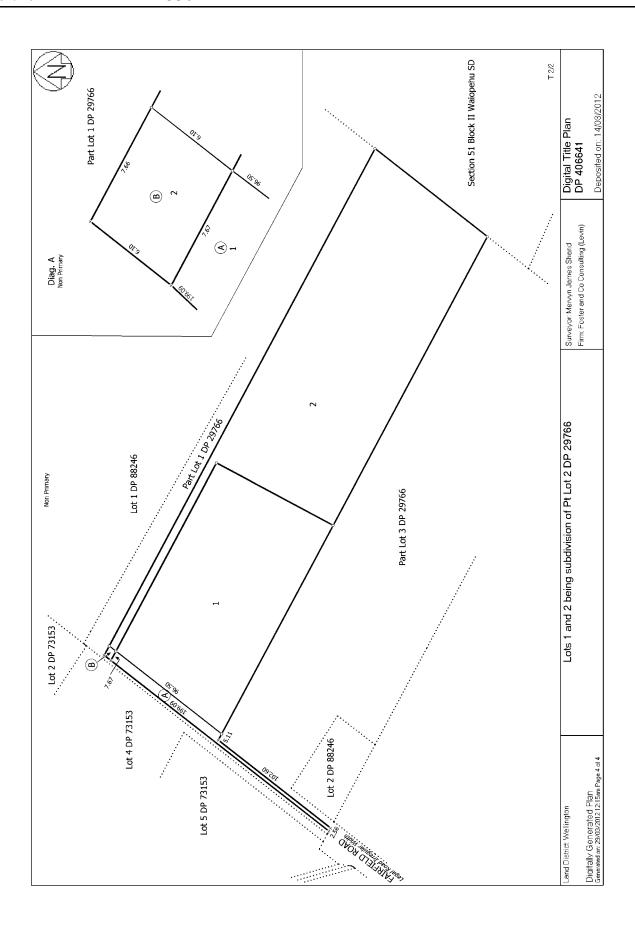
9004817.1 Consent Notice pursuant to Section 221 Resource Management Act 1991 - 14.3.2012 at 3:34 pm

Subject to a right of way and a right to convey water, electricity and telecommunications over part marked B on DP 406641 created by Easement Instrument 9004817.4 - 14.3.2012 at 3:34 pm

Appurtenant hereto is a right of way and a right to convey water, electricity and telecommunications created by Easement Instrument 9004817.4 - 14.3.2012 at 3:34 pm

The easements created by Easement Instrument 9004817.4 are subject to Section 243 (a) Resource Management Act 1991 12068766.6 Mortgage to ANZ Bank New Zealand Limited - 29.4.2021 at 8:14 am







# RECORD OF TITLE UNDER LAND TRANSFER ACT 2017 QUALIFIED





Identifier 426720

Land Registration District Wellington

**Date Registered** 04 July 2008 09:00 am

**Prior References** 

WN53/13 WN62/15

Type Partition Order Instrument MFPO 7867268.1

**Area** 20.1331 hectares more or less

Legal Description Ohau 3 Subdivisions 15 and 16 No. 2B

Block

### **Registered Owners**

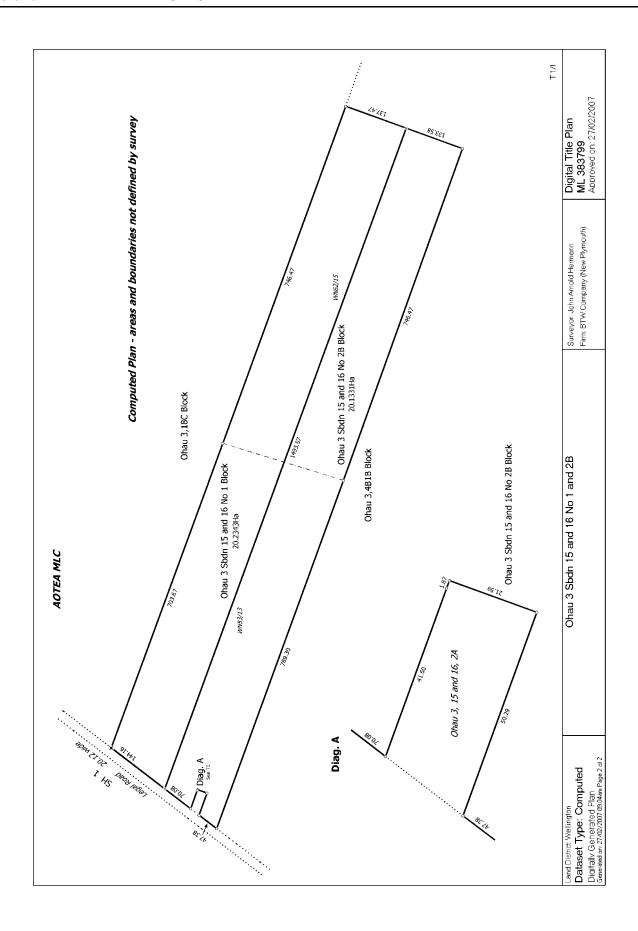
Tamati James Blundell, Lydia Elsie Mackie, Clinton Tane Nui Te Po Putu and Eunice Elaine Tansley as responsible trustees, jointly, no survivorship

#### Interests

The within order has been embodied in the register pursuant to Section 124(1) Te Ture Whenua Maori Act 1993. It will not be finally constituted a folium of the register until a plan has been deposited pursuant to Section 167(5) Land Transfer Act 1952

K23789 Certificate of Charge by The Commissioner of Taxes - 28.3.1941 at 2:15 pm (affects part formerly in CT WN62/15)

7867268.3 Status Order determining the status of the within land to be Maori Freehold Land - 4.7.2008 at 9:00 am



426720



## Report on Maori Land details for the following Record(s) of Title



Record(s) of Title

426720

Identified as potentially Maori Freehold Land

\*\*\* End of Report \*\*\*



### **Search Copy**



Identifier 431103

Land Registration District Wellington

Date Issued 08 April 2011

**Prior References** 

315645 315647

**Estate** Fee Simple

Area 27.1060 hectares more or less
Legal Description Lot 3 Deposited Plan 408558

**Registered Owners** 

Sarah Jeannette Hamlin Payne

### **Interests**

Subject to the reservations as to coal, gold and silver as set out in No 516880

Appurtenant hereto is a right of way specified in Easement Certificate 582605.2

7260489.4 Consent Notice pursuant to Section 221 Resource Management Act 1991 - 5.3.2007 at 9:00 am

7260489.5 Consent Notice pursuant to Section 221 Resource Management Act 1991 - 5.3.2007 at 9:00 am

Subject to a right of way, right to supply electricity, telecommunications & water over part marked B DP 408558 created by Easement Instrument 7260489.7 - 5.3.2007 at 9:00 am

Appurtenant to part formerly contained in CFR 315647 is a right of way, right to supply electricity, telecommunications & water created by Easement Instrument 7260489.7 - 5.3.2007 at 9:00 am

The easements created by Easement Instrument 7260489.7 are subject to Section 243 (a) Resource Management Act 1991 Subject to a right of way over parts marked B, B1, B4 & H on DP 408558 created by Easement Instrument 7347713.2 - 2.5.2007 at 9:00 am

8699465.3 Consent Notice pursuant to Section 221 Resource Management Act 1991 - 8.4.2011 at 11:56 am

Subject to a right of way, right to convey water, electricity, gas, telecommunications and right to drain water and sewage over parts marked B, B1, B3 & B4 on DP 408558 created by Easement Instrument 8699465.6 - 8.4.2011 at 11:56 am

The easements created by Easement Instrument 8699465.6 are subject to Section 243 (a) Resource Management Act 1991

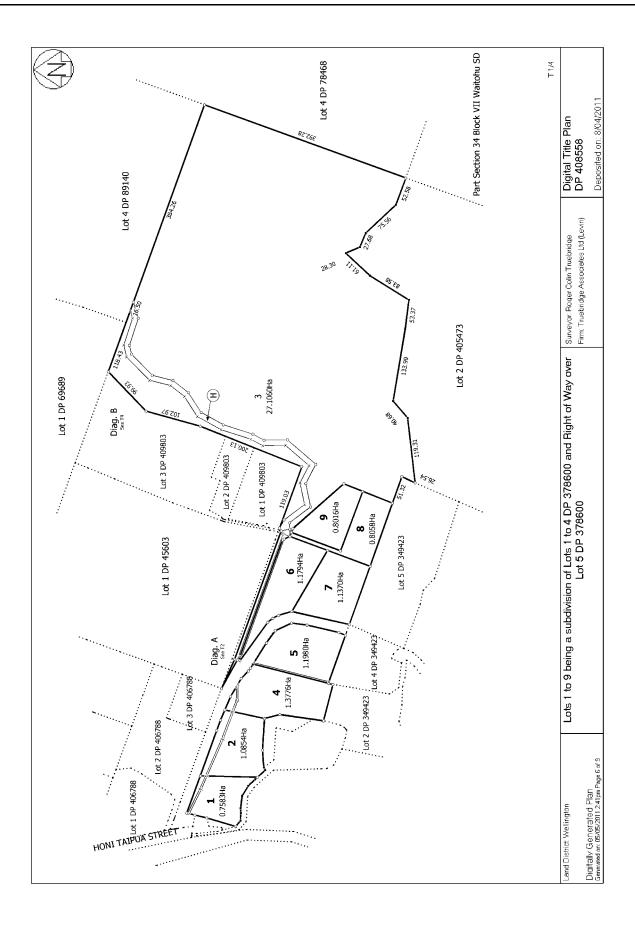
Appurtenant hereto is a right of way created by Easement Instrument 8731215.8 - 22.8.2011 at 3:12 pm

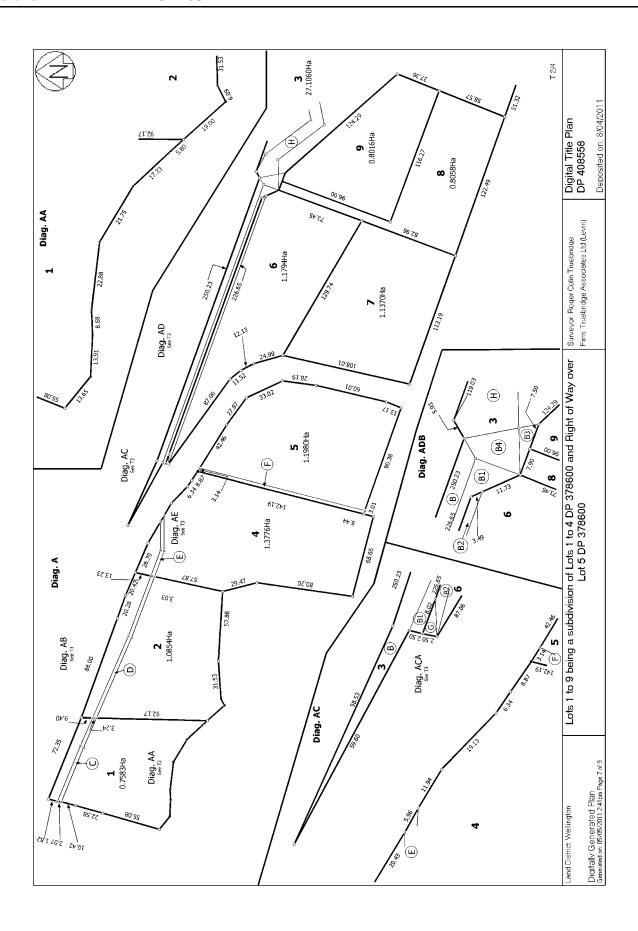
The easements created by Easement Instrument 8731215.8 are subject to Section 243 (a) Resource Management Act 1991

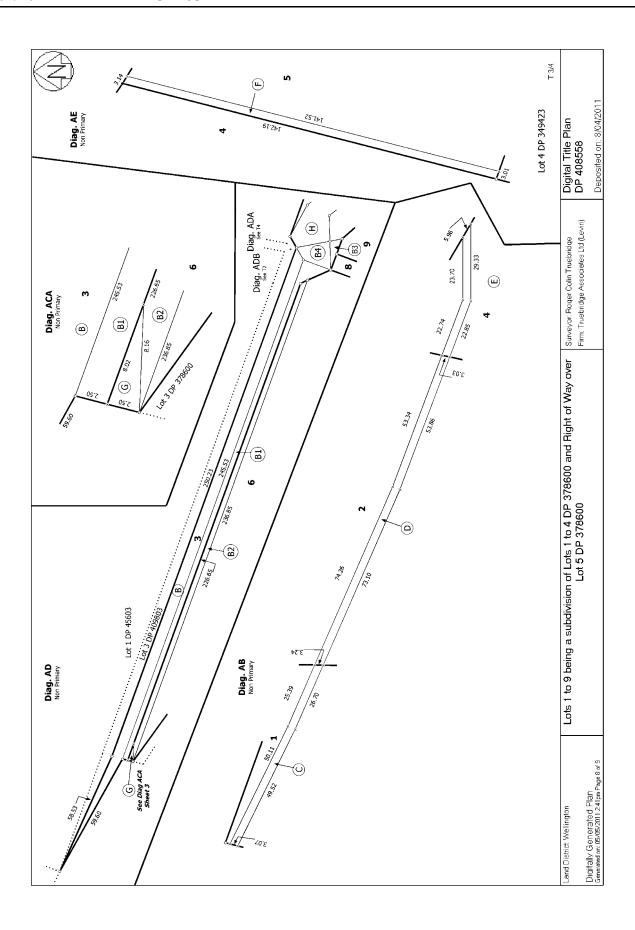
Subject to a right (in gross) to convey electricity over parts marked B, B1, B3 and B4 on DP 408558 and J and K on DP 437849 in favour of Electra Limited created by Easement Instrument 8738208.1 - 22.8.2011 at 3:16 pm

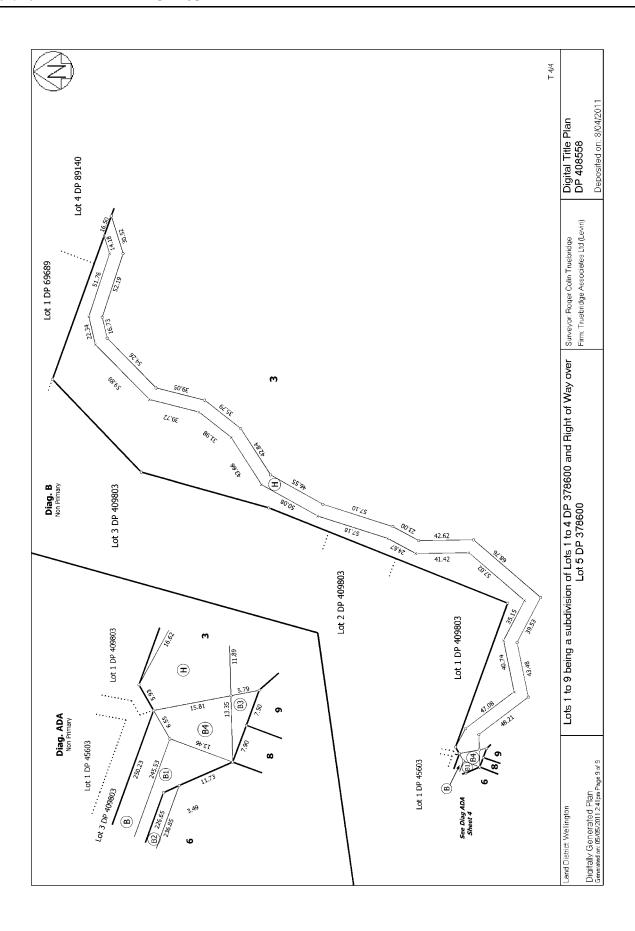
Subject to a right to convey electricity and telecommunications over parts marked J and K on DP 437849 and B, B1, B3 and B4 on DP 408558 created by Easement Instrument 8738208.2 - 22.8.2011 at 3:16 pm

Subject to a right of way, right to convey electricity, telecommunications, water, gas and a right to drain water and sewage over parts marked B and B1 on DP 408558 created by Easement Instrument 8738208.4 - 22.8.2011 at 3:16 pm















Identifier 431105

Land Registration District Wellington

Date Issued 08 April 2011

**Prior References** 

315645

**Estate** Fee Simple

Area 1.1980 hectares more or less
Legal Description Lot 5 Deposited Plan 408558

**Registered Owners** 

Andrew Raymond Seaforth Brown

### **Interests**

Subject to the reservations as to coal, gold and silver as set out in No 516880

Appurtenant hereto is a right of way specified in Easement Certificate 582605.2

7260489.4 Consent Notice pursuant to Section 221 Resource Management Act 1991 - 5.3.2007 at 9:00 am

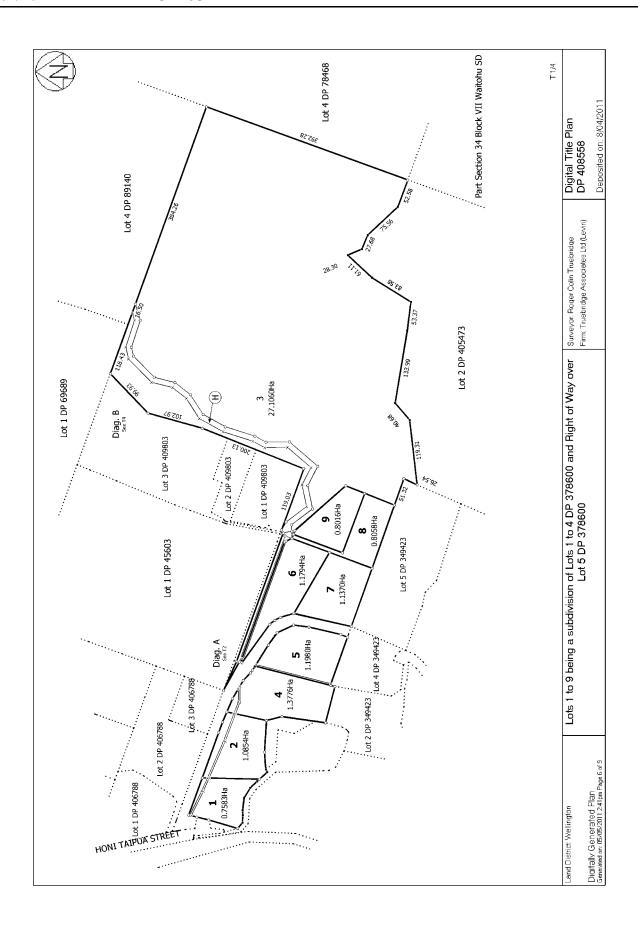
7260489.5 Consent Notice pursuant to Section 221 Resource Management Act 1991 - 5.3.2007 at 9:00 am

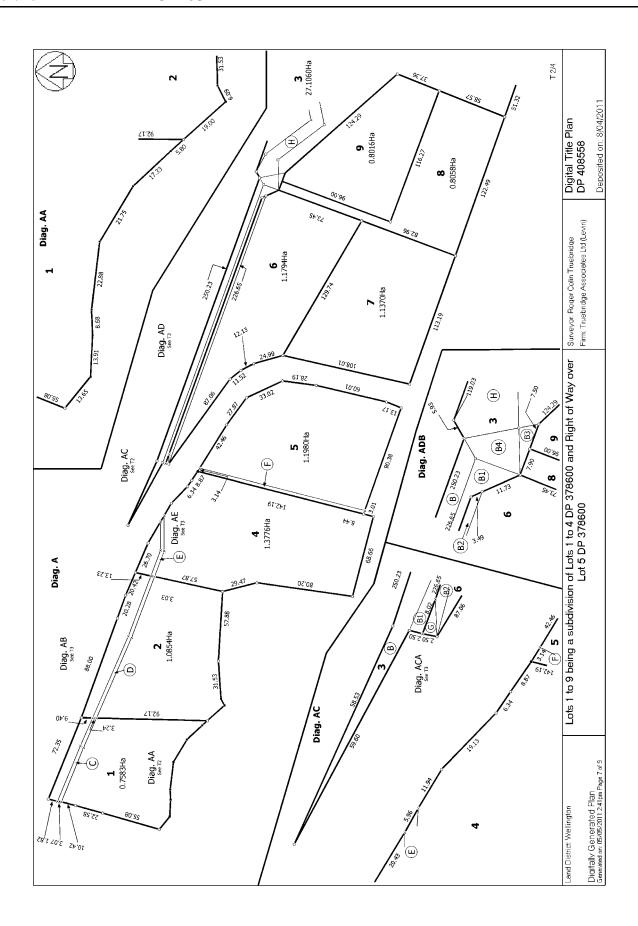
Subject to a right to drain stormwater in gross over marked F DP 408558 to Horowhenua District Council created by Easement Instrument 7260489.9 - 5.3.2007 at 9:00 am

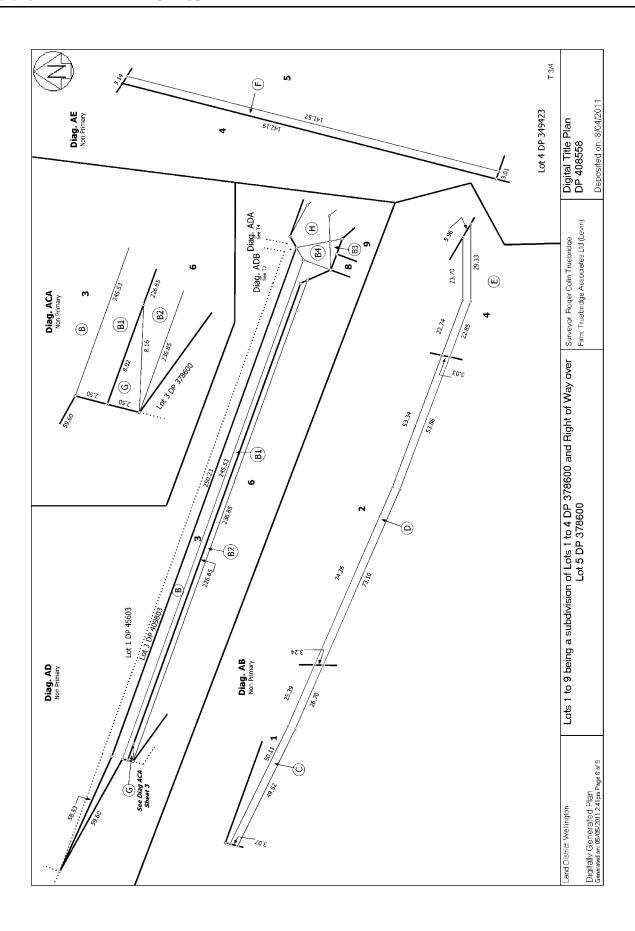
The easements created by Easement Instrument 7260489.9 are subject to Section 243 (a) Resource Management Act 1991

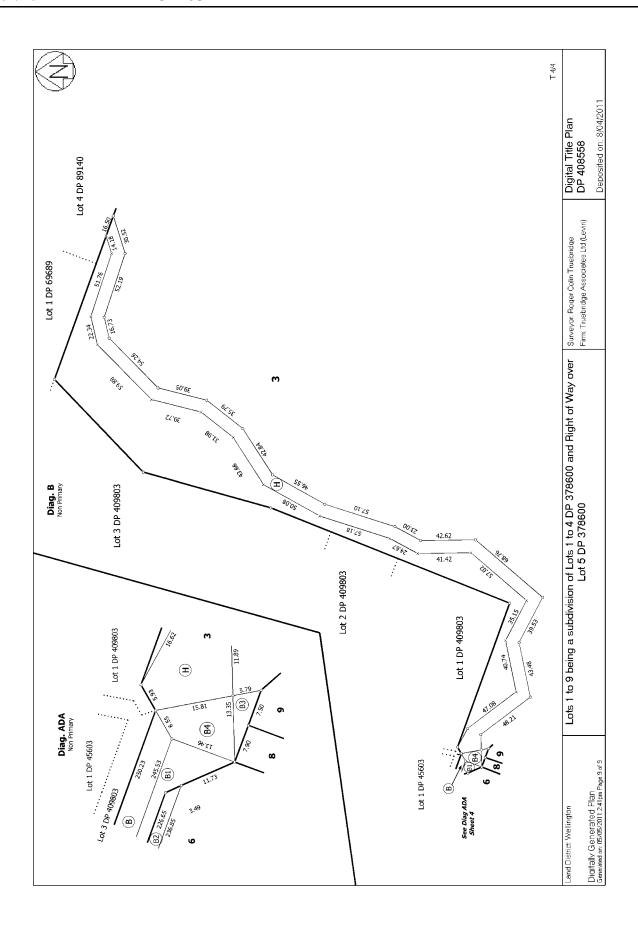
8699465.3 Consent Notice pursuant to Section 221 Resource Management Act 1991 - 8.4.2011 at 11:56 am

12422305.1 Compensation Certificate pursuant to Section 19 Public Works Act 1981 by Her Majesty the Queen - 1.4.2022 at 4:26 pm















Identifier 431106

Land Registration District Wellington

Date Issued 08 April 2011

**Prior References** 

315645

**Estate** Fee Simple

Area 1.1794 hectares more or less
Legal Description Lot 6 Deposited Plan 408558

**Registered Owners** 

Micheal James Farrugia and Melissa Mary Basil-Jones

### **Interests**

Subject to the reservations as to coal, gold and silver as set out in No 516880

Appurtenant hereto is a right of way specified in Easement Certificate 582605.2

7260489.4 Consent Notice pursuant to Section 221 Resource Management Act 1991 - 5.3.2007 at 9:00 am

7260489.5 Consent Notice pursuant to Section 221 Resource Management Act 1991 - 5.3.2007 at 9:00 am

Subject to a right of way over parts marked B2 & G on DP 408558 created by Easement Instrument 7347713.2 - 2.5.2007 at 9:00 am

8699465.3 Consent Notice pursuant to Section 221 Resource Management Act 1991 - 8.4.2011 at 11:56 am

Appurtenant hereto is a right of way, right to convey water, electricity, gas, telecommunications and right to drain water and sewage created by Easement Instrument 8699465.6 - 8.4.2011 at 11:56 am

The easements created by Easement Instrument 8699465.6 are subject to Section 243 (a) Resource Management Act 1991

Appurtenant hereto is a right of way created by Easement Instrument 8731215.8 - 22.8.2011 at 3:12 pm

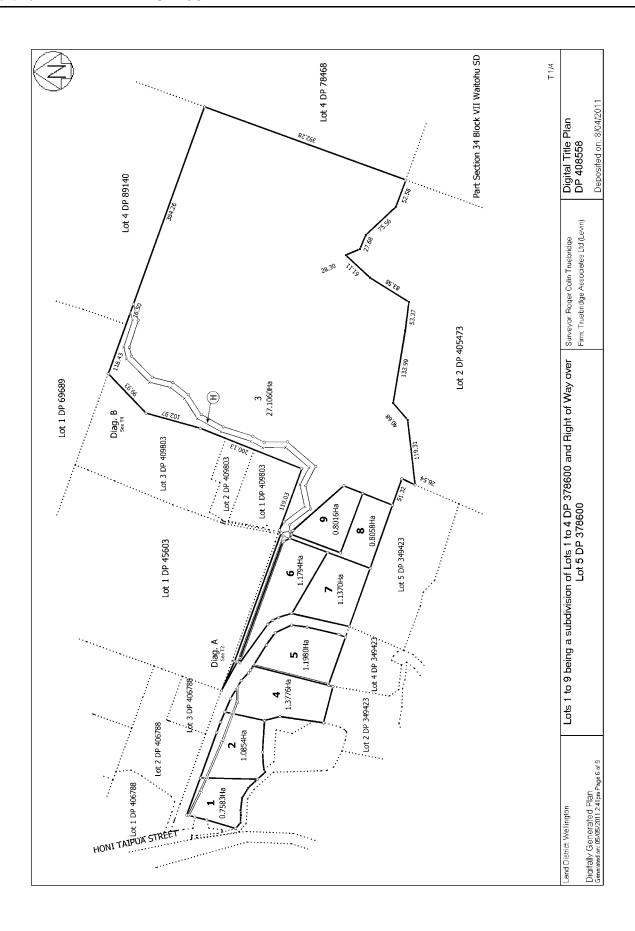
The easements created by Easement Instrument 8731215.8 are subject to Section 243 (a) Resource Management Act 1991

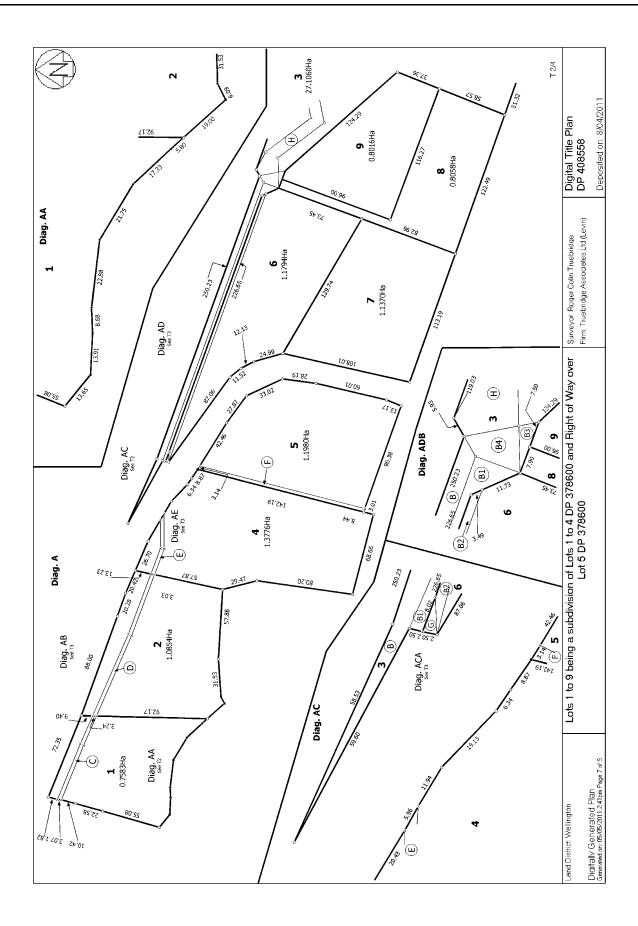
Subject to a right (in gross) to convey electricity over part marked B2 on DP 408558 in favour of Electra Limited created by Easement Instrument 8738208.1 - 22.8.2011 at 3:16 pm

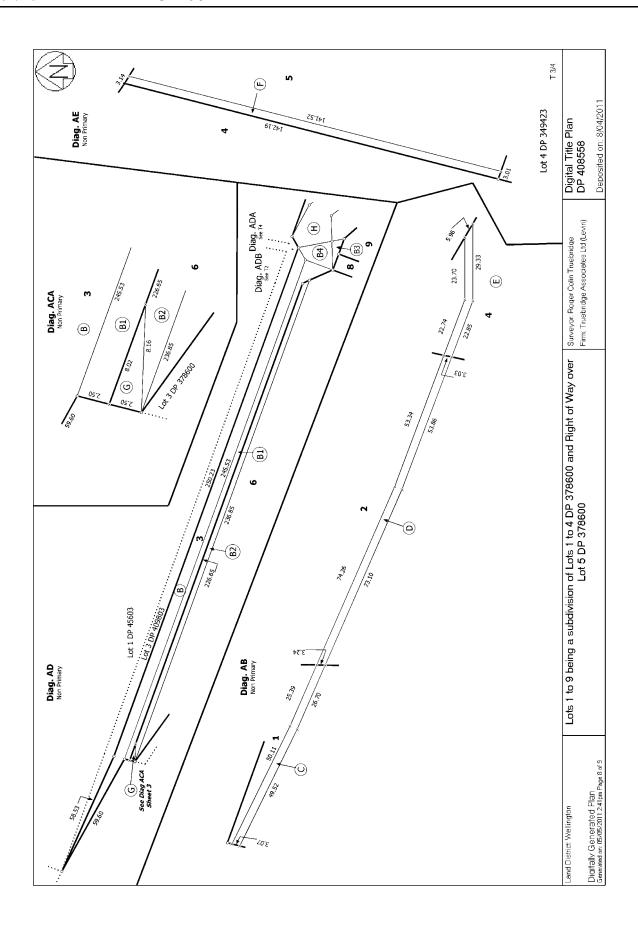
Subject to a right to convey electricity and telecommunications over parts marked B2 and G on DP 408558 created by Easement Instrument 8738208.2 - 22.8.2011 at 3:16 pm

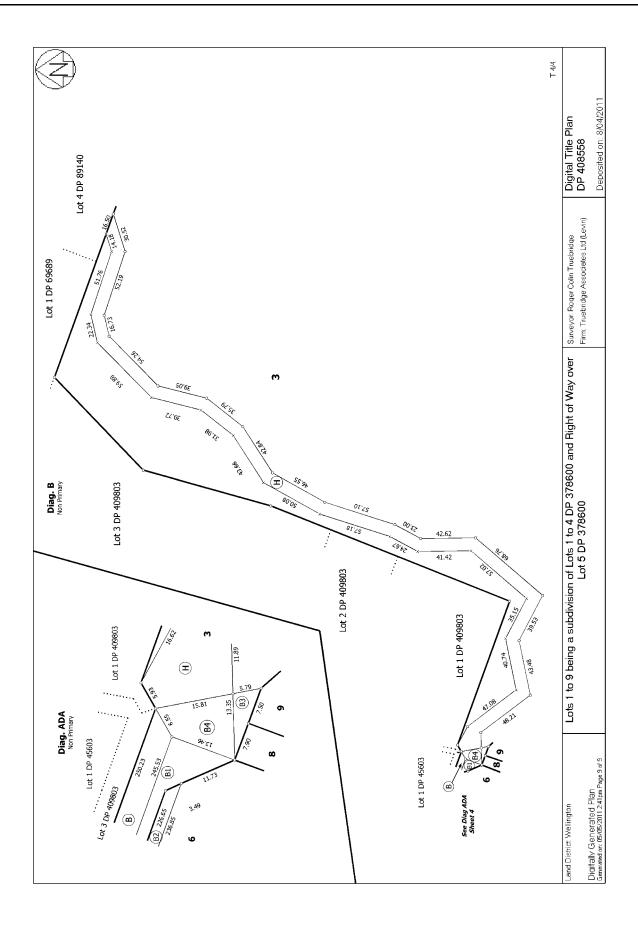
Subject to a right of way, right to convey electricity, telecommunications, water, gas and a right to drain water and sewage over part marked B2 on DP 408558 created by Easement Instrument 8738208.4 - 22.8.2011 at 3:16 pm

12256918.2 Mortgage to ASB Bank Limited - 8.10.2021 at 3:54 pm











### **Search Copy**



Identifier 435936

Land Registration District Wellington

Date Issued 27 January 2009

**Prior References** 

315648

**Estate** Fee Simple

Area 3.9298 hectares more or less
Legal Description Lot 3 Deposited Plan 409803

**Registered Owners**Stobart Holdings Limited

### **Interests**

516880 reservations as to Coal, Gold and Silver - 15.8.1962 at 2:25 pm

Appurtenant hereto is a right of way specified in Easement Certificate 582605.2 - 20.9.1983 at 1:37 pm

7260489.4 Consent Notice pursuant to Section 221 Resource Management Act 1991 - 5.3.2007 at 9:00 am

7260489.5 Consent Notice pursuant to Section 221 Resource Management Act 1991 - 5.3.2007 at 9:00 am

Subject to a right of way,right to supply electricity,telecommunications & water over part marked A DP 409803 created by Easement Instrument 7260489.7 - 5.3.2007 at 9:00 am

Appurtenant hereto is a right of way, right to supply electricity, telecommunications & water created by Easement Instrument 7260489.7 - 5.3.2007 at 9:00 am

The easements created by Easement Instrument 7260489.7 are subject to Section 243 (a) Resource Management Act 1991

8055670.3 Consent Notice pursuant to Section 221 Resource Management Act 1991 - 27.1.2009 at 10:55 am

8055670.4 Consent Notice pursuant to Section 221 Resource Management Act 1991 - 27.1.2009 at 10:55 am

8055670.5 Consent Notice pursuant to Section 221 Resource Management Act 1991 - 27.1.2009 at 10:55 am

8055670.6 Consent Notice pursuant to Section 221 Resource Management Act 1991 - 27.1.2009 at 10:55 am

Subject to a right of way, right to convey electricity, telecommunications, gas, and water, right to drain water and sewage over part marked A, B and D on DP 409803 created by Easement Instrument 8055670.8 - 27.1.2009 at 10:55 am

Appurtenant hereto is a right of way, right to convey electricity, telecommunications, gas, and water, right to drain water and sewage created by Easement Instrument 8055670.8 - 27.1.2009 at 10:55 am

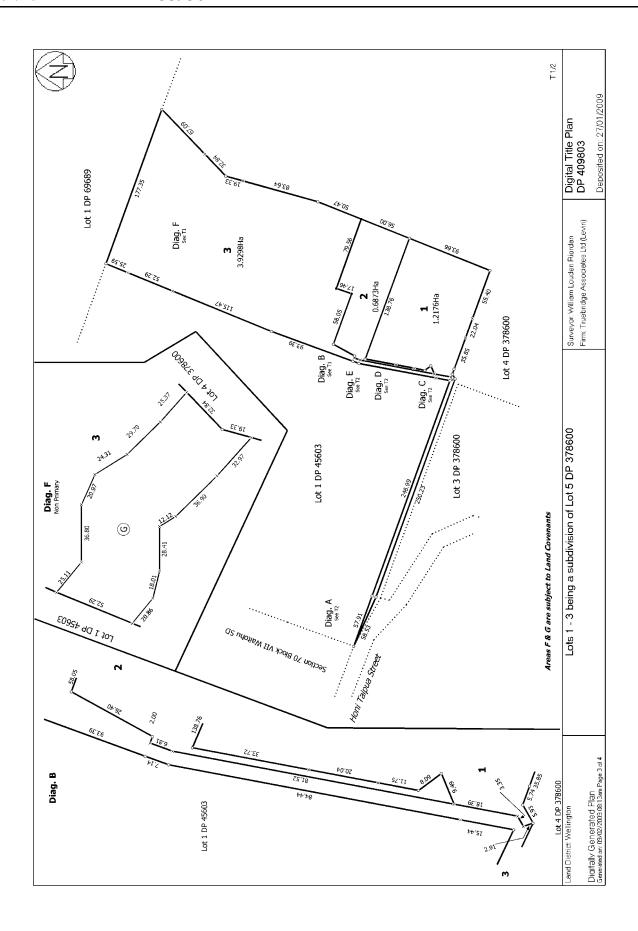
The easements created by Easement Instrument 8055670.8 are subject to Section 243 (a) Resource Management Act 1991 Land Covenant in Easement Instrument 8055670.9 - 27.1.2009 at 10:55 am

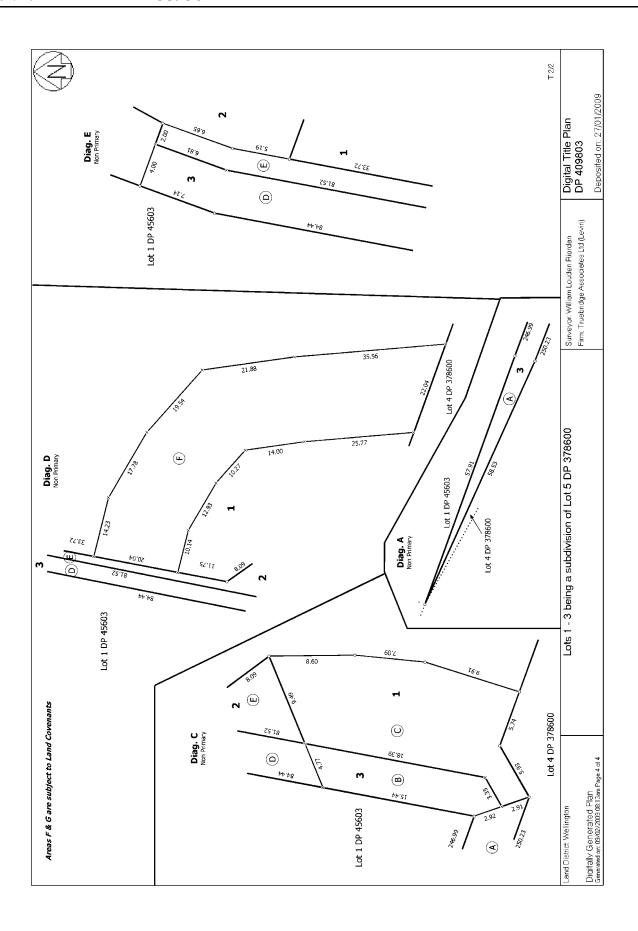
Appurtenant hereto is a right of way created by Easement Instrument 8731215.9 - 22.8.2011 at 3:12 pm

Appurtenant hereto is a right to convey electricity and telecommunications created by Easement Instrument 8738208.2 - 22.8.2011 at 3:16 pm

Subject to a right of way, right to convey electricity, telecommunications and water over part marked A on DP 409803 created by Easement Instrument 8738208.4 - 22.8.2011 at 3:16 pm

11882566.3 Mortgage to Westpac New Zealand Limited - 13.10.2020 at 4:09 pm







## RECORD OF TITLE UNDER LAND TRANSFER ACT 2017 QUALIFIED





Identifier 436213

Land Registration District Wellington

**Date Registered** 22 July 2008 09:00 am

**Prior References** 

WN53/13 WN62/15

Type Partition Order Instrument MFPO 7884728.1

**Area** 20.2343 hectares more or less

Legal Description Ohau 3 Subdivisions 15 & 16 No.1 Block

**Registered Owners** 

Maori Trustee as responsible trustee

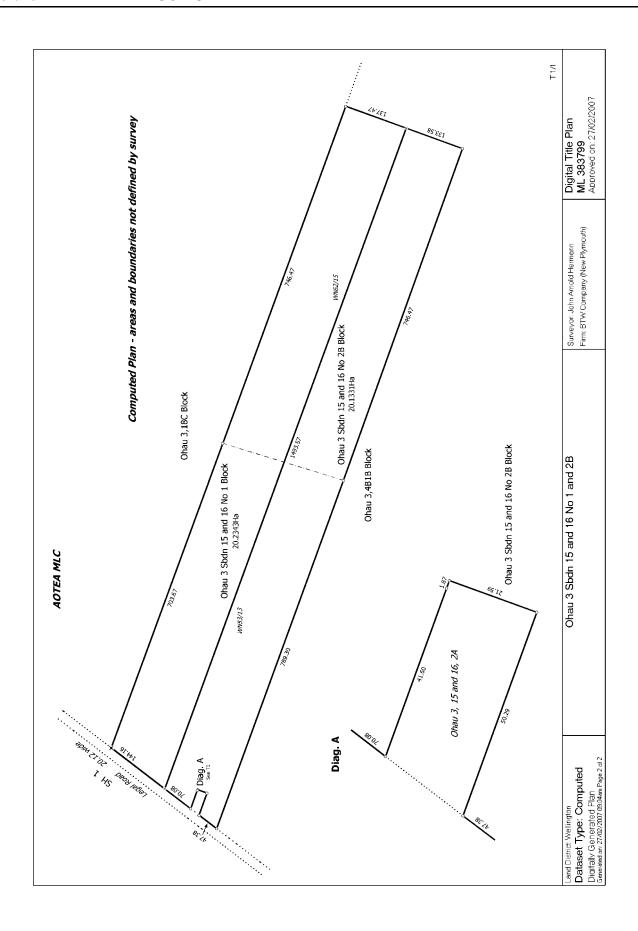
### **Interests**

The within order has been embodied in the register pursuant to Section 124(1) Te Ture Whenua Maori Act 1993. It will not be finally constituted a folium of the register until a plan has been deposited pursuant to Section 167(5) Land Transfer Act 1952

K23789 Certificate of Charge by The Commissioner of Taxes - 28.3.1941 at 2:15 pm (affects part formerly in CT WN62/15)

806665 Gazette Notice declaring a portion of State Highwy No.1 (Awapuni-Bluff) to be a limited access road - 18.11.1969 at 1:31 pm

7884728.3 Status Order determining the status of the within land to be Maori Freehold Land - 22.7.2008 at 9:00 am



436213



## Report on Maori Land details for the following Record(s) of Title



Record(s) of Title

436213

Identified as potentially Maori Freehold Land

\*\*\* End of Report \*\*\*







Identifier 478612

Land Registration District Wellington

Date Issued 29 October 2009

**Prior References** WN54C/84

**Estate** Fee Simple

Area 58.4419 hectares more or less
Legal Description Lot 1 Deposited Plan 420651

**Registered Owners**David J Honore Limited

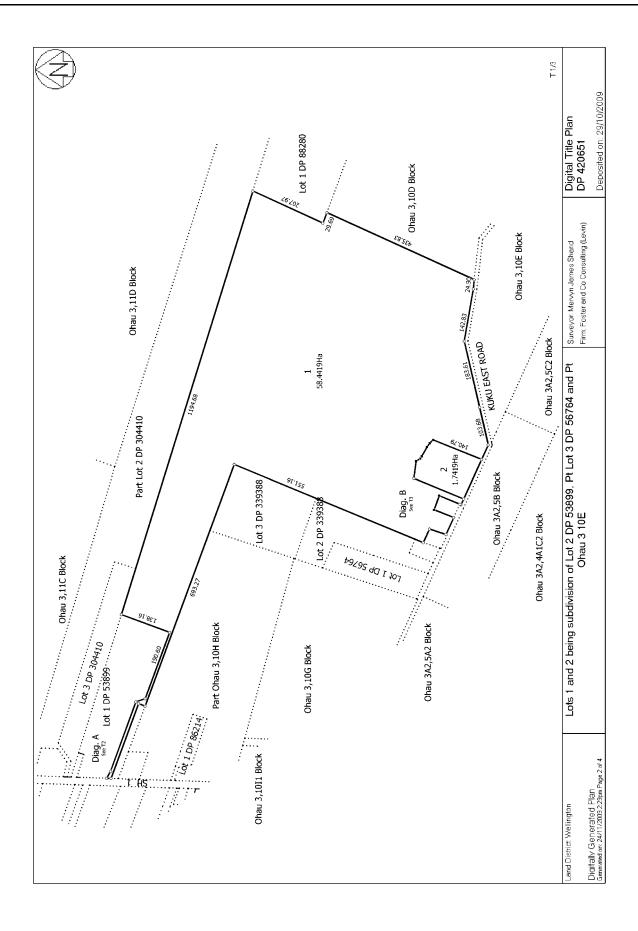
### **Interests**

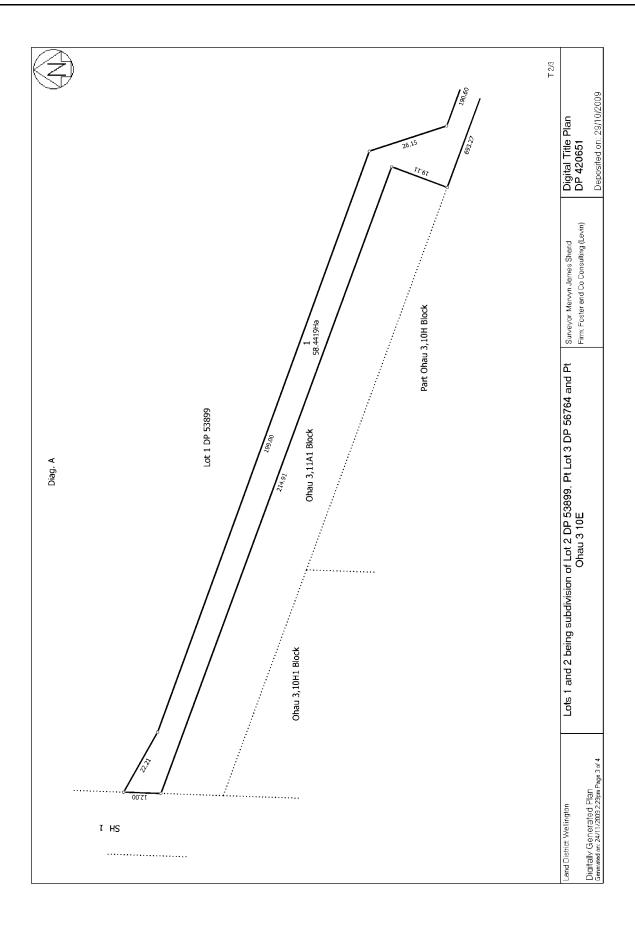
806665 Gazette Notice declaring the adjoining State Highway No. 1 to be a limited access road - 18.11.1969 at 1:31 pm (affects part formerly Lot 2 DP 53899)

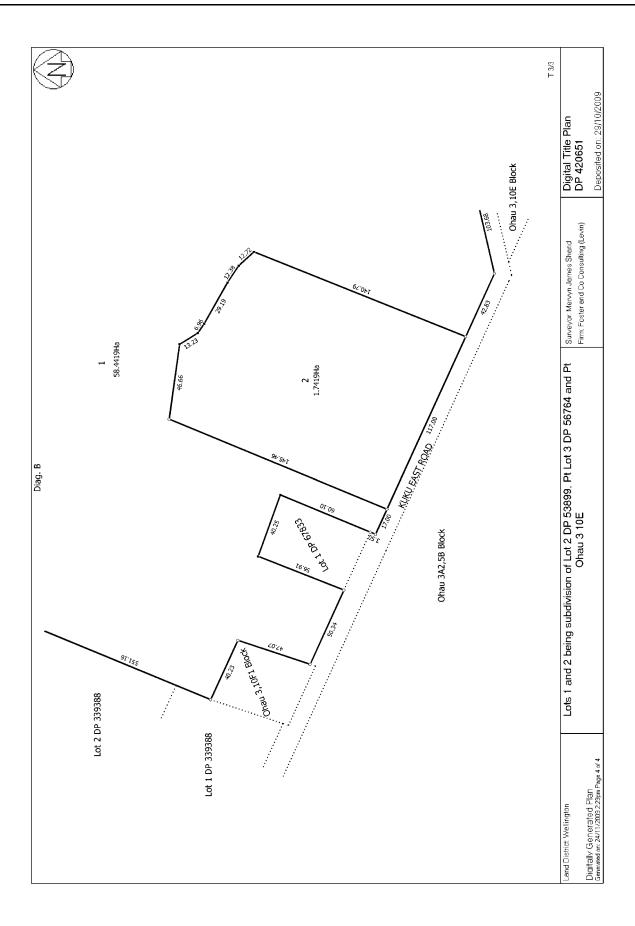
8312908.1 Consent Notice pursuant to Section 221 Resource Management Act 1991 - 29.10.2009 at 3:40 pm

8521437.3 Mortgage to Bank of New Zealand - 1.7.2010 at 10:02 am

9168689.1 Notice pursuant to Section 195(2) Climate Change Response Act 2002 - 31.8.2012 at 4:45 pm









**Search Copy** 



Identifier 478613

Land Registration District Wellington

Date Issued 29 October 2009

**Prior References** WN54C/84

**Estate** Fee Simple

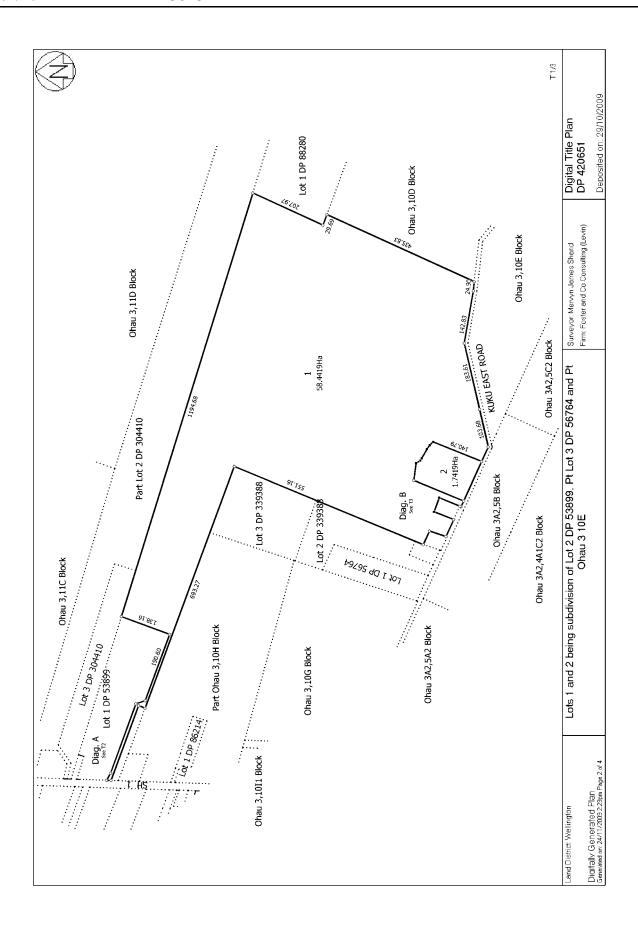
Area 1.7419 hectares more or less
Legal Description Lot 2 Deposited Plan 420651

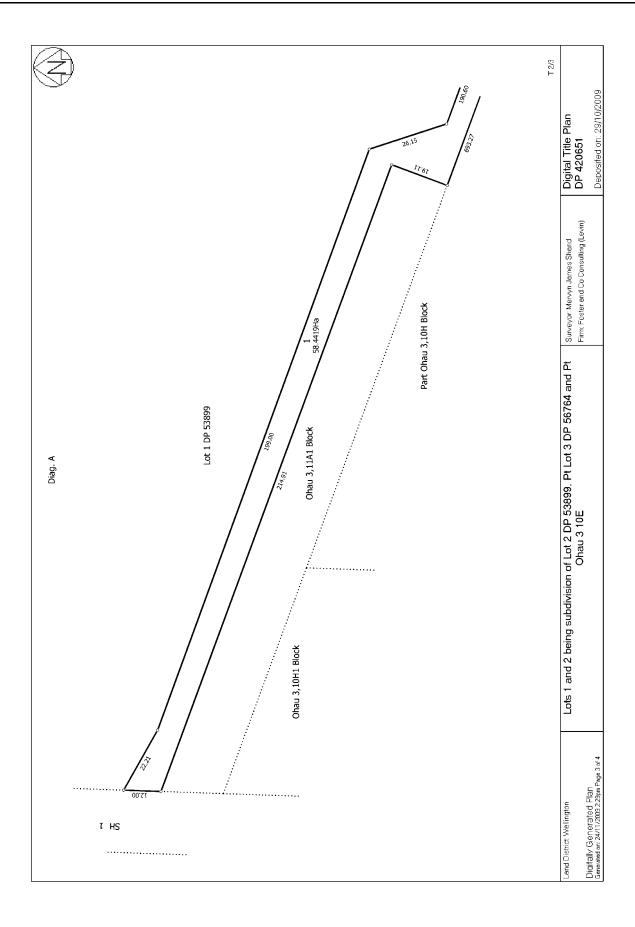
**Registered Owners** 

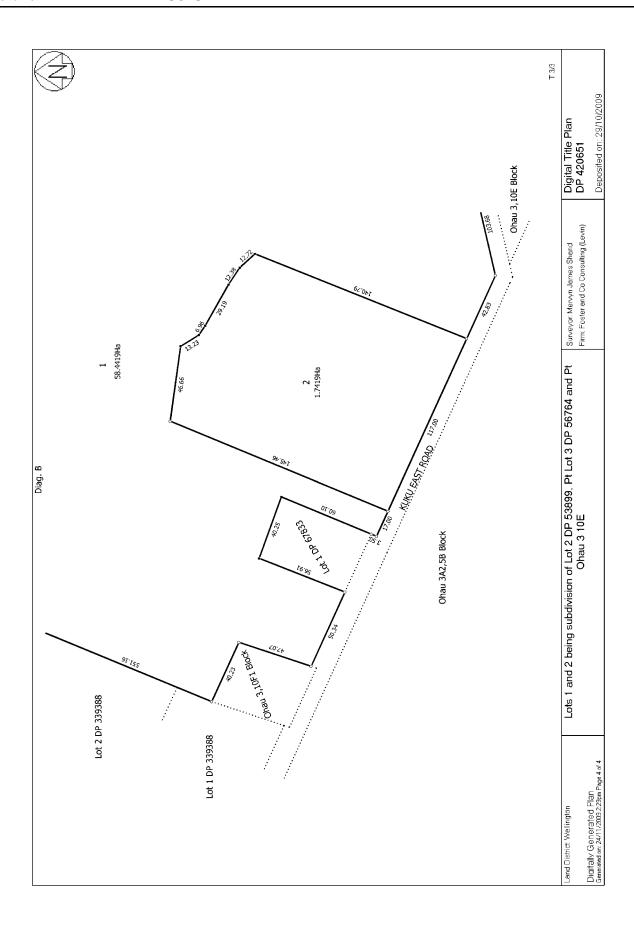
Calvin Hedley Honore, Vicki Elsie Honore and Greg Spicer Trustee Limited

### **Interests**

8521430.3 Mortgage to Bank of New Zealand - 1.7.2010 at 1:37 pm









**Search Copy** 



Identifier 485953

Land Registration District Wellington

Date Issued 05 March 2010

**Prior References** 

WN443/90 WN525/202

**Estate** Fee Simple

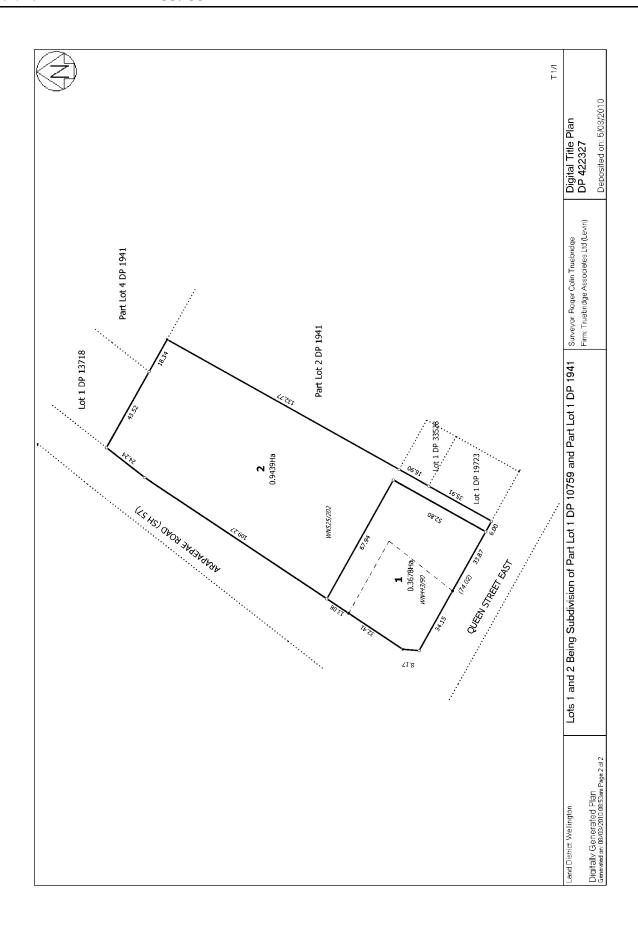
Area 3678 square metres more or less Legal Description Lot 1 Deposited Plan 422327

**Registered Owners** 

Barbara Ann Timms, Michelle Ann Fraser and Marjorie Dawn Law

### **Interests**

A043840 Gazette Notice declaring the adjoining State Highway No. 57 to be a limited access road - 24.6.1974 at 9.30 am 8275642.2 Consent Notice pursuant to Section 221 Resource Management Act 1991 - 5.3.2010 at 9:10 am 8275642.4 Notice pursuant to Section 93 Transit New Zealand Act 1989 (affects DP 422327) - 5.3.2010 at 9:10 am





**Search Copy** 



Identifier 485954

Land Registration District Wellington

Date Issued 05 March 2010

**Prior References** WN525/202

**Estate** Fee Simple

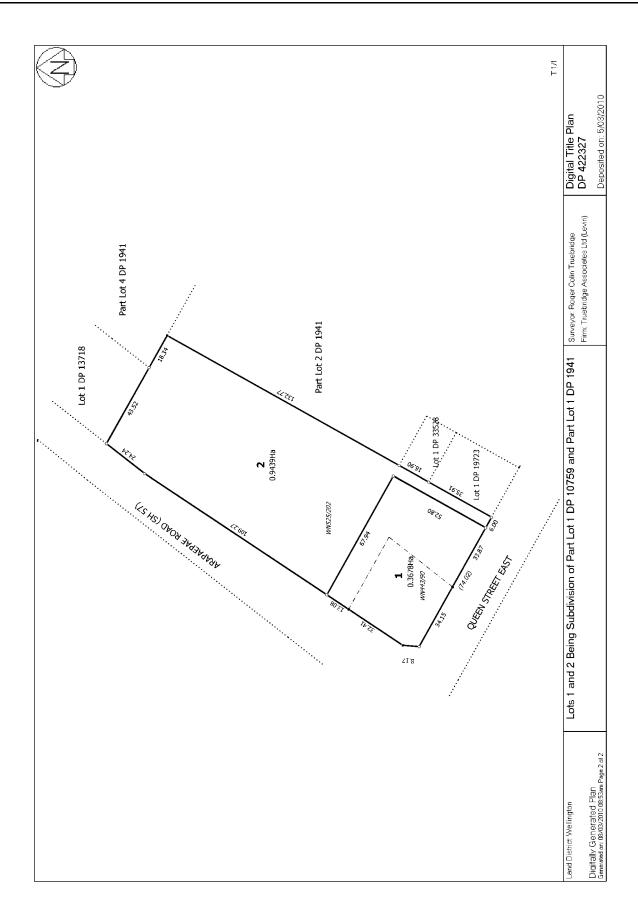
Area 9439 square metres more or less
Legal Description Lot 2 Deposited Plan 422327

**Registered Owners** 

Barbara Ann Timms, Michelle Ann Fraser and Marjorie Dawn Law

### **Interests**

A043840 Gazette Notice declaring the adjoining State Highway No. 57 to be a limited access road - 24.6.1974 at 9.30 am 8275642.4 Notice pursuant to Section 93 Transit New Zealand Act 1989 (affects DP 422327) - 5.3.2010 at 9:10 am









Identifier 496956

Land Registration District Wellington

Date Issued 26 November 2009

**Prior References** WN37B/863

**Estate** Fee Simple

Area 2.7390 hectares more or less

Legal Description Lot 2 Deposited Plan 424758

Purpose For use in connection with a road

**Registered Owners**Her Majesty the Queen

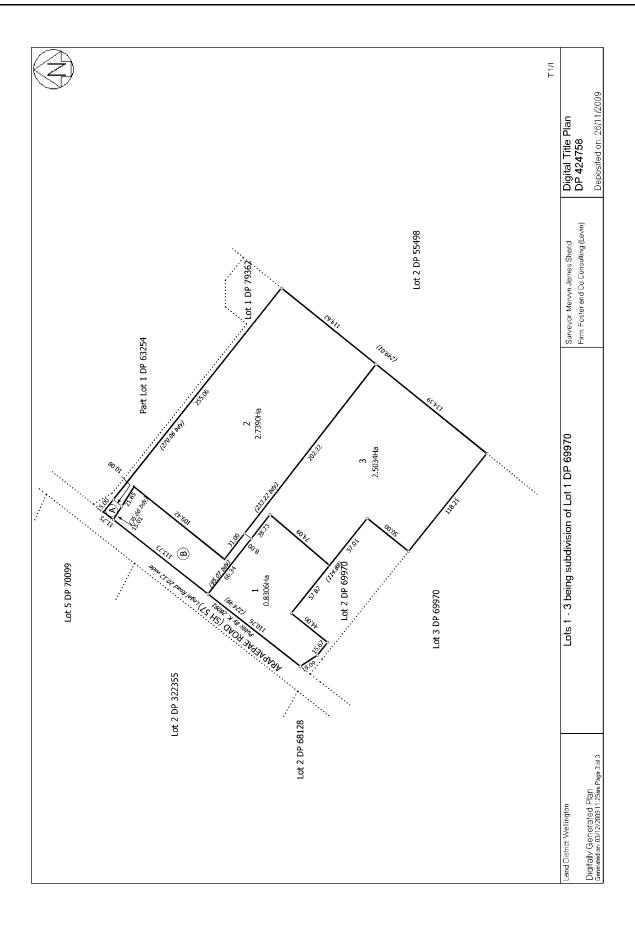
### **Interests**

B250753.1 Gazette Notice declaring State Highway No 57 to be a limited access road - 26.8.1992 at 9.26 am 8357066.3 Consent Notice pursuant to Section 221 Resource Management Act 1991 - 26.11.2009 at 3:17 pm

Subject to a right of way, right to convey electricity and a right to convey telecommunications and computer media over part marked A on DP 424758 created by Easement Instrument 8357066.6 - 26.11.2009 at 3:17 pm

Appurtenant hereto is a right to convey electricity and a right to convey telecommunications and computer media created by Easement Instrument 8357066.6 - 26.11.2009 at 3:17 pm

Some of the easements created by Easement Instrument 8357066.6 are subject to Section 243 (a) Resource Management Act 1991









Identifier 496957

Land Registration District Wellington

Date Issued 26 November 2009

**Prior References** WN37B/863

**Estate** Fee Simple

Area 2.5034 hectares more or less
Legal Description Lot 3 Deposited Plan 424758

**Registered Owners** 

Alan Archer and Linda Archer

#### **Interests**

B250753.1 Gazette Notice declaring State Highway No 57 to be a limited access road - 26.8.1992 at 9.26 am

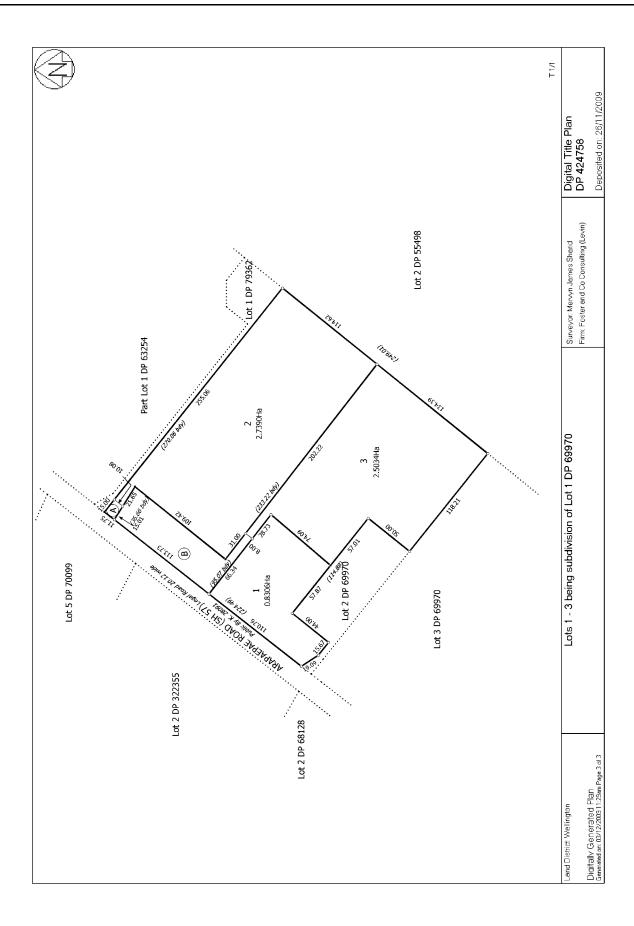
5953285.2 Mortgage to The National Bank of New Zealand Limited - 1.4.2004 at 9:00 am

8357066.3 Consent Notice pursuant to Section 221 Resource Management Act 1991 - 26.11.2009 at 3:17 pm

Subject to a right of way, right to convey electricity and a right to convey telecommunications and computer media over part marked B on DP 424758 created by Easement Instrument 8357066.6 - 26.11.2009 at 3:17 pm

Appurtenant hereto is a right of way, right to convey electricity and a right to convey telecommunications and computer media created by Easement Instrument 8357066.6 - 26.11.2009 at 3:17 pm

Some of the easements created by Easement Instrument 8357066.6 are subject to Section 243 (a) Resource Management Act 1991









Identifier 512963

Land Registration District Wellington

Date Issued 07 July 2010

**Prior References** 

442267 442268

**Estate** Fee Simple

Area 7.3636 hectares more or less
Legal Description Lot 2 Deposited Plan 428802

**Registered Owners** 

Ronald William Horn and Jennifer Ann Horn

#### **Interests**

Appurtenant hereto are water rights granted by Transfer 356038 (affects part formerly CT WN591/181)

Subject to the reservation as to Coal gold and silver as set out in No. 516880

Appurtenant hereto are water rights as specified in Easement Certificate 261724.1 - 15.9.1978 at 12.08 pm

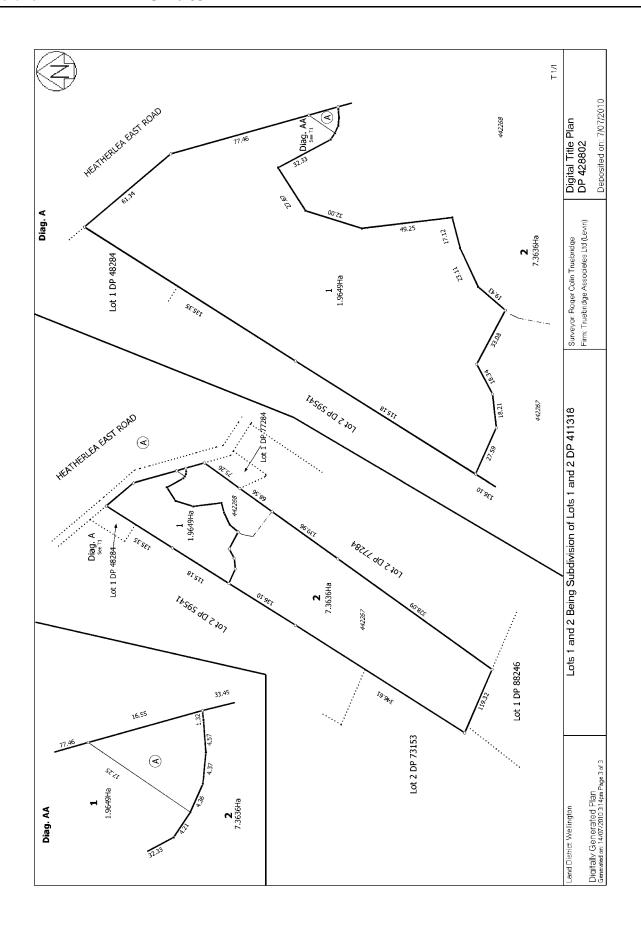
Appurtenant hereto are water rights as specified in Easement Certificate 261724.2 - 15.9.1978 at 12.08 pm

571766.2 Mortgage to Bank of New Zealand - 27.7.1983 at 10.30 am

8360319.2 Consent Notice pursuant to Section 221 Resource Management Act 1991 - 1.12.2009 at 9:48 am (affects part formerly CT 442268)

Appurtenant to part herein formerly CT 442268 is a right of way created by Easement Instrument 8360319.4 - 1.12.2009 at 9:48 am

The easements created by Easement Instrument 8360319.4 are subject to Section 243 (a) Resource Management Act 1991 8537519.2 Consent Notice pursuant to Section 221 Resource Management Act 1991 - 7.7.2010 at 1:52 pm









Identifier 527526

Land Registration District Wellington

Date Issued 05 April 2011

**Prior References** 

202584

**Estate** Fee Simple

Area 1.5752 hectares more or less
Legal Description Lot 1 Deposited Plan 433505

**Registered Owners** 

Gary John Williams and Emily Beatrice Williams

#### **Interests**

516880 Subject to reservations as to coal, gold and silver

Appurtenant hereto is a right of way specified in Easement Certificate 582605.2 - 20.9.1983 at 1.37 pm

Appurtenant hereto is a right to supply water created by Easement Instrument 5749432.1 - 2.10.2003 at 9:00 am

6612725.6 Consent Notice pursuant to Section 221 Resource Management Act 1991 - 17.10.2005 at 9:00 am

6612725.7 Consent Notice pursuant to Section 221 Resource Management Act 1991 - 17.10.2005 at 9:00 am

6612725.8 Consent Notice pursuant to Section 221 Resource Management Act 1991 - 17.10.2005 at 9:00 am

6612725.9 Consent Notice pursuant to Section 221 Resource Management Act 1991 - 17.10.2005 at 9:00 am

6612725.10 Consent Notice pursuant to Section 221 Resource Management Act 1991 - 17.10.2005 at 9:00 am

6612725.14 Consent Notice pursuant to Section 221 Resource Management Act 1991 - 17.10.2005 at 9:00 am

Appurtenant hereto is a right of way and right to convey water, electricity and telecommunications created by Easement Instrument 6612725.19 - 17.10.2005 at 9:00 am

The easements created by Easement Instrument 6612725.19 are subject to Section 243 (a) Resource Management Act 1991

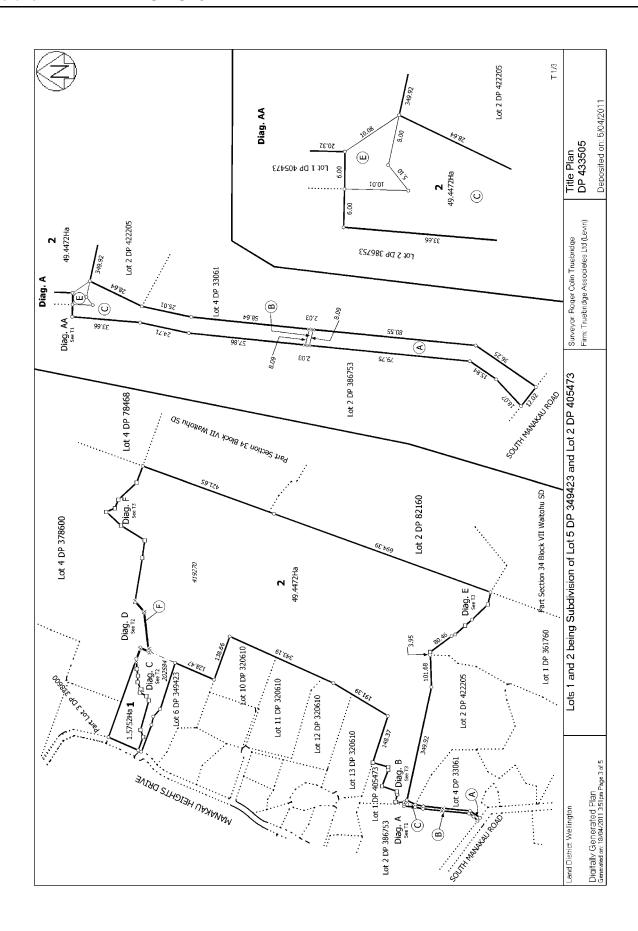
Appurtenant hereto is a right to supply water created by Easement Instrument 6612725.20 - 17.10.2005 at 9:00 am

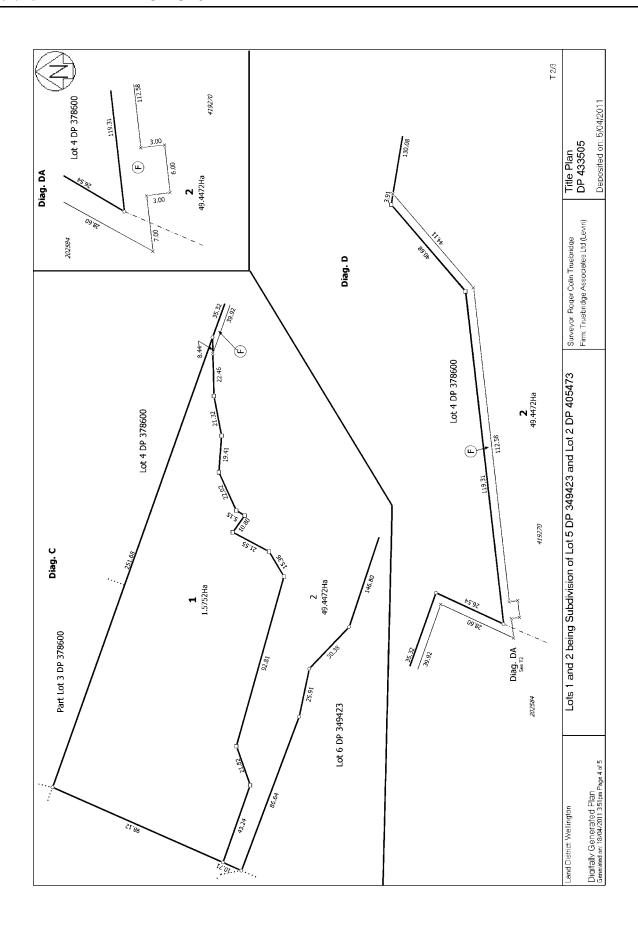
Land Covenant in Easement Instrument 6612725.21 - 17.10.2005 at 9:00 am

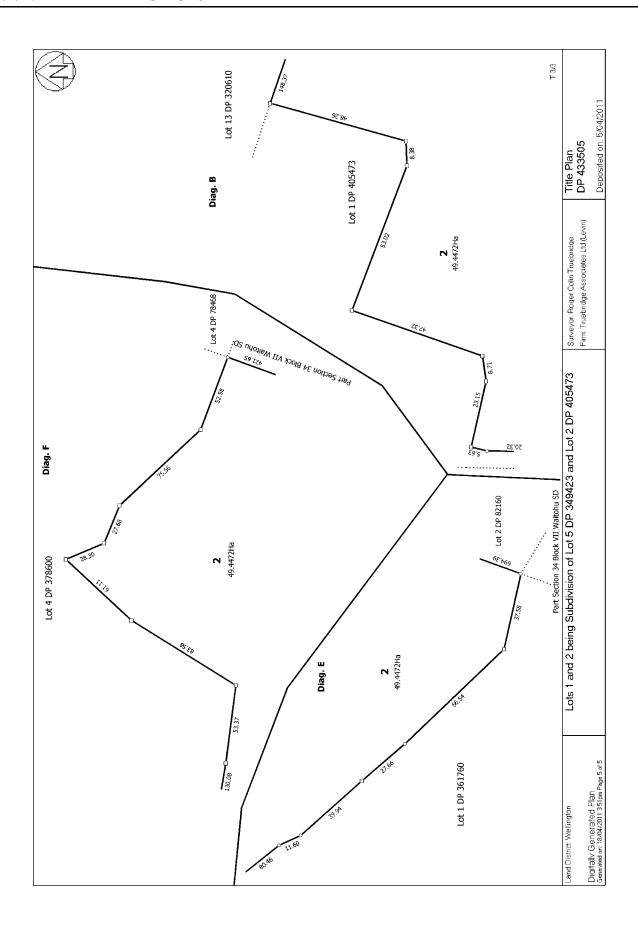
Land Covenant in Easement Instrument 6612725.22 - 17.10.2005 at 9:00 am

8695451.2 Consent Notice pursuant to Section 221 Resource Management Act 1991 - 5.4.2011 at 11:57 am

Appurtenant hereto is a water supply easement created by Easement Instrument 8695451.5 - 5.4.2011 at 11:57 am













Identifier 535003

Land Registration District Wellington

Date Issued 24 October 2013

**Prior References** 

17791

**Estate** Fee Simple

Area 13.4480 hectares more or less
Legal Description Lot 1 Deposited Plan 436230

Registered Owners
Kenneth Henry Rowland

#### **Interests**

806665 Gazette Notice declaring portion of the adjoining State Highway No 1 (Awapuni - Bluff) to be a limited access road - 18.11.1989 at 1.31 pm

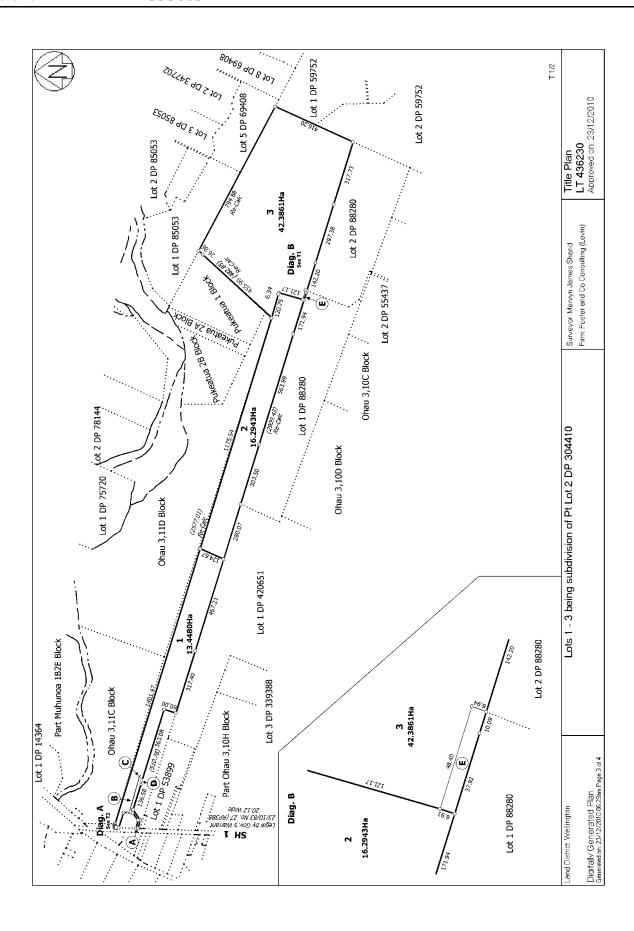
Appurtenant hereto is a Roadway right created by Court Order 391881.1 - 11.5.1981 at 2.50 pm

5407962.4 Consent Notice pursuant to Section 221 Resource Management Act 1991 - 19.11.2002 at 1:11 pm

Subject to a right of way over part marked A and a right to supply water over parts marked B, C & D all on DP 436230 created by Easement Instrument 5407962.6 - 19.11.2002 at 1:11 pm

Appurtenant hereto is a right to transmit electricity created by Easement Instrument 5407962.6 - 19.11.2002 at 1:11 pm The easements created by Easement Instrument 5407962.6 are subject to Section 243 (a) Resource Management Act 1991 8621302.1 Mortgage to ANZ National Bank Limited - 29.10.2010 at 9:29 am

8909881.2 Consent Notice pursuant to Section 221 Resource Management Act 1991 - 24.10.2013 at 12:23 pm









Identifier 540593

Land Registration District Wellington

Date Issued 31 January 2011

**Prior References** 

WN55D/536 WN55D/537

**Estate** Fee Simple

Area 8.0564 hectares more or less
Legal Description Lot 1 Deposited Plan 438115

**Registered Owners** 

Robin Francis Wildbore, Lisa Jane Wildbore and Todd Whitehouse Trustees Limited

#### **Interests**

Subject to a right of way and a right to convey electric power, telephone communications and water over part marked A on DP 438115 specified in Easement Certificate B783778.4 - 17.5.2000 at 11.20 am

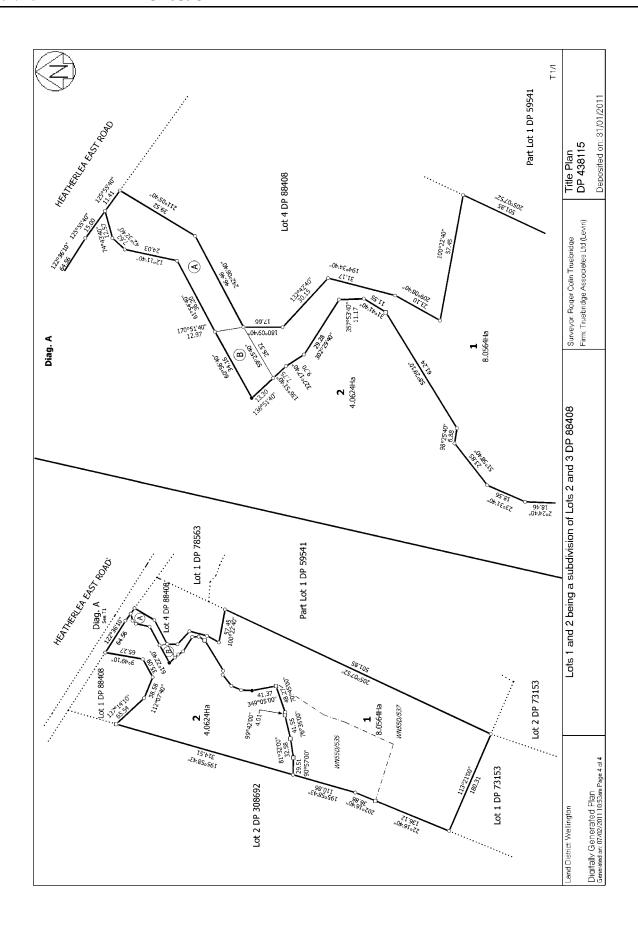
Appurtenant to part formerly Lot 2 DP 88408 is a right of way and a right to convey electric power, telephone communications snd water specified in Easement Certificate B783778.4 - 17.5.2000 at 11.20 am

The easements specified in Easement Certificate B783778.4 are subject to Section 243 (a) Resource Management Act 1991 Fencing Covenant in Transfer 8652585.1 - 31.1.2011 at 11:47 am

8652585.3 Consent Notice pursuant to Section 221 Resource Management Act 1991 - 31.1.2011 at 11:47 am

Subject to a right of way over part marked B on DP 438115 created by Easement Instrument 8652585.5 - 31.1.2011 at 11:47 am

The easements created by Easement Instrument 8652585.5 are subject to Section 243 (a) Resource Management Act 1991 8694714.2 Mortgage to Bank of New Zealand - 14.2.2011 at 9:27 am









Identifier 541873

Land Registration District Wellington

Date Issued 17 March 2011

**Prior References** WN37A/228

**Estate** Fee Simple

Area 3.3716 hectares more or less

Legal Description Lot 2 Deposited Plan 438605

Purpose for use in connection with a road

Registered Owners
Her Majesty The Queen

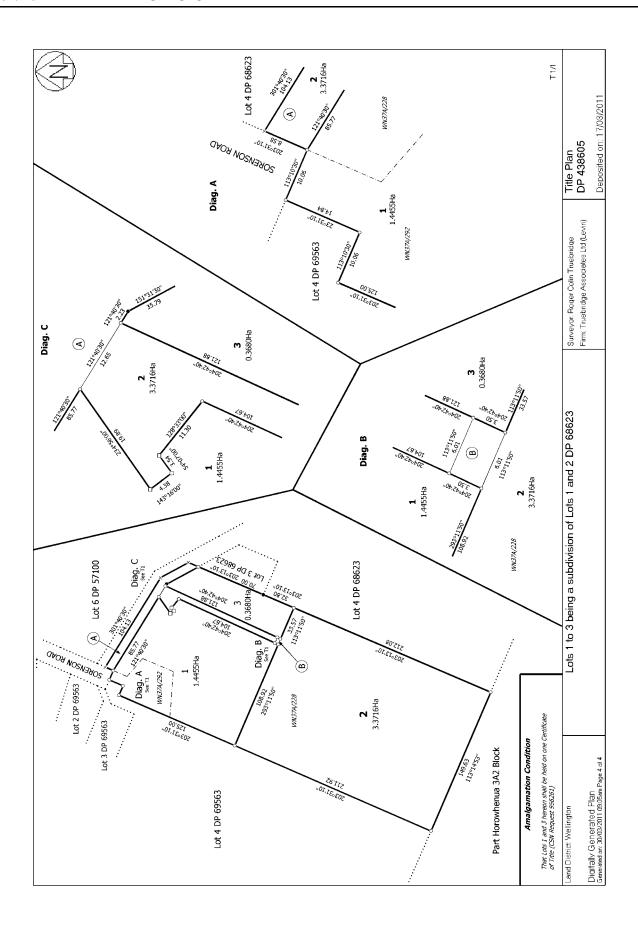
### **Interests**

Subject to Section 59 Land Act 1948

Appurtenant hereto is a right of way specified in Easement Certificate B093647.7 - 10.7.1990 at 2.13 pm Subject to a right of way over part marked A on DP 438605 specified in Easement Certificate B093647.7 - 10.7.1990 at 2.13 pm

The easements specified in Easement Certificate B093647.7 are subject to Section 309 (1) (a) Local Government Act 1974 Subject to a right of way over part marked B on DP 438605 created by Easement Instrument 8714658.6 - 17.3.2011 at 10:52 am

The easements created by Easement Instrument 8714658.6 are subject to Section 243 (a) Resource Management Act 1991





**Search Copy** 



Identifier 556964

Land Registration District Wellington

Date Issued 23 June 2011

**Prior References** WN295/220

**Estate** Fee Simple

Area 3.6590 hectares more or less
Legal Description Lot 1 Deposited Plan 89766

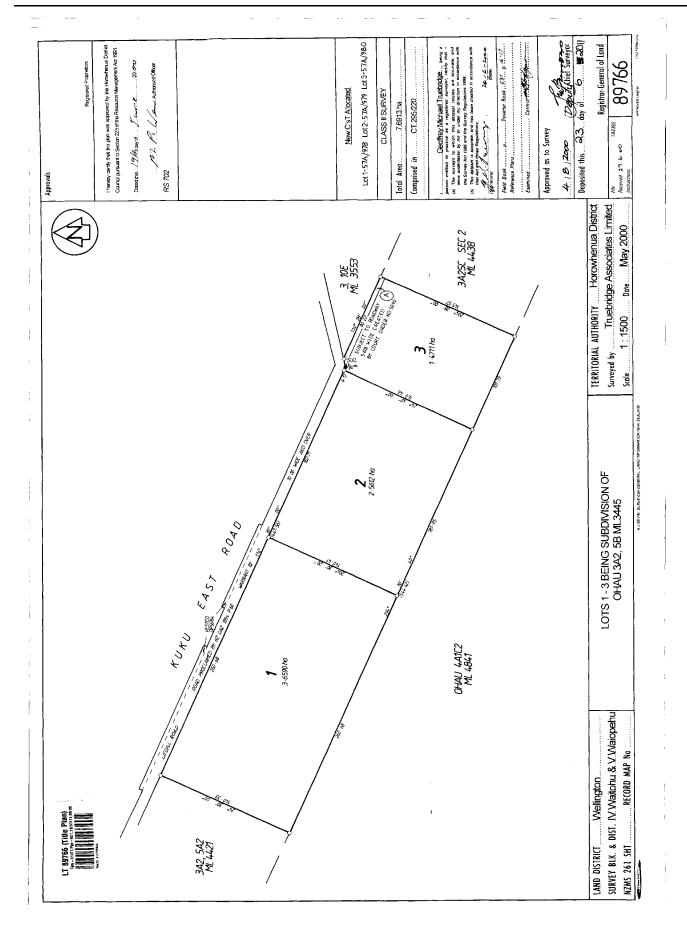
**Registered Owners** 

Margaret Jensine Gibbs as to a 1/3 share Christine Jane Wallis as to a 1/3 share

Bruce Anton Jepsen as to a 1/3 share as Executor

### Interests

8790487.3 Consent Notice pursuant to Section 221 Resource Management Act 1991 - 23.6.2011 at 2:25 pm









Identifier 556965

Land Registration District Wellington

Date Issued 23 June 2011

**Prior References** WN295/220

**Estate** Fee Simple

Area 2.5612 hectares more or less
Legal Description Lot 2 Deposited Plan 89766


**Registered Owners** 

Margaret Jensine Gibbs as to a 1/3 share Christine Jane Wallis as to a 1/3 share

Bruce Anton Jepsen as to a 1/3 share as Executor

### **Interests**

8790487.3 Consent Notice pursuant to Section 221 Resource Management Act 1991 - 23.6.2011 at 2:25 pm









Identifier 583536

Land Registration District Wellington

Date Issued 01 August 2012

**Prior References** 

60504

**Estate** Fee Simple

Area 3.3432 hectares more or less
Legal Description Lot 1 Deposited Plan 454344

**Registered Owners** 

Douglas John Kirkby Peace and Julie Dianne Whitehead

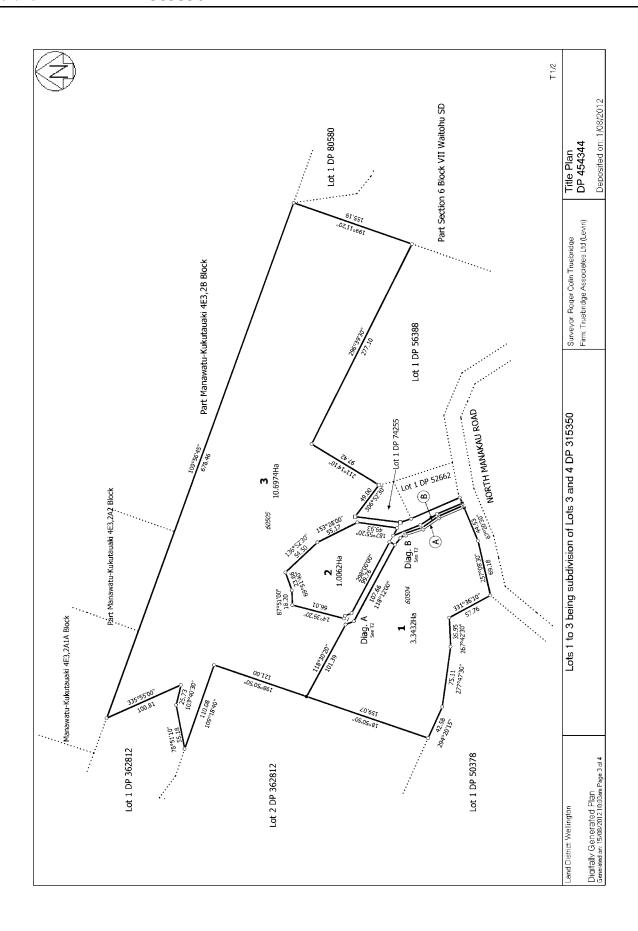
### **Interests**

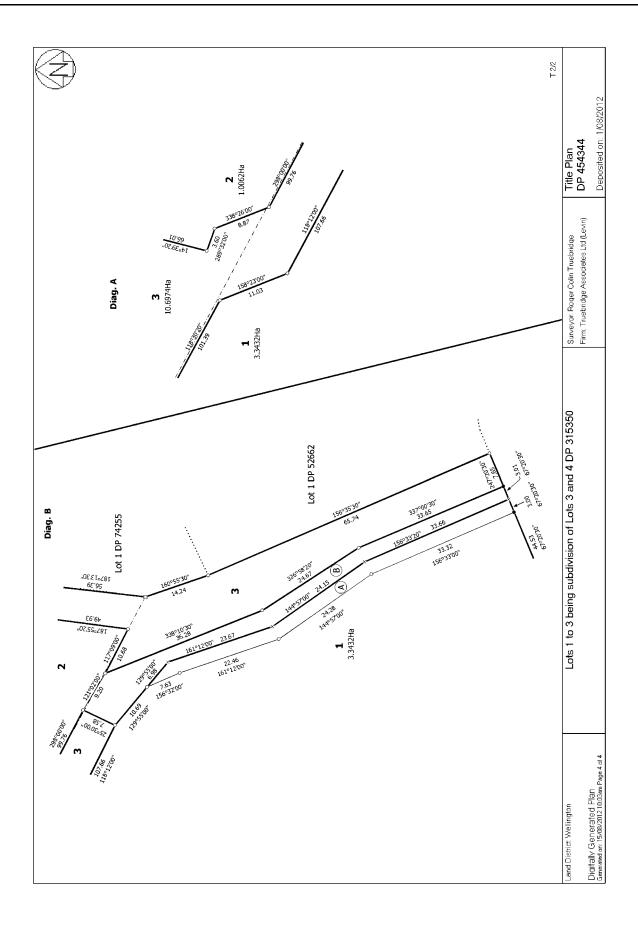
Subject to the reservations as to coal, gold and silver as set out in No. 516880

Subject to a right of way, telecommunications, electricity, water supply and drainage easement over part marked A on DP 454344 created by Easement Instrument 9139736.6 - 1.8.2012 at 10:01 am

Appurtenant hereto is a right of way, telecommunications, electricity, water supply and drainage easement created by Easement Instrument 9139736.6 - 1.8.2012 at 10:01 am

The easements created by Easement Instrument 9139736.6 are subject to Section 243 (a) Resource Management Act 1991 9621849.2 Mortgage to (now) Kiwibank Limited - 21.1.2014 at 10:28 am











Identifier 583538

Land Registration District Wellington

Date Issued 01 August 2012

**Prior References** 

60504 60505

**Estate** Fee Simple

Area 10.6974 hectares more or less
Legal Description Lot 3 Deposited Plan 454344
Purpose Use in connection with a road

Registered Owners
Her Majesty The Queen

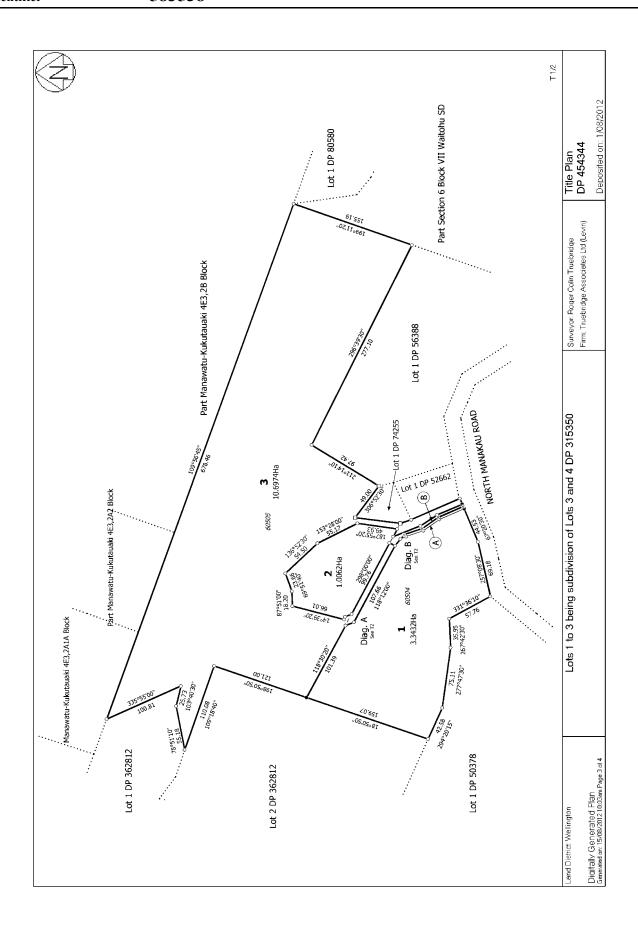
### **Interests**

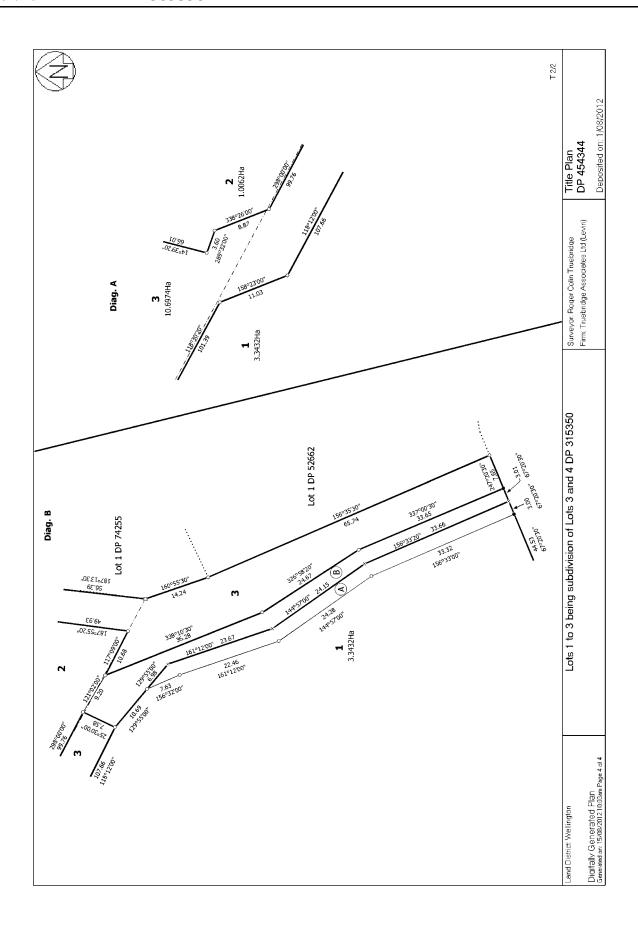
Subject to the reservations as to coal, gold and silver as set out in No. 516880

9139736.4 Consent Notice pursuant to Section 221 Resource Management Act 1991 - 1.8.2012 at 10:01 am

Appurtenant hereto is a right of way, telecommunications, electricity, water supply and drainage easement created by Easement Instrument 9139736.6 - 1.8.2012 at 10:01 am

The easements created by Easement Instrument 9139736.6 are subject to Section 243 (a) Resource Management Act 1991 11884624.1 Compensation Certificate pursuant to Section 19 Public Works Act 1981 by Her Majesty the Queen - 6.10.2020 at 10:15 am











Identifier 616938

Land Registration District Wellington

Date Issued 15 May 2014

**Prior References** WN38C/465

**Estate** Fee Simple

Area 1.3971 hectares more or less
Legal Description Lot 2 Deposited Plan 464458

**Registered Owners** 

The All Natural Food Company Limited

#### **Interests**

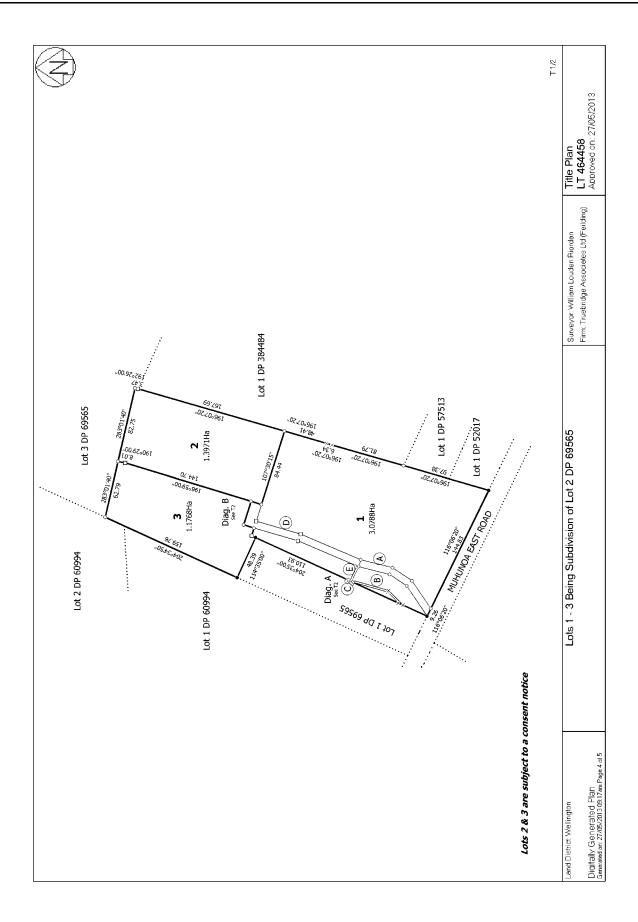
Appurtenant hereto is a right to convey electricity and right to supply and convey water created by Easement Instrument 8751747.1 - 29.4.2011 at 11:07 am

9387888.1 Mortgage to ASB Bank Limited - 3.5.2013 at 2:38 pm

9727787.2 Consent Notice pursuant to Section 221 Resource Management Act 1991 - 15.5.2014 at 2:53 pm

Appurtenant hereto are rights of way, rights to convey electricity, telecommunications and computer media and a right to supply water created by Easement Instrument 9727787.4 - 15.5.2014 at 2:53 pm

The easements created by Easement Instrument 9727787.4 are subject to Section 243 (a) Resource Management Act 1991









Identifier 616939

Land Registration District Wellington

Date Issued 15 May 2014

**Prior References** WN38C/465

**Estate** Fee Simple

Area 1.1768 hectares more or less
Legal Description Lot 3 Deposited Plan 464458

**Registered Owners** 

The All Natural Food Company Limited

#### **Interests**


Appurtenant hereto is a right to convey electricity and right to supply and convey water created by Easement Instrument 8751747.1 - 29.4.2011 at 11:07 am

9387888.1 Mortgage to ASB Bank Limited - 3.5.2013 at 2:38 pm

9727787.2 Consent Notice pursuant to Section 221 Resource Management Act 1991 - 15.5.2014 at 2:53 pm

Appurtenant hereto are rights of way, rights to convey electricity, telecommunications and computer media and a right to supply water created by Easement Instrument 9727787.4 - 15.5.2014 at 2:53 pm

The easements created by Easement Instrument 9727787.4 are subject to Section 243 (a) Resource Management Act 1991









Identifier 643026

Land Registration District Wellington

Date Issued 26 January 2017

**Prior References** 

420531

**Estate** Fee Simple

Area 7753 square metres more or less

Legal Description Lot 1 Deposited Plan 472237

Purpose Use in connection with a road

**Registered Owners**Her Majesty the Queen

### **Interests**

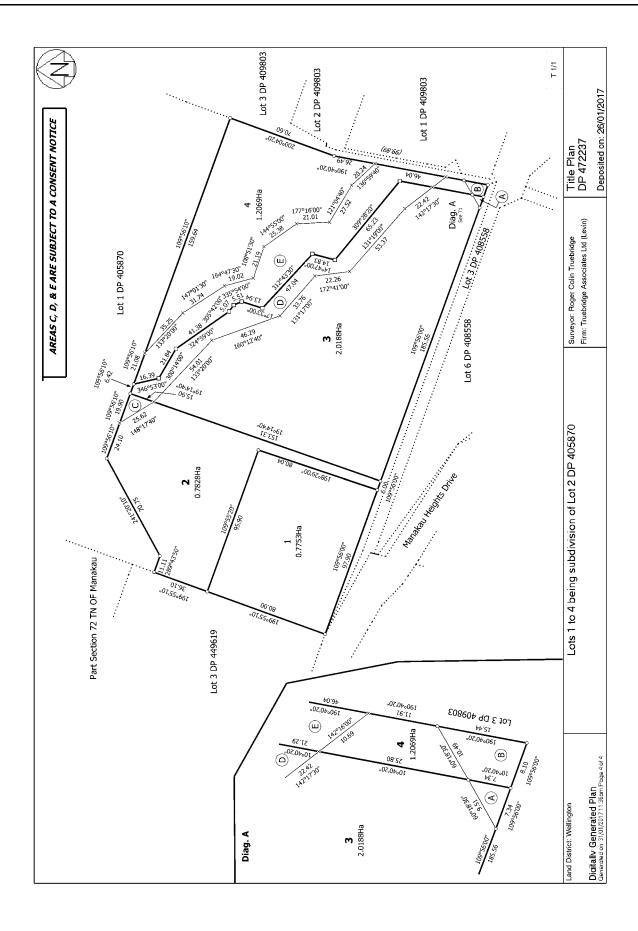
Subject to the reservation as to coal, gold and silver set out in 516880 - 15.1.1962 at 2:25 pm

Appurtenant hereto is a right of way, right to convey water, electricity, gas, telecommunications and right to drain water and sewage created by Easement Instrument 8699465.6 - 8.4.2011 at 11:56 am

The easements created by Easement Instrument 8699465.6 are subject to Section 243 (a) Resource Management Act 1991 8731215.2 Consent Notice pursuant to Section 221 Resource Management Act 1991 - 22.8.2011 at 3:12 pm

Appurtenant hereto is a right of way, right to convey electricity, telecommunications, water, gas and a right to drain water and sewage created by Easement Instrument 8738208.4 - 22.8.2011 at 3:16 pm

10681354.1 Consent Notice pursuant to Section 221 Resource Management Act 1991 - 26.1.2017 at 10:36 am









Identifier 643027

Land Registration District Wellington

Date Issued 26 January 2017

**Prior References** 

420531

**Estate** Fee Simple

Area 7828 square metres more or less

Legal Description Lot 2 Deposited Plan 472237

Purpose Use in connection with a road

**Registered Owners**Her Majesty the Queen

### **Interests**

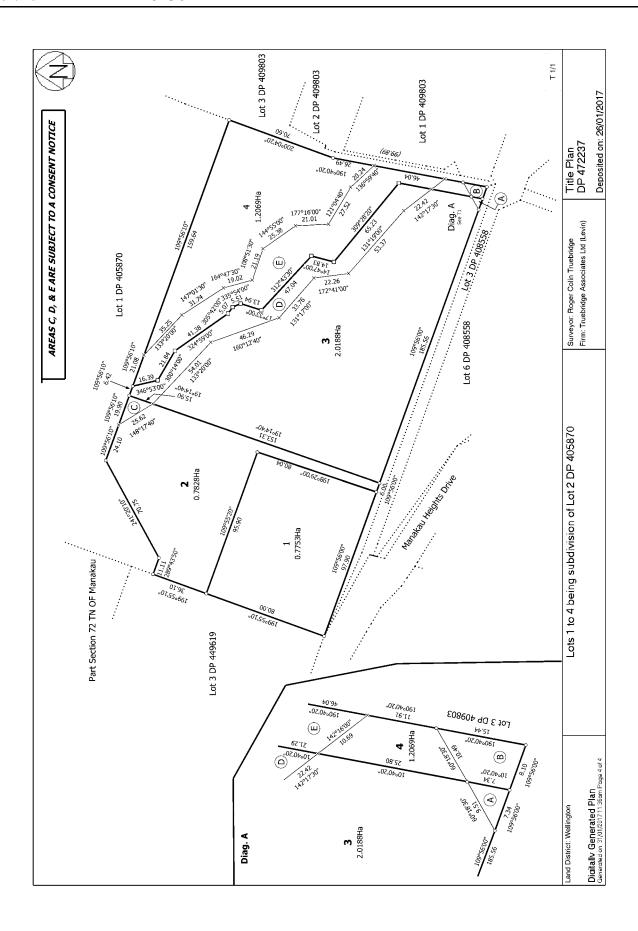
Subject to the reservation as to coal, gold and silver set out in 516880 - 15.1.1962 at 2:25 pm

Appurtenant hereto is a right of way, right to convey water, electricity, gas, telecommunications and right to drain water and sewage created by Easement Instrument 8699465.6 - 8.4.2011 at 11:56 am

The easements created by Easement Instrument 8699465.6 are subject to Section 243 (a) Resource Management Act 1991 8731215.2 Consent Notice pursuant to Section 221 Resource Management Act 1991 - 22.8.2011 at 3:12 pm

Appurtenant hereto is a right of way, right to convey electricity, telecommunications, water, gas and a right to drain water and sewage created by Easement Instrument 8738208.4 - 22.8.2011 at 3:16 pm

10681354.1 Consent Notice pursuant to Section 221 Resource Management Act 1991 - 26.1.2017 at 10:36 am









Identifier 643028

Land Registration District Wellington

Date Issued 26 January 2017

**Prior References** 

420531

**Estate** Fee Simple

Area 2.0188 hectares more or less

Legal Description Lot 3 Deposited Plan 472237

Purpose Use in connection with a road

**Registered Owners**Her Majesty the Queen

### **Interests**

Subject to the reservation as to coal, gold and silver set out in 516880 - 15.1.1962 at 2:25 pm

Appurtenant hereto is a right of way, right to convey water, electricity, gas, telecommunications and right to drain water and sewage created by Easement Instrument 8699465.6 - 8.4.2011 at 11:56 am

The easements created by Easement Instrument 8699465.6 are subject to Section 243 (a) Resource Management Act 1991 8731215.2 Consent Notice pursuant to Section 221 Resource Management Act 1991 - 22.8.2011 at 3:12 pm

Subject to a right of way over part marked A on DP 472237 created by Easement Instrument 8731215.8 - 22.8.2011 at 3:12 pm

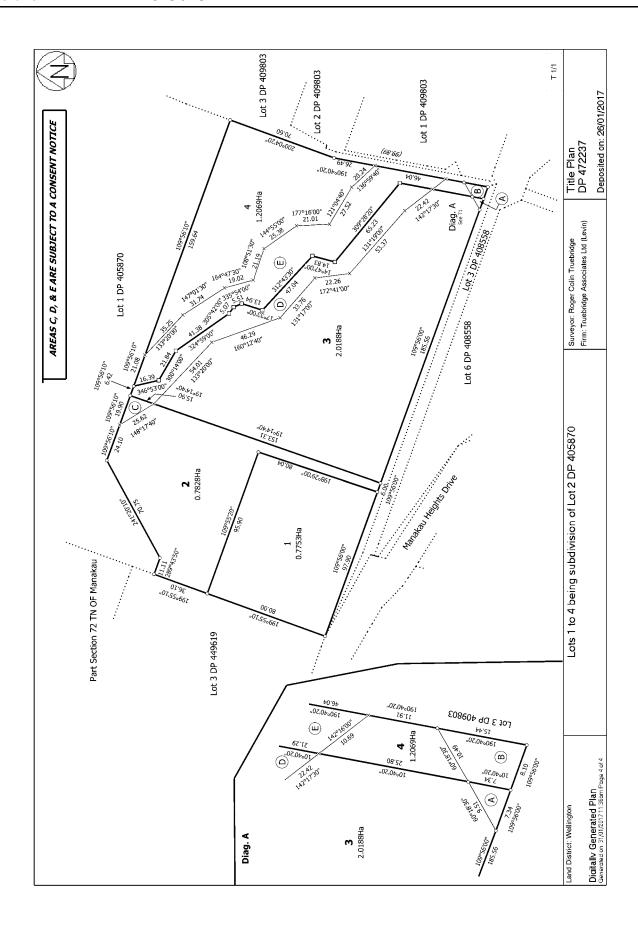
The easements created by Easement Instrument 8731215.8 are subject to Section 243 (a) Resource Management Act 1991 Subject to a right of way over part marked A on DP 472237 created by Easement Instrument 8731215.9 - 22.8.2011 at 3:12 pm

Appurtenant hereto is a right of way, right to convey electricity, telecommunications, water, gas and a right to drain water and sewage created by Easement Instrument 8738208.4 - 22.8.2011 at 3:16 pm

10681354.1 Consent Notice pursuant to Section 221 Resource Management Act 1991 - 26.1.2017 at 10:36 am

Subject to a right of way over part marked A on DP 472237 created by Easement Instrument 10681354.3 - 26.1.2017 at 10:36 am

The easements created by Easement Instrument 10681354.3 are subject to Section 243 (a) Resource Management Act 1991









Identifier 643029

Land Registration District Wellington

Date Issued 26 January 2017

**Prior References** 

420531

**Estate** Fee Simple

Area 1.2069 hectares more or less
Legal Description Lot 4 Deposited Plan 472237
Purpose Use in connection with a road

**Registered Owners**Her Majesty the Queen

### **Interests**

Subject to the reservation as to coal, gold and silver set out in 516880 - 15.1.1962 at 2:25 pm

Appurtenant hereto is a right of way, right to convey water, electricity, gas, telecommunications and right to drain water and sewage created by Easement Instrument 8699465.6 - 8.4.2011 at 11:56 am

The easements created by Easement Instrument 8699465.6 are subject to Section 243 (a) Resource Management Act 1991 8731215.2 Consent Notice pursuant to Section 221 Resource Management Act 1991 - 22.8.2011 at 3:12 pm

Subject to a right of way over part marked B on DP 472237 created by Easement Instrument 8731215.8 - 22.8.2011 at 3:12 pm

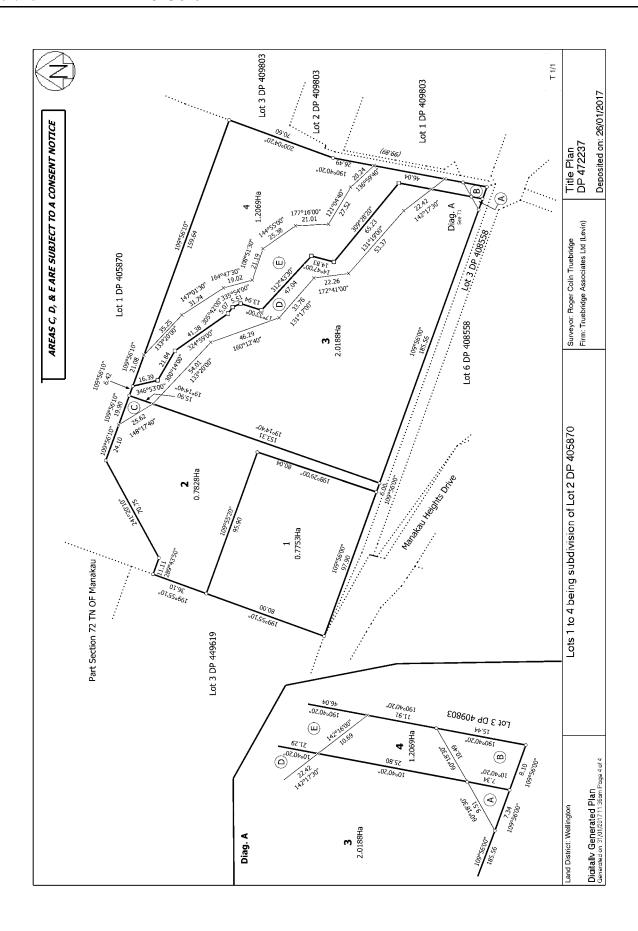
The easements created by Easement Instrument 8731215.8 are subject to Section 243 (a) Resource Management Act 1991 Subject to a right of way over part marked B on DP 472237 created by Easement Instrument 8731215.9 - 22.8.2011 at 3:12 pm

Appurtenant hereto is a right of way, right to convey electricity, telecommunications, water, gas and a right to drain water and sewage created by Easement Instrument 8738208.4 - 22.8.2011 at 3:16 pm

10681354.1 Consent Notice pursuant to Section 221 Resource Management Act 1991 - 26.1.2017 at 10:36 am

Appurtenant hereto is a right of way created by Easement Instrument 10681354.3 - 26.1.2017 at 10:36 am

The easements created by Easement Instrument 10681354.3 are subject to Section 243 (a) Resource Management Act 1991





### **Search Copy**



Identifier 777316

Land Registration District Wellington

Date Issued 05 April 2017

**Prior References** 

382874

**Estate** Fee Simple

Area 1.9759 hectares more or less
Legal Description Lot 1 Deposited Plan 500052

**Registered Owners** 

Ryan William Grindrod and Della Pauline MacPherson

#### **Interests**

Appurtenant to part formerly Ohau 3A2 4A2B Block is a right of way 20 links over part created by or referred to in Partition Order (Maori Land Court) 763500 - 6.11.1968 at 11:43 am

806665 Gazette Notice declaring portion of State Highway No.1 (Awapuni-Bluff) to be a limited access road - 18.11.1969 at 1.31 pm

Appurtenant to part formerly Ohau 3A2 4B4 Block is a private right of way created by Partition Order (Maori Land Court) 714030.2 - 9.9.1985 at 12:00 am

7681524.3 Consent Notice pursuant to Section 221 Resource Management Act 1991 - 17.1.2008 at 9:00 am

Appurtenant hereto is a right of way, right to convey electricity, telecommunications and computer media created by Easement Instrument 7681524.6 - 17.1.2008 at 9:00 am

Subject to a right of way, right to convey electricity, telecommunications and computer media over part marked AA and AB on DP 500052 created by Easement Instrument 7681524.6 - 17.1.2008 at 9:00 am

Some of the easements created by Easement Instrument 7681524.6 are subject to Section 243 (a) Resource Management Act 1991

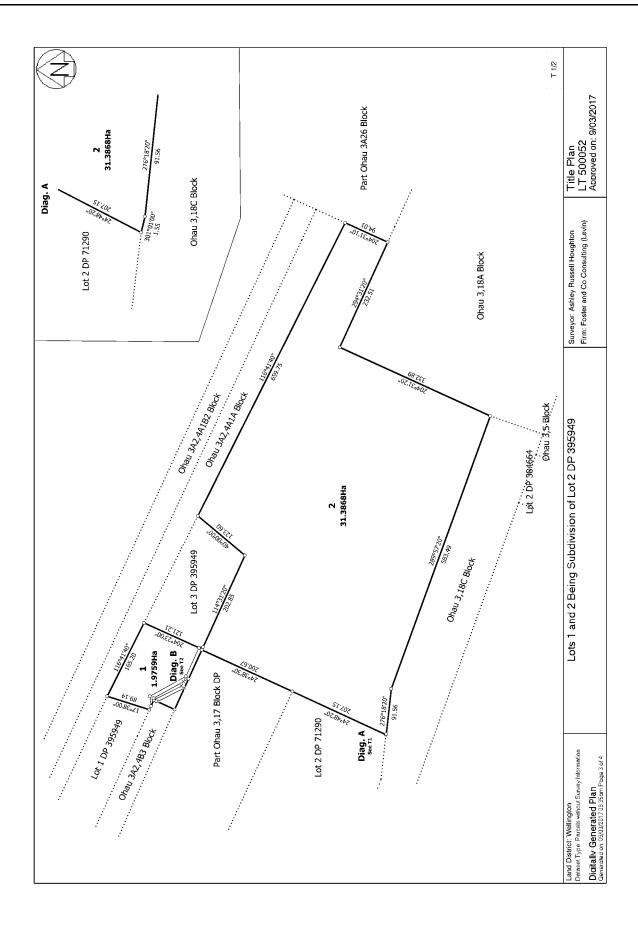
7681524.7 Encumbrance to Helen Margaret Jane - 17.1.2008 at 9:00 am

Subject to a right of way, and a right to convey electricity, telecommunications and computer media over part marked AA and C on DP 500052 created by Easement Instrument 10727102.3 - 5.4.2017 at 11:56 am

The easements created by Easement Instrument 10727102.3 are subject to Section 243 (a) Resource Management Act 1991 Subject to a right (in gross) to convey electricity over part marked AA and C on DP 500052 in favour of Electra Limited created by Easement Instrument 10727102.4 - 5.4.2017 at 11:56 am

Subject to a right (in gross) to convey telecommunications and computer media over part marked AA and C on DP 500052 in favour of Chorus New Zealand Limited created by Easement Instrument 10727102.5 - 5.4.2017 at 11:56 am

The easements created by Easement Instrument 10727102.5 are subject to Section 243 (a) Resource Management Act 1991 12248223.1 Compensation Certificate pursuant to Section 19 Public Works Act 1981 by Her Majesty the Queen - 20.9.2021 at 5:11 pm





### **Search Copy**



Identifier 793067

Land Registration District Wellington

Date Issued 09 March 2018

**Prior References** 

541872 WN37A/672

**Estate** Fee Simple

**Area** 3.5978 hectares more or less

**Legal Description** Lot 1, 3 Deposited Plan 513294 and Lot 3

Deposited Plan 438605

**Purpose** for use in connection with a road

Registered Owners
Her Majesty The Queen

#### **Interests**

Subject to Section 59 Land Act 1948

Appurtenant to part Lot 1 DP 513294 formerly Lot 2 DP 68623 and Lot 3 DP 438605 is a right of way specified in Easement Certificate B093647.7 - 10.7.1990 at 2.13 pm

Appurtenant to part Lot 1 DP 513294 formerly Lot 1 DP 438605 and Lot 3 DP 438605 is a right of way created by Easement Instrument 8714658.6 - 17.3.2011 at 10:52 am

The easements created by Easement Instrument 8714658.6 are subject to Section 243 (a) Resource Management Act 1991 Subject to Section 241(2) and Sections 242(1) and (2) Resource Management Act 1991(see DP 513294)

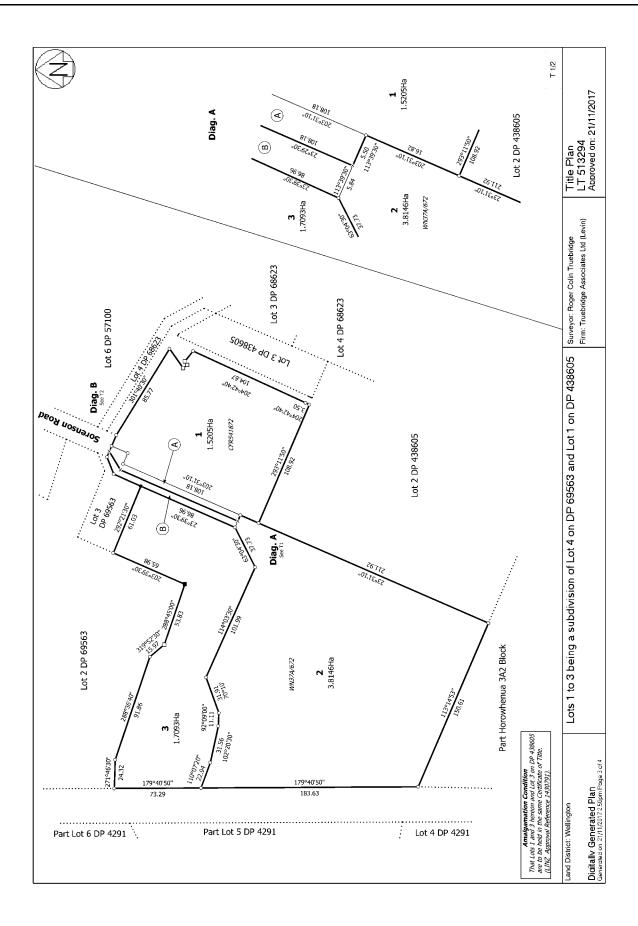
Subject to a right of way, a right to drain water and sewage and a right to convey electricity, telecommunications, computer media, gas and water over Lot 1 DP 513294 marked A on DP 513294 created by Easement Instrument 11023275.4 - 9.3.2018 at 4:00 pm

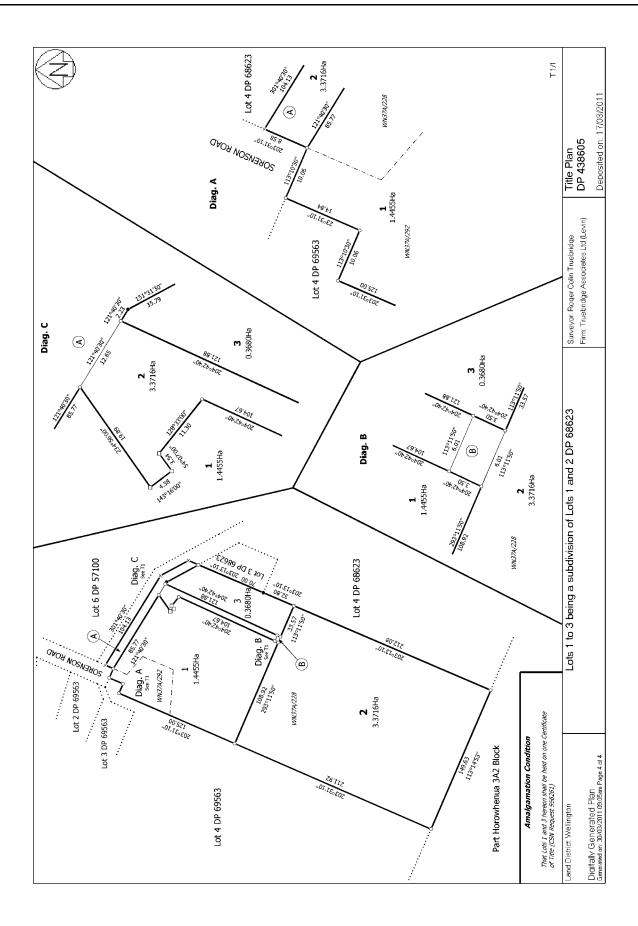
Appurtenant to Lot 3 DP 513294 is a right of way, a right to drain water and sewage and a right to convey electricity, telecommunications, computer media, gas and water created by Easement Instrument 11023275.4 - 9.3.2018 at 4:00 pm

The easements created by Easement Instrument 11023275.4 are subject to Section 243 (a) Resource Management Act 1991

Appurtenant to Lots 1 and 3 DP 513294 is a right of way, a right to drain water and sewage and a right to convey electricity, telecommunications, computer media, gas and water created by Easement Instrument 11023275.5 - 9.3.2018 at 4:00 pm

The easements created by Easement Instrument 11023275.5 are subject to Section 243 (a) Resource Management Act 1991











Identifier 793068

Land Registration District Wellington

Date Issued 09 March 2018

**Prior References** WN37A/672

**Estate** Fee Simple

Area 3.8146 hectares more or less

Legal Description Lot 2 Deposited Plan 513294

Purpose for use in connection with a road


Registered Owners
Her Majesty The Queen

### **Interests**

Subject to Section 206 Land Act 1924

Appurtenant hereto is a right of way, a right to drain water and sewage and a right to convey electricity, telecommunications, computer media, gas and water created by Easement Instrument 11023275.4 - 9.3.2018 at 4:00 pm The easements created by Easement Instrument 11023275.4 are subject to Section 243 (a) Resource Management Act 1991 Subject to a right of way, a right to drain water and sewage and a right to convey electricity, telecommunications, computer media, gas and water over part marked B on DP 513294 created by Easement Instrument 11023275.5 - 9.3.2018 at 4:00 pm

The easements created by Easement Instrument 11023275.5 are subject to Section 243 (a) Resource Management Act 1991









Identifier 799611

Land Registration District Wellington

Date Issued 01 May 2018

**Prior References** WN173/189

**Estate** Fee Simple

Area 3.4607 hectares more or less
Legal Description Lot 1 Deposited Plan 514857

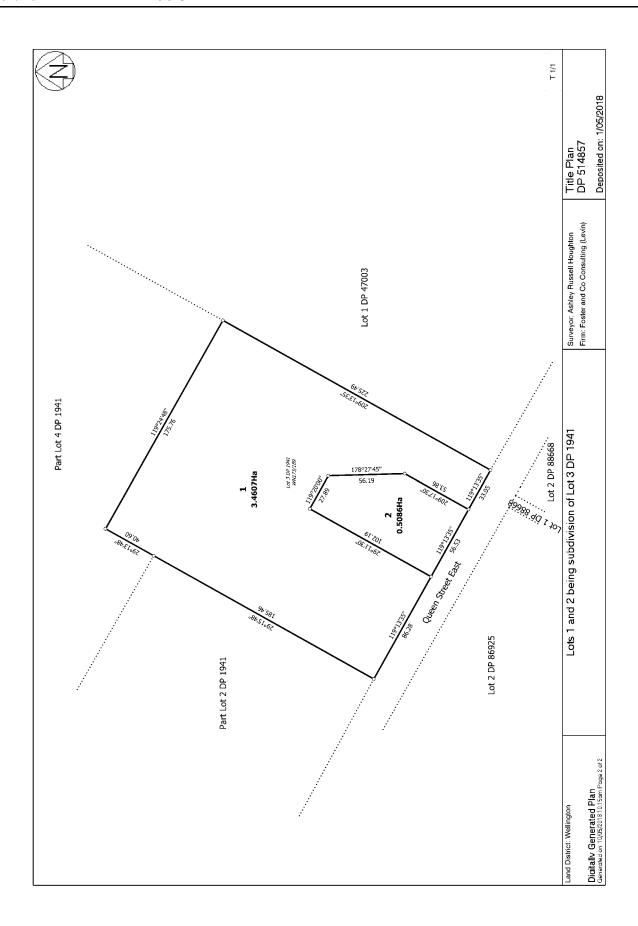
**Registered Owners** 

Christopher Grant Bly and Jocasta Delle Bly

#### **Interests**

11099923.1 Consent Notice pursuant to Section 221 Resource Management Act 1991 - 1.5.2018 at 2:31 pm

11760358.1 Mortgage to ANZ Bank New Zealand Limited - 4.6.2020 at 8:40 am





**Search Copy** 



Identifier 799612

Land Registration District Wellington

Date Issued 01 May 2018

**Prior References** WN173/189

**Estate** Fee Simple

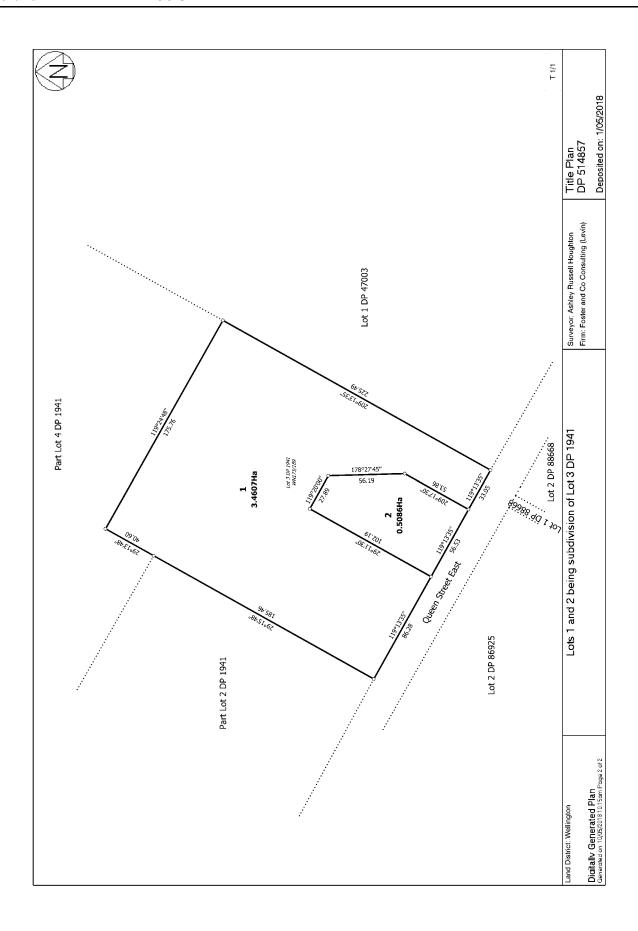
Area 5086 square metres more or less Legal Description Lot 2 Deposited Plan 514857

**Registered Owners** 

Christopher Grant Bly and Jocasta Delle Bly

#### **Interests**

9825124.2 Mortgage to ANZ Bank New Zealand Limited - 12.9.2014 at 12:01 pm









Identifier 888014

Land Registration District Wellington

Date Issued 18 October 2019

**Prior References** 

384996

**Estate** Fee Simple

Area 6.7889 hectares more or less

Legal Description Lot 1 Deposited Plan 535861

Purpose for use in connection with a road

**Registered Owners**Her Majesty the Queen

### **Interests**

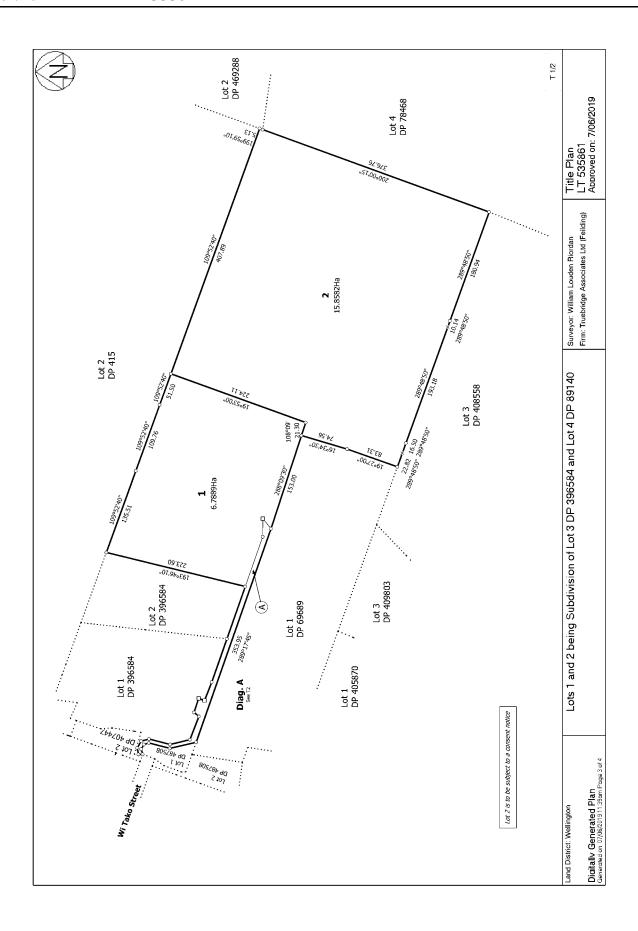
516880 Subject to reservations as to coal, gold and silver - 21.7.2000 at 3.11 pm

Appurtenant hereto are rights of way specified in Easement Certificate B794007.7 - 21.7.2000 at 3.11 pm

The easements specified in Easement Certificate B794007.7 are subject to Section 243(a) Resource Management Act 1991 Subject to a right of way over part marked A on DP 535861 specified in Easement Certificate B794007.7 - 21.7.2000 at 3.11 pm

Subject to a right of way marked A on DP 535861 created by Transfer B794007.8 - 21.7.2000 at 3.11 pm

Appurtenant to the part formerly Lot 4 hereto is a right of way created by Easement Instrument 7347713.2 - 2.5.2007 at 9:00 am





# RECORD OF TITLE UNDER LAND TRANSFER ACT 2017 GAZETTE NOTICE





Identifier 921237

Land Registration District Wellington

**Date Registered** 13 November 2019 07:00 am

**Prior References** 

WN228/25

Type Fee Simple Instrument GN 11605820.4

Area 3900 square metres more or less

Legal Description Section 1 Survey Office Plan 489585

Purpose For use in connection with a road

**Registered Owners** Her Majesty the Queen

### Interests

053860.1 Gazette Notice declaring adjoining State Highway No.1 to be a limited access road - 10.9.1974 at 9:30 am B646596.2 Notice pursuant to Section 91 Transit New Zealand Act 1989 - 22.1.1998 at 10.56 am 7529116.2 Status Order determining the status of the within land to be Maori Freehold Land - 5.9.2007 at 9:00 am

### NEW ZEALAND GAZETTE

### Land Acquired for Use in Connection With a Road—State Highway 1, Otaki, Kapiti Coast, Wellington

Pursuant to section 20 of the Public Works Act 1981, and to a delegation from the Minister for Land Information, Janine Stocker, Land Information New Zealand, declares the land described in the Schedule to this notice to be acquired for use in connection with a road, subject to Status Order 7529116.2, and shall vest in the Crown from the date of publication hereof in the *New Zealand Gazette*.

### Wellington Land District—Kapiti Coast District Schedule

Area ha

Description

0.3900 Part Pukehou 5L No 1A; shown as Section 1 SO 489585 (Record of Title WN228/25).

Dated at Wellington this 24th day of October 2019.

J. STOCKER, for the Minister for Land Information.

(LINZ CPC/2015/18138)

2019-ln4970

25-10-2019 15:56

GN 11605820.4 Gazette I

Cpy-01/01,Pgs-001,12/11/19,11:36

DociD: 216691133

921237



### Report on Maori Land details for the following Record(s) of Title



Record(s) of Title

921237

Identified as potentially Maori Freehold Land

\*\*\* End of Report \*\*\*







Identifier 921238

Land Registration District Wellington

Date Issued 13 November 2019

**Prior References** 

WN228/25

**Estate** Fee Simple

Area 38.8040 hectares more or less

Legal Description Part Pukehou 5 L No. 1 A Block

**Registered Owners** 

Hara Piahana Mary Adams, Nathan Robin Thompson, Iris Tawhiao and Stephen James Carkeek as responsible trustees

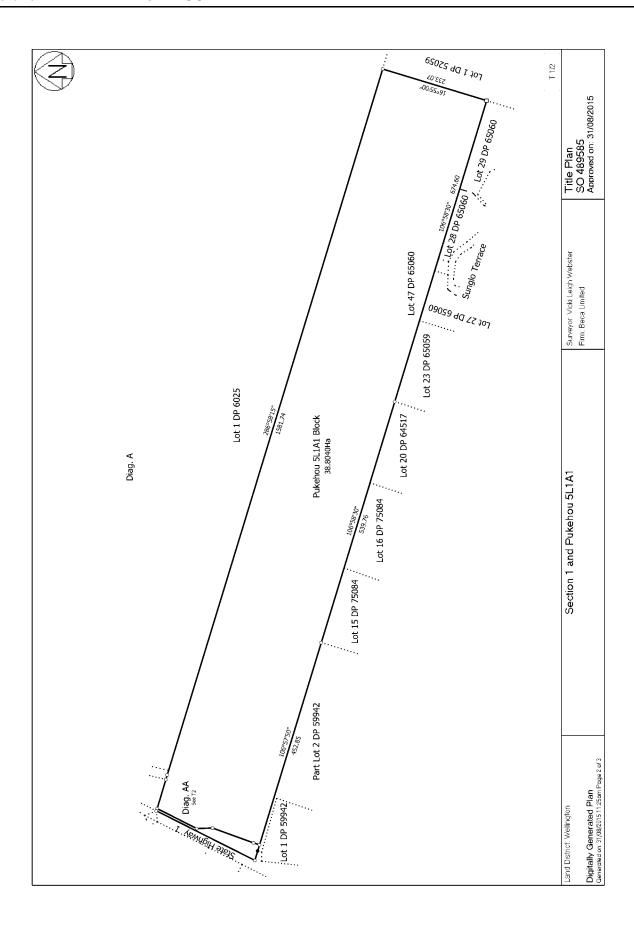
#### **Interests**

The proprietors listed above hold their shares out of a total 15502.00 shares

053860.1 Gazette Notice declaring adjoining State Highway No.1 to be a limited access road - 10.9.1974 at 9:30 am

B646596.2 Notice pursuant to Section 91 Transit New Zealand Act 1989 - 22.1.1998 at 10:56 am

7529116.2 Status Order determining the status of the within land to be Maori Freehold Land - 5.9.2007 at 9:00 am



921238



### Report on Maori Land details for the following Record(s) of Title



Record(s) of Title

921238

Identified as potentially Maori Freehold Land

\*\*\* End of Report \*\*\*



**Search Copy** 



Identifier 948921

Land Registration District Wellington

Date Issued 16 April 2021

**Prior References** 

WN661/55

**Estate** Fee Simple

Area 5.9678 hectares more or less
Legal Description Lot 1 Deposited Plan 550492

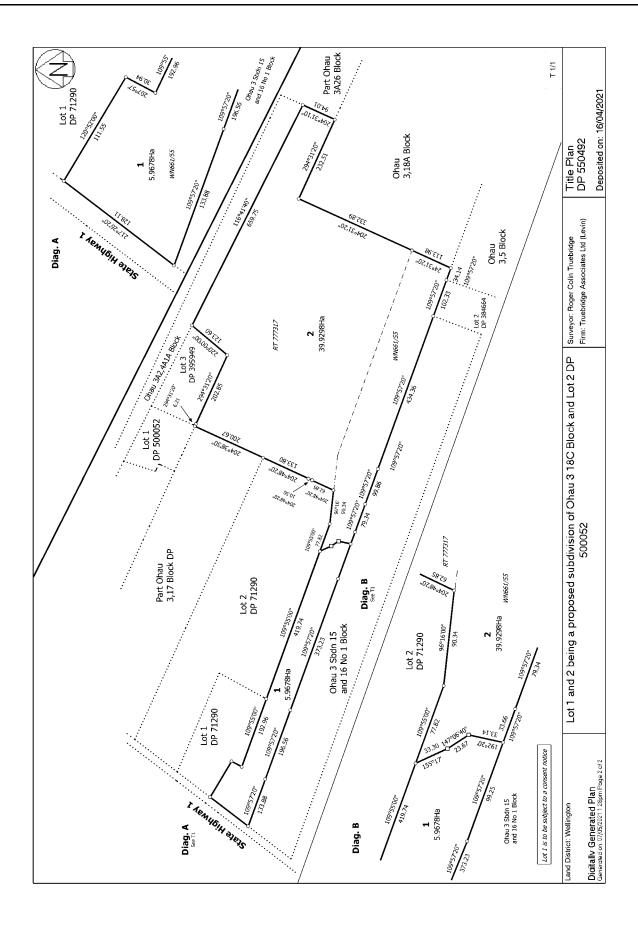
**Registered Owners** 

Ronald William Horn as Executor

#### **Interests**

806665 Gazette Notice declaring portion of State Highway No.1 (Awapuni-Bluff) to be a limited access road - 18.11.1969 at 1.31 pm

 $12017678.1\ Consent\ Notice\ pursuant\ to\ Section\ 221\ Resource\ Management\ Act\ 1991\ -\ 16.4.2021\ at\ 9:52\ am\ 12496986.1\ CAVEAT\ BY\ KYLE\ ANTHONY\ SIEVERS\ -\ 29.6.2022\ at\ 3:21\ pm$ 









Identifier 969418

Land Registration District Wellington

Date Issued 23 April 2021

**Prior References** WN48B/132

**Estate** Fee Simple

Area 24.6470 hectares more or less
Legal Description Lot 1 Deposited Plan 555911

**Registered Owners** 

William Hunt

#### **Interests**

516880 Subject to reservations as to coal, gold and silver - 15.1.1962 at 2:24 pm

053860.1 Gazette Notice declaring portion of State Highway No. 1 to be a limited access road - 10.9.1974 at 9.30 am Subject to a right of way over part marked A on DP 555911 specified in Easement Certificate 683674.3

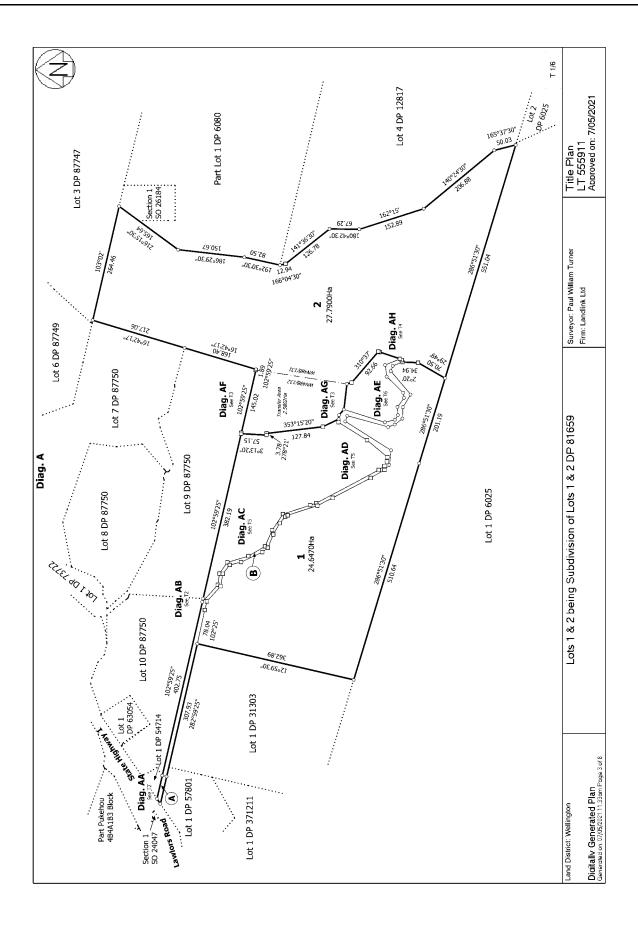
The easement specified in Easement Certificate 683674.3 is subject to Section 309 (1) (a) Local Government Act 1974 Subject to a right of way over parts marked A and B on DP 555911 created by Transfer B530231.12 - produced 23.7.1996 at 2.52 pm and entered 6.9.1996 at 9.00 am

The easement created by Transfer B530231.12 is subject to Section 243 (a) Resource Management Act 1991

B646877.4 Crossing place notice pursuant to Section 91 Transit New Zealand Act 1989 - 23.1.1998 at 12.46 pm

11739445.1 Compensation Certificate pursuant to Section 19 Public Works Act 1981 by Her Majesty the Queen - 24.4.2020 at 1:00 pm

12347060.1 Compensation Certificate pursuant to Section 19 Public Works Act 1981 by Her Majesty the Queen - 7.1.2022 at 8:20 am





# RECORD OF TITLE UNDER LAND TRANSFER ACT 2017 GAZETTE NOTICE





Identifier 1096522

Land Registration District Wellington

**Date Registered** 14 September 2022 11:40 am

**Prior References** 

431107

Type Fee Simple Instrument GN 12560656.1

Area 1.1370 hectares more or less

Legal Description Lot 7 Deposited Plan 408558

Purpose For use in connection with a road

**Registered Owners**His Majesty the King

### Interests

Subject to the reservations as to coal, gold and silver as set out in No 516880

Identifier 1096522

Annexure Schedule: Page:1 of 1

#### NEW ZEALAND GAZETTE

### Land Acquired for Use in Connection With a Road—State Highway 1, Wellington Northern Corridor (Otaki to North Levin), 108 Manakau Heights Drive, Manakau

Pursuant to section 20 of the Public Works Act 1981, and to a delegation from the Minister for Land Information, Kerry McPhail, Land Information New Zealand, declares that, pursuant to an agreement to that effect having been entered into, the land described in the Schedule to this notice is to be acquired for use in connection with a road and shall vest in the Crown on the date of publication hereof in the New Zealand Gazette.

### Wellington Land District—Horowhenua District

Schedule

Area Description

1.1370 Lot 7 DP 408558 (held in Record of Title 431107)

Dated at Wellington this 13th day of September 2022.

KERRY McPHAIL, for the Minister for Land Information.

(LINZ CPC/2021/21751)

2022-)c3916 14-09-2022-3-0.36

1



**Search Copy** 



Identifier WN7D/255

Land Registration DistrictWellingtonDate Issued12 January 1970

**Prior References** WN228/280

**Estate** Fee Simple

**Area** 16.7818 hectares more or less

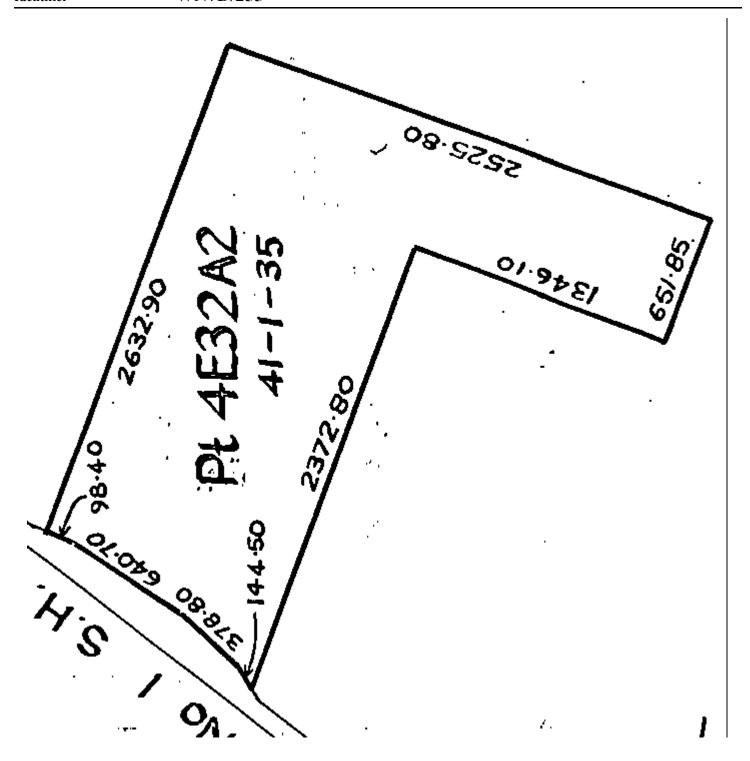
Legal Description Part Manawatu Kukutauaki 4E32A2 Block

**Registered Owners** 

Stephanie Su and Emily Su

### **Interests**

806665 Gazette Notice declaring the adjoining State Highway No.1 (Awapuni-Bluff) to be a limited access road - 18.11.1969 at 1.31 pm









IdentifierWN8A/96Land Registration DistrictWellingtonDate Issued08 April 1970

**Prior References** WNA1/568

**Estate** Fee Simple

Area 10.1171 hectares more or less
Legal Description Lot 1 Deposited Plan 31303

**Registered Owners** 

William Hunt as to a 1/2 share William Hunt as to a 1/2 share

#### **Interests**

The within land has no frontage to a public road

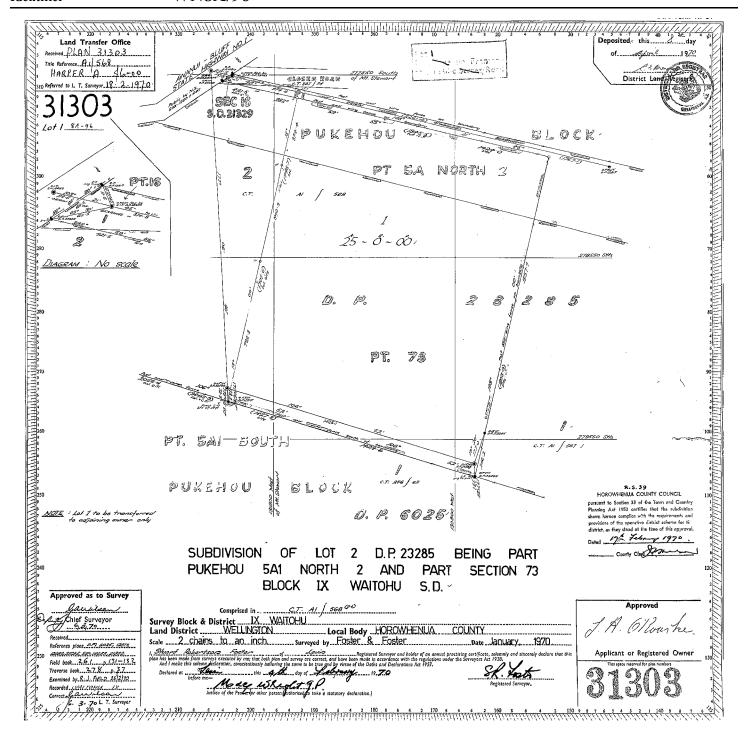
516880 Subect to the reservations as to coal, gold and silver set out in No. 516880 (affects part Section 73 Block IX Waitohu Survey District)

B222801.1 Notice pursuant to Section 93 Transit New Zealand Act 1989 - 13.3.1992 at 10.45 am

B241699.1 Mortgage to Bank of New Zealand - 3.7.1992 at 9.02 am

B646875.1 Notice pursuant to Section 91 Transit New Zealand Act 1989 - 23.1.1998 at 12.46 pm

12347060.1 Compensation Certificate pursuant to Section 19 Public Works Act 1981 by Her Majesty the Queen - 7.1.2022 at 8:20 am









Identifier WN11A/212

Land Registration District Wellington

Date Issued 22 May 1974

**Prior References** 

WN762/38 WN762/39

**Estate** Fee Simple

Area 1487 square metres more or less

Legal Description Lot 1 Deposited Plan 19723 and Lot 1

Deposited Plan 33528

**Registered Owners** 

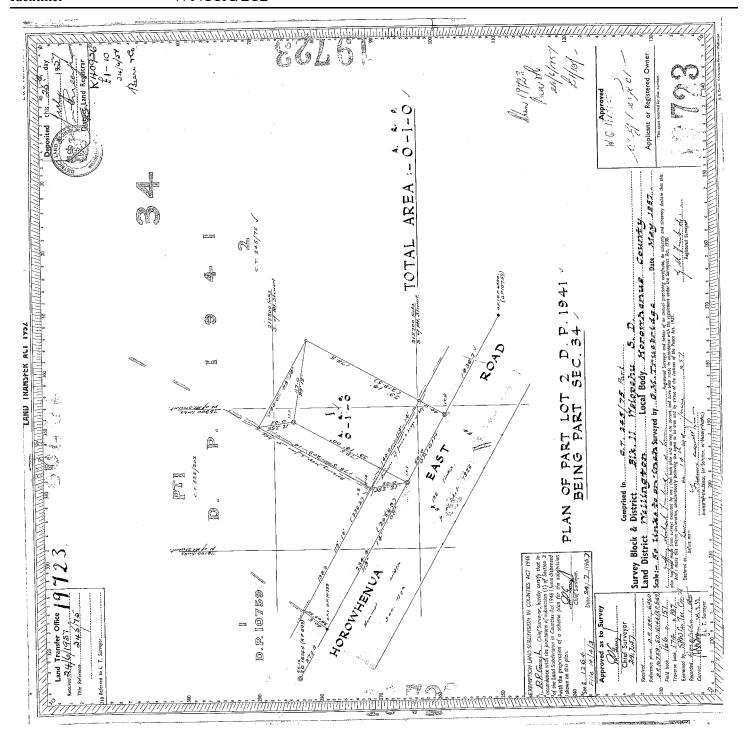
Nena Amor as to a 1/2 share

Mathew Sean Atkinson as to a 1/2 share

### Interests

12503125.1 Compensation Certificate pursuant to Section 19 Public Works Act 1981 by Her Majesty the Queen - 8.7.2022 at 7:32 am











Identifier WN11D/1284

Land Registration District Wellington

Date Issued 28 September 1973

**Prior References** WNPR69/1129

**Estate** Fee Simple

**Area** 12.3555 hectares more or less

Legal Description Section 51 Block II Waiopehu Survey

District

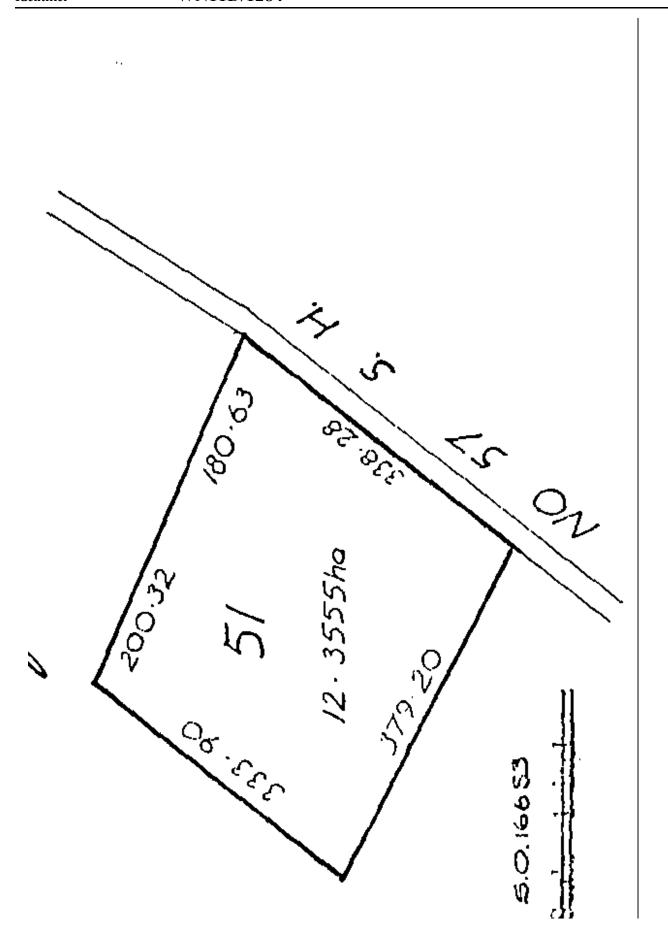
**Registered Owners** 

Robert James Bloomfield, Carol Dorothy Bloomfield and Errol Alexander Macdonald

#### **Interests**

Subject to Section 59 Land Act 1948

A043840 Gazette Notice declaring portion of No. 57 State Highway to be a limited access road - 24.6.1974 at 9.30 am 12562177.1 Compensation Certificate pursuant to Section 19 Public Works Act 1981 by His Majesty the King - 15.9.2022 at 3:09 pm





**Search Copy** 



Identifier WN12B/315

Land Registration District Wellington

Date Issued 23 January 1974

**Prior References** WN310/118

**Estate** Fee Simple

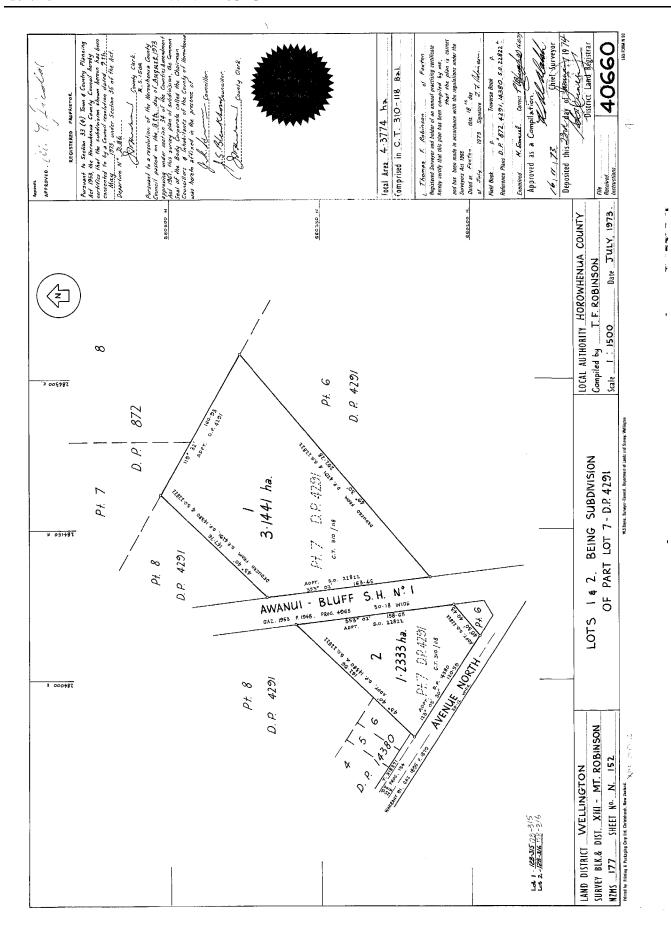
Area 3.1441 hectares more or less
Legal Description Lot 1 Deposited Plan 40660

**Registered Owners** 

Gary Lee Pearson and Maria Eileen Pearson

#### **Interests**

A043839 Gazette Notice declaring portion of No. 1 State Highway to be a limited access road - 24.6.1974 at 9.05 am 6010093.1 Notice pursuant to Section 91 Transit New Zealand Act 1989 - 19.5.2004 at 9:00 am 11739453.1 Compensation Certificate pursuant to Section 19 Public Works Act 1981 by Her Majesty the Queen - 24.4.2020 at 1:02 pm





**Search Copy** 



Identifier WN12B/1384

Land Registration District Wellington

Date Issued 07 March 1974

**Prior References** WN427/264

**Estate** Fee Simple

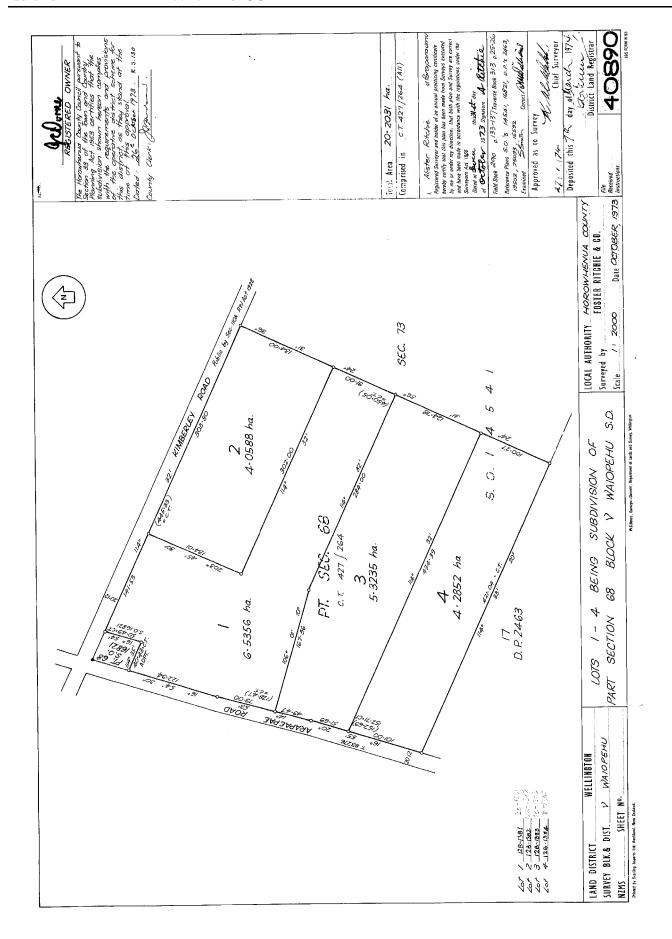
Area 4.2852 hectares more or less
Legal Description Lot 4 Deposited Plan 40890

**Registered Owners** 

Kelvin Thomas Wentworth Howell

#### **Interests**

B755378.3 Mortgage to (now) The Co-operative Bank Limited - 18.11.1999 at 9:00 am 8673492.1 Variation of Mortgage B755378.3 - 11.1.2011 at 12:59 pm





**Search Copy** 



Identifier WN14C/504

Land Registration District Wellington

Date Issued 23 May 1975

**Prior References** 

WN762/39

**Estate** Fee Simple

Area 2.4805 hectares more or less

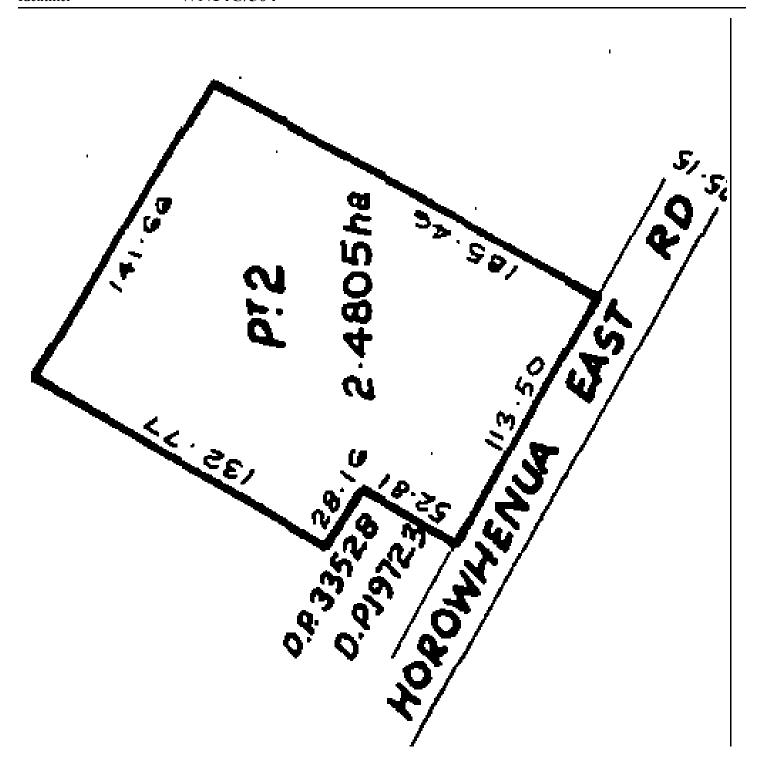
Legal Description Purpose Part Lot 2 Deposited Plan 1941

For use in connection with a road

**Registered Owners** Her Majesty the Queen

### Interests

11754161.1 Compensation Certificate pursuant to Section 19 Public Works Act 1981 by Her Majesty the Queen - 20.5.2020 at 10:15 am





**Search Copy** 



Identifier WN15B/45

Land Registration District Wellington

**Date Issued** 18 September 1975

**Prior References** WN482/115

**Estate** Fee Simple

**Area** 4.1477 hectares more or less

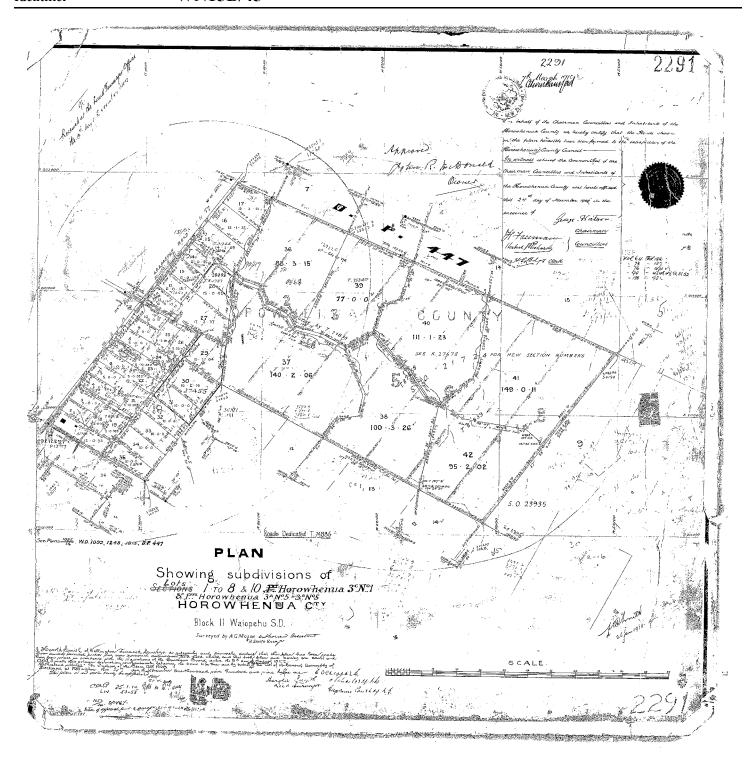
**Legal Description** Lot 2 and Lot 18 Deposited Plan 2291

**Registered Owners** 

John Alexander Fluker and Donald Justin Pescini

#### **Interests**

A043840 Gazette Notice declaring the adjoining State Highway No. 57 (Arapaepae Road) to be a limited access road B515738.1 CERTIFICATE PURSUANT TO SECTION 37 (2) BUILDING ACT 1991 (ALSO AFFECTS CT WN15B/46) - 2.5.1996 AT 2.26 PM





**Search Copy** 



Identifier WN15B/46
Land Registration District Wellington

**Date Issued** 18 September 1975

**Prior References** WN482/115

**Estate** Fee Simple

**Area** 4.5921 hectares more or less

**Legal Description** Lot 19 Deposited Plan 2291 and Part Lot 1

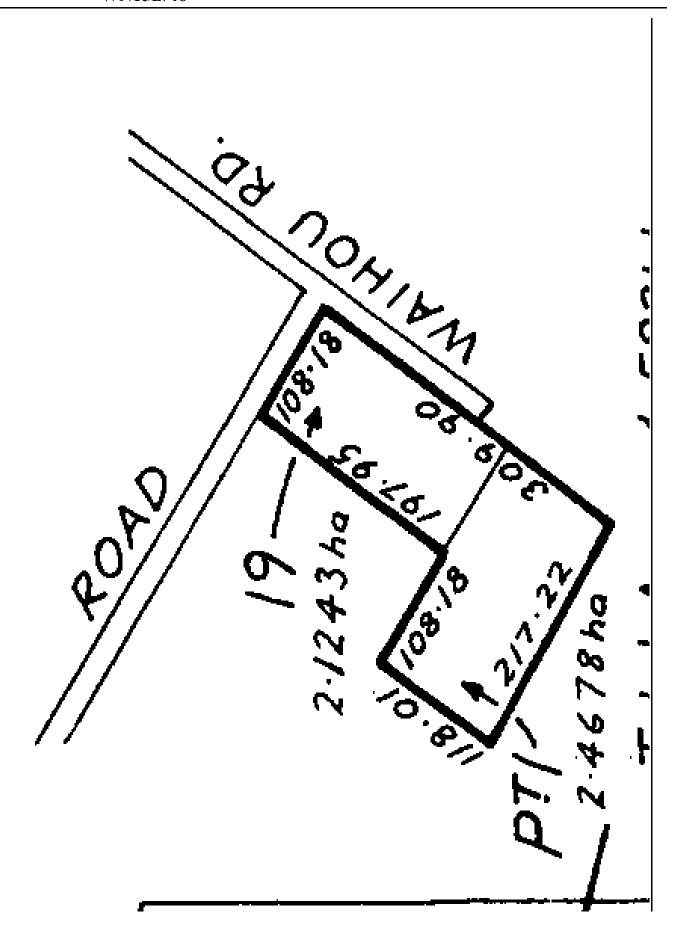
Deposited Plan 2291

**Registered Owners** 

John Alexander Fluker and Donald Justin Pescini

#### **Interests**

B515738.1 CERTIFICATE PURSUANT TO SECTION 37 (2) BUILDING ACT 1991 (ALSO AFFECTS CT WN15B/45) - 2.5.1996 AT 2.26 PM









Identifier WN16A/319

Land Registration District Wellington

Date Issued 08 April 1976

**Prior References** WN577/293

**Estate** Fee Simple

Area 28.8656 hectares more or less
Legal Description Part Lot 1 Deposited Plan 4237

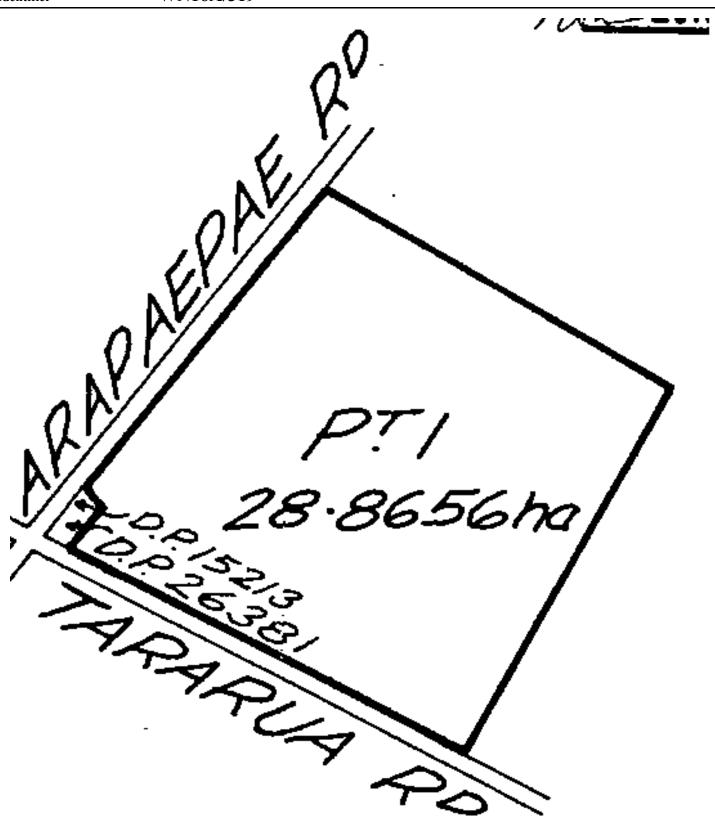
**Registered Owners** 

Ian Douglas Gray and Sandra Ruby Gray

#### **Interests**

B250753.1 Gazette Notice (Gaz 1991 page 3670) declaring the adjoining State Highway No 57 to be a limited access road - 26.8.1992 at 9.26 am

B269688.1 Notice pursuant to Section 93 Transit New Zealand Act 1989 - 18.12.1992 at 11.47 am





**Search Copy** 



Identifier WN16B/1498

Land Registration District Wellington

Date Issued 30 July 1976

**Prior References** WN194/177

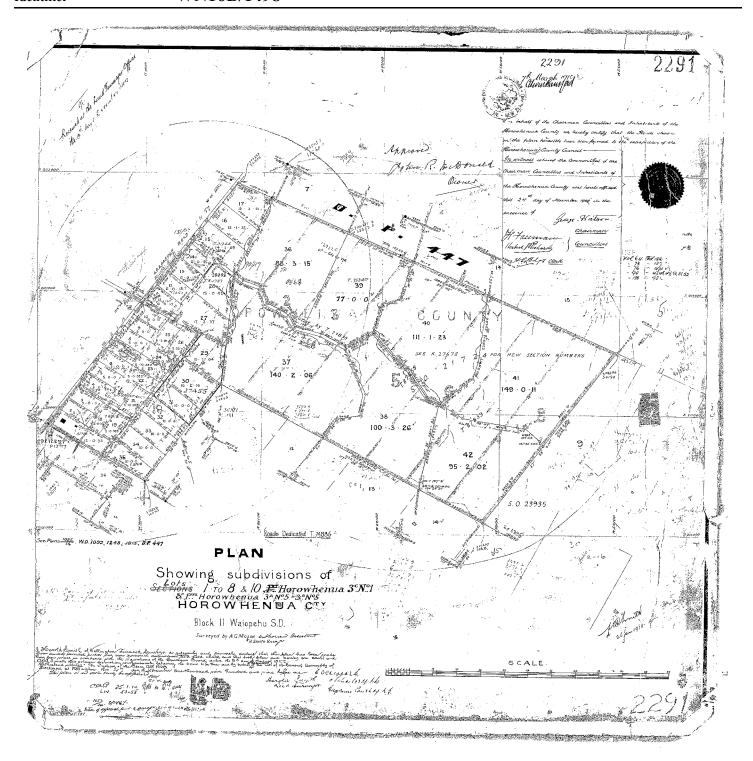
**Estate** Fee Simple

**Area** 10.6558 hectares more or less **Legal Description** Lot 16-17 Deposited Plan 2291

**Registered Owners**Burnell Holdings Limited

#### **Interests**

A043840 Gazette Notice declaring portion of State Highway No.57 to be a limited access road





**Search Copy** 



Identifier WN16C/254

Land Registration District Wellington

Date Issued 05 August 1976

**Prior References** 

WN744/47

**Estate** Fee Simple

Area 4.0520 hectares more or less
Legal Description Lot 1 Deposited Plan 45429

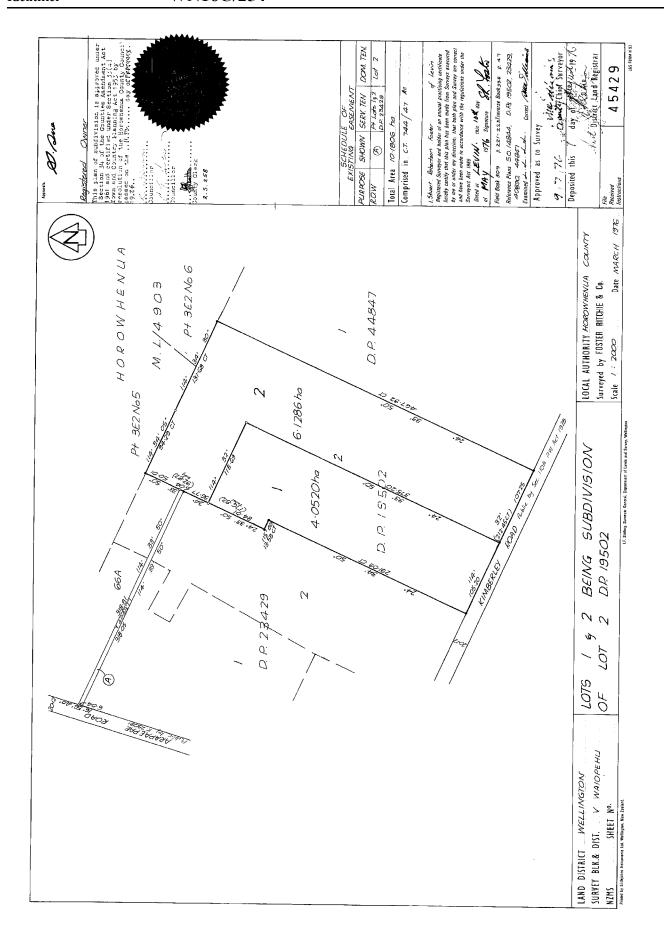
**Registered Owners** 

Andrew Haw Sieng Sue and Sihua Sue

#### **Interests**

Subject to Section 8 Coal Mines Amendment Act 1950

10054707.3 Mortgage to Westpac New Zealand Limited - 15.5.2015 at 11:46 am









Identifier WN16C/255

Land Registration District Wellington

Date Issued 09 August 1976

**Prior References** 

WN744/47

**Estate** Fee Simple

Area 6.1286 hectares more or less
Legal Description Lot 2 Deposited Plan 45429

**Registered Owners** 

Andrew Haw Sieng Sue and Sihua Sue

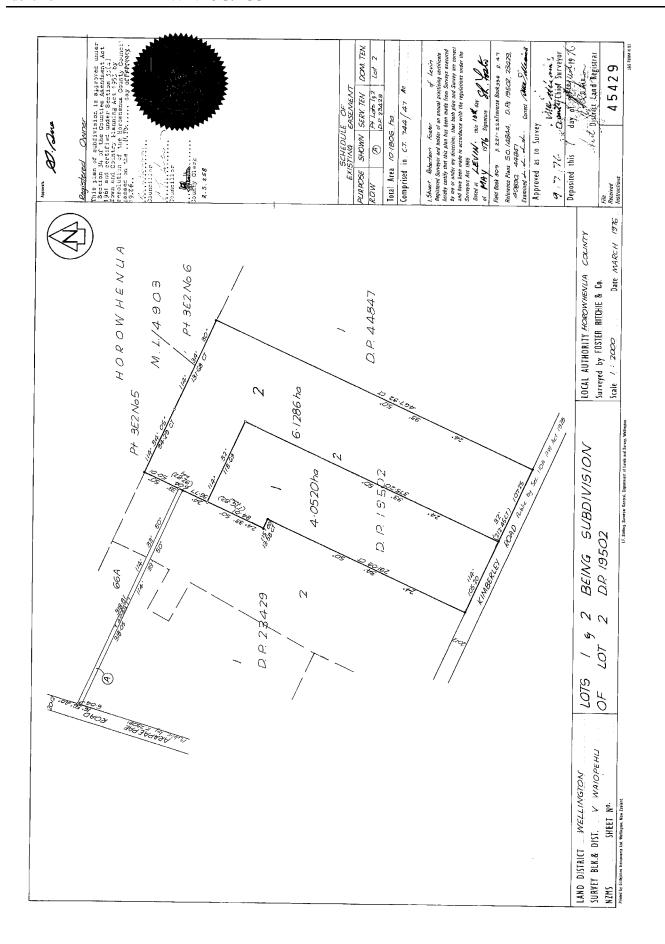
#### **Interests**

Appurtenant hereto is a right of way created by Transfer 404377

Subject to Section 8 Coal Mines Amendment Act 1950

B250753.1 Gazette Notice (1991 page 3670) declaring the adjoining State Highway No 57 to be a limited access road - 26.8.1992 at 9.26 am

10054707.3 Mortgage to Westpac New Zealand Limited - 15.5.2015 at 11:46 am





**Search Copy** 



Identifier WN17B/433

Land Registration District Wellington

Date Issued 01 March 1977

**Prior References** WNB2/642

**Estate** Fee Simple

Area 2.0201 hectares more or less

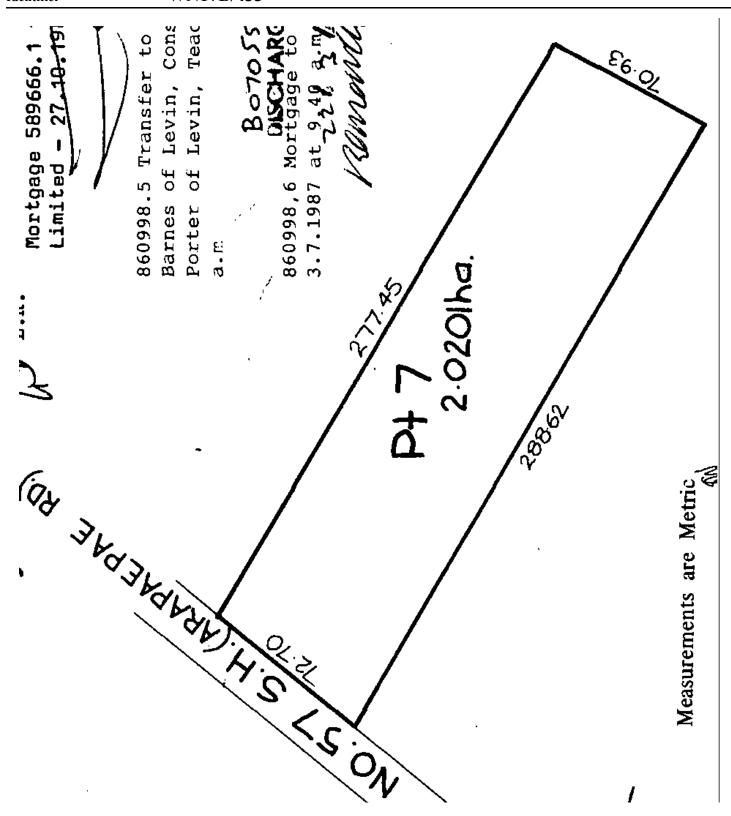
Legal Description Part Lot 7 Deposited Plan 1941

**Registered Owners** 

Kerry Bernard Check and Doreen Rachael Check

#### **Interests**

A043840 Gazette Notice declaring portion of No. 57 State Highway to be a limited access road 10855352.3 Mortgage to ANZ Bank New Zealand Limited - 28.7.2017 at 2:54 pm









Identifier WN18C/862

Land Registration District Wellington

Date Issued 03 March 1978

**Prior References** WN172/138

**Estate** Fee Simple

Area 10.1090 hectares more or less
Legal Description Lot 1 Deposited Plan 47003

**Registered Owners** 

John Alexander Pescini and John Alexander Fluker

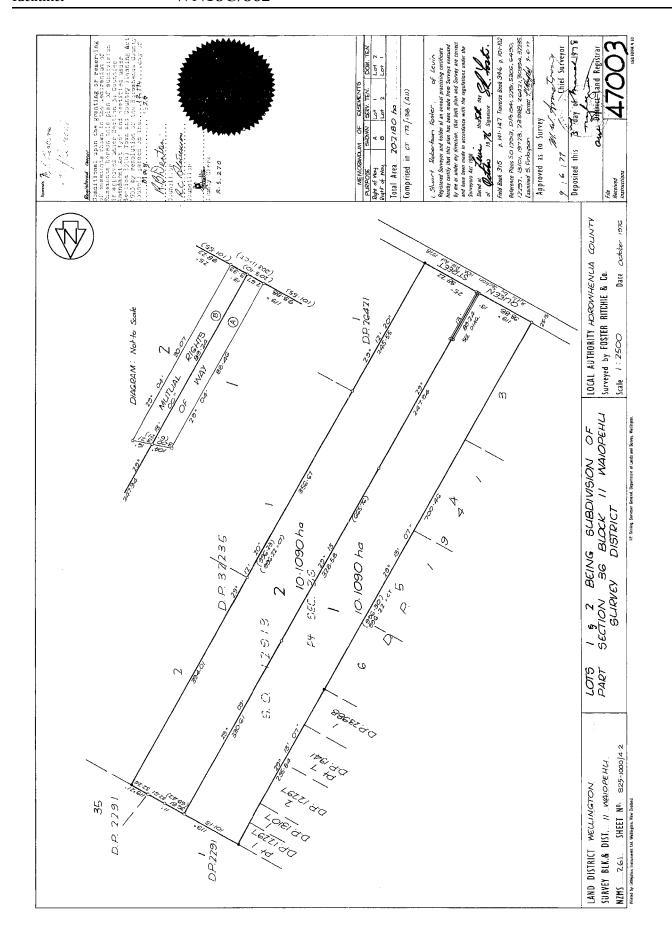
#### **Interests**

Subject to a right of way over part marked A on DP 47003 specified in Easement Certificate 245636.2 - 3.3.1978 at 2.03 pm

Appurtenant hereto is a right of way specified in Easement Certificate 245636.2 - 3.3.1978 at 2.03 pm

The easements specified in Easement Certificate 245636.2 are subject to Section 37 (1) (a) Counties Amendment Act 1961

B796962.3 Mortgage to ANZ Banking Group (New Zealand) Limited - 11.8.2000 at 11.25 am





**Search Copy** 



Identifier WN18C/863

Land Registration District Wellington

Date Issued 03 March 1978

**Prior References** WN172/138

**Estate** Fee Simple

Area 10.1090 hectares more or less
Legal Description Lot 2 Deposited Plan 47003

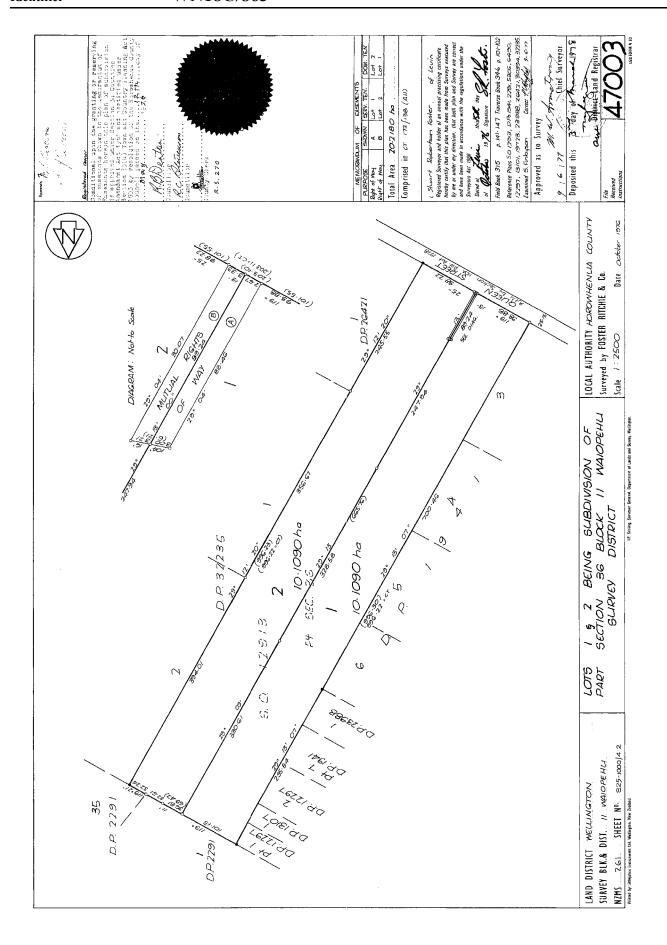
**Registered Owners** 

John Alexander Pescini and John Alexander Fluker

#### **Interests**

Appurtenant hereto is a right of way specified in Easement Certificate 245635.2 - 3.3.1978 at 2.03 pm Subject to a right of way over part marked B on DP 47003 specified in Easement Certificate 245635.2 - 3.3.1978 at 2.03 pm

The easements specified in Easement Certificate 245635.2 are subject to Section 37 (1) (a) Counties Amendment Act 1961









Identifier WN19D/490

Land Registration District Wellington

Date Issued 16 May 1979

**Prior References** 

WN92/194

**Estate** Fee Simple

Area 2900 square metres more or less


Legal Description Lot 1 Deposited Plan 49715

Purpose For use in connection with a road

**Registered Owners** Her Majesty The Queen

### Interests

A043839 Gazette Notice declaring portion of No. 1 State Highway to be a limited access road









Identifier WN20B/1115

Land Registration District Wellington

Date Issued 21 May 1980

**Prior References** 

WN10A/905 WN10A/907

**Estate** Fee Simple

Area 4.4690 hectares more or less
Legal Description Lot 1 Deposited Plan 50378

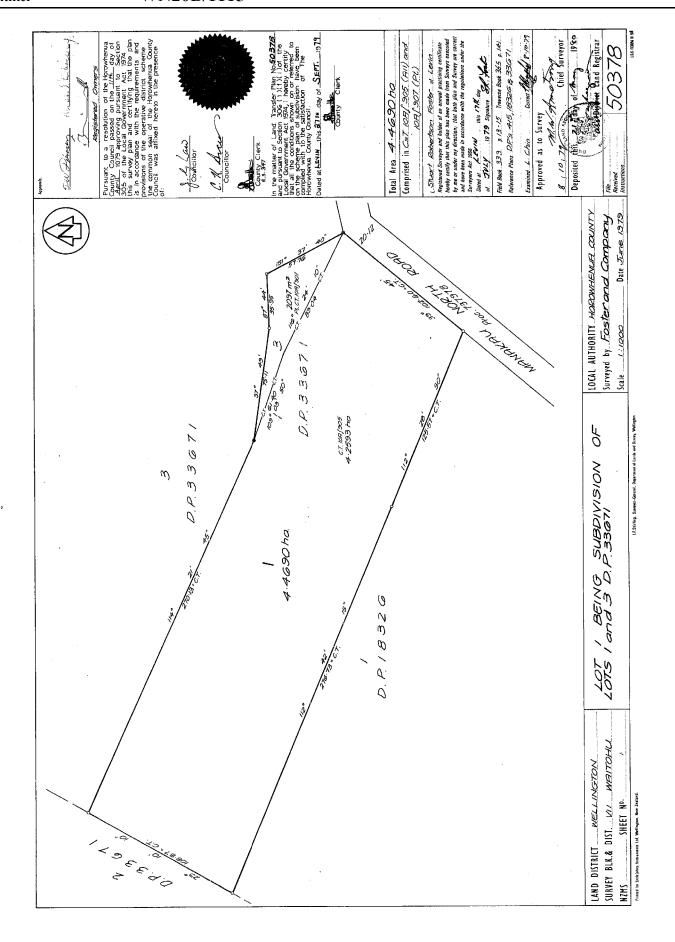
**Registered Owners** 

Gregory James Gilpin and Vivienne Marie Gilpin

#### **Interests**

Subject to the reservations as to coal, gold and silver as set out in No. 516880

Appurtenant hereto are rights to convey water created by Easement Instrument 8445701.1 - 23.4.2010 at 3:48 pm









Identifier WN21A/162

Land Registration District Wellington

Date Issued 25 February 1981

**Prior References** 

WN16A/598 WN16A/599

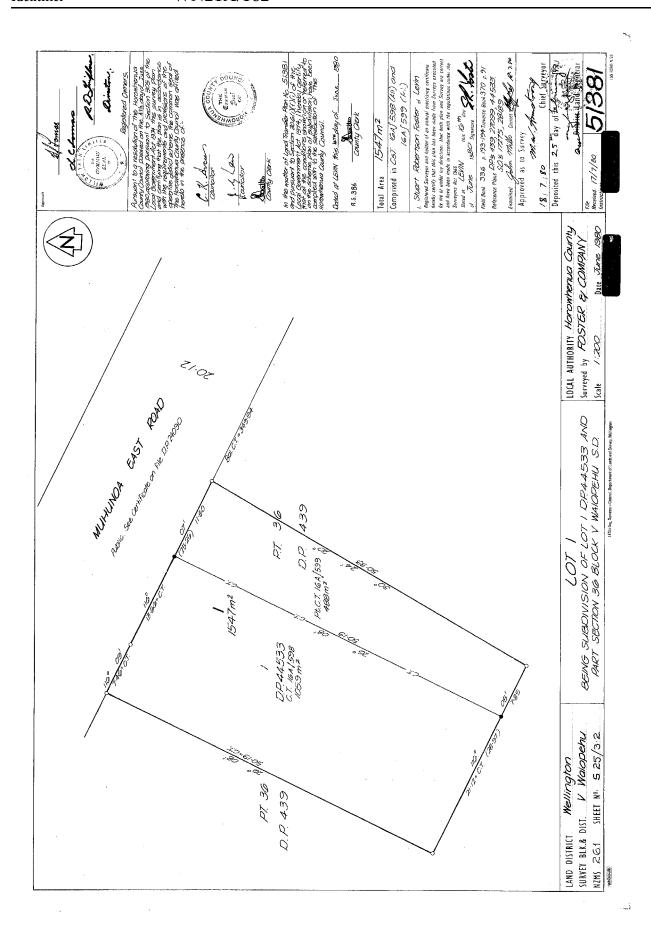
**Estate** Fee Simple

Area 1547 square metres more or less
Legal Description Lot 1 Deposited Plan 51381

**Registered Owners** 

Housing New Zealand Corporation

**Interests** 





**Search Copy** 



Identifier WN24A/617

Land Registration District Wellington

Date Issued 22 November 1982

**Prior References** WNF1/1147

**Estate** Fee Simple

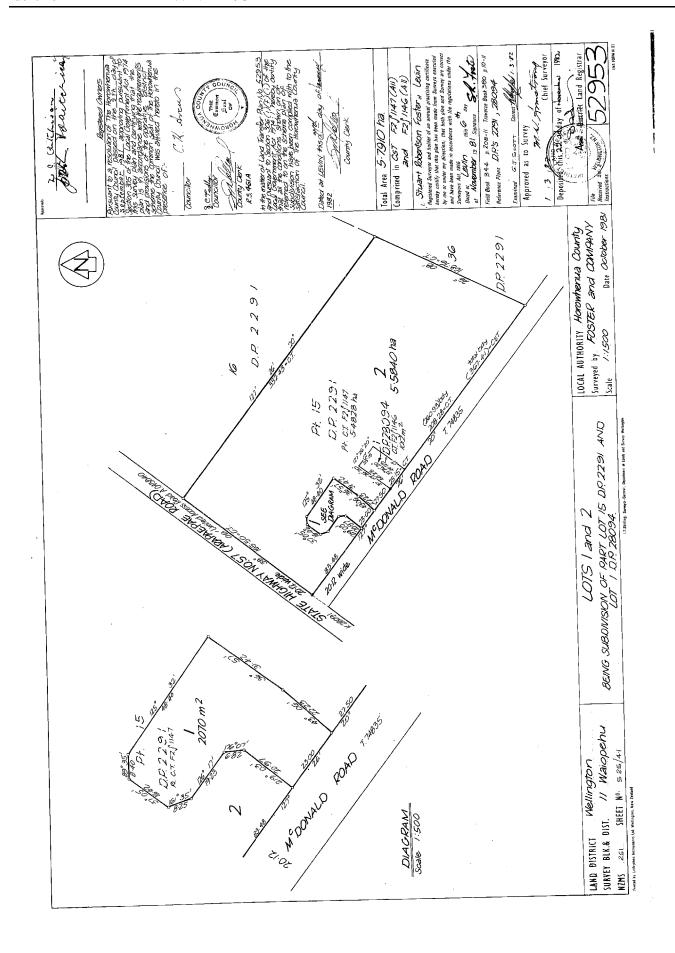
Area 2070 square metres more or less Legal Description Lot 1 Deposited Plan 52953

**Registered Owners** 

Tania Jean MacKay and Lynette Florence MacKay

#### **Interests**

5133373.2 Mortgage to ASB Bank Limited - 21.12.2001 at 11:41 am









Identifier WN24C/596

Land Registration District Wellington
Date Issued 12 July 1983

**Prior References** 

WN897/32

**Estate** Fee Simple

Area 17.0765 hectares more or less
Legal Description Ohau 3 No. 4B2B Block

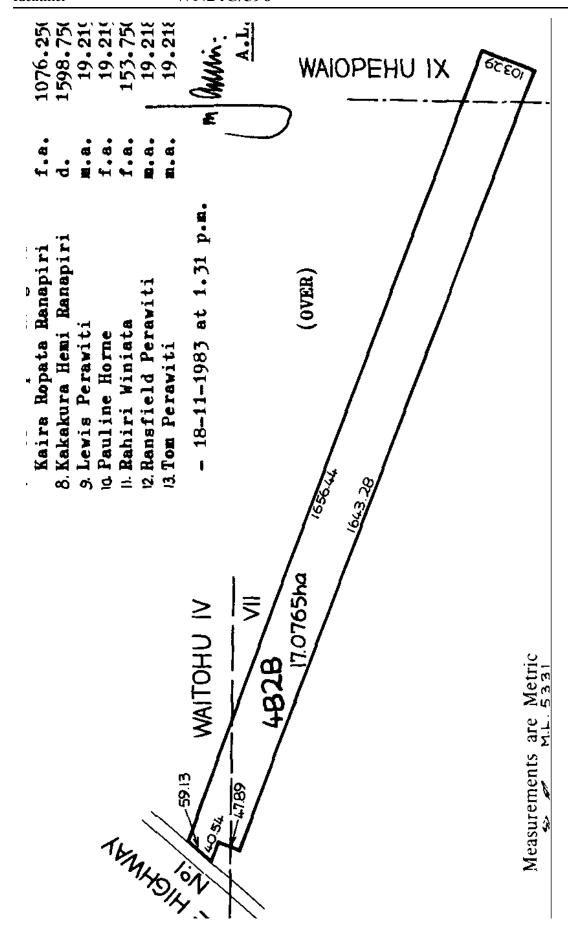
**Registered Owners** 

Mark Te Aohau Winiata, Brendon James Winiata, Janine Frances Winiata, Muri Aroha Walker, Wendy Waihuia Mitchell, Colleen Merle De Castro, Corey Walker and Wayne Jacob Rangatira Ransfield as responsible trustees jointly, no survivorship

#### **Interests**

806665 Gazette Notice declaring the adjoining State Highway No.1 (Awapuni-Bluff) to be a limited access road - 18.11.1969 at 1.31 pm

7682795.2 Status Order determining the status of the within land to be Maori Freehold Land - 18.1.2008 at 9:00 am





## Report on Maori Land details for the following Record(s) of Title



Record(s) of Title WN24C/596

Identified as potentially Maori Freehold Land

\*\*\* End of Report \*\*\*







Identifier WN25A/347

Land Registration District Wellington

Date Issued 27 October 1983

**Prior References** WN398/108

**Estate** Fee Simple

Area 6.6800 hectares more or less

Legal Description Lot 1 Deposited Plan 54757

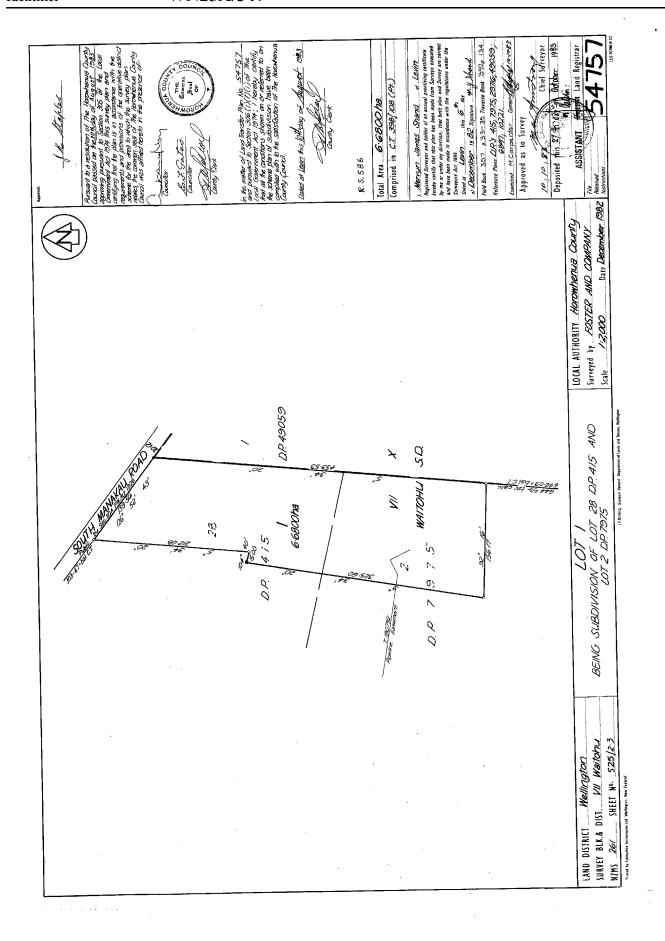
Purpose For use in connection with a road

**Registered Owners** Her Majesty The Queen

### Interests

Subject to water rights over part created by Transfer 180792

Subject to the reservations as to coal, gold and silver set out in 516880









Identifier WN25A/348

Land Registration District Wellington

Date Issued 27 October 1983

**Prior References** WN398/108

**Estate** Fee Simple

Area 60.9753 hectares more or less
Legal Description Lot 1 Deposited Plan 8818, Lot 1

Deposited Plan 9200, Part Lot 2 Deposited Plan 7975 and Part Lot 28 Deposited Plan

415

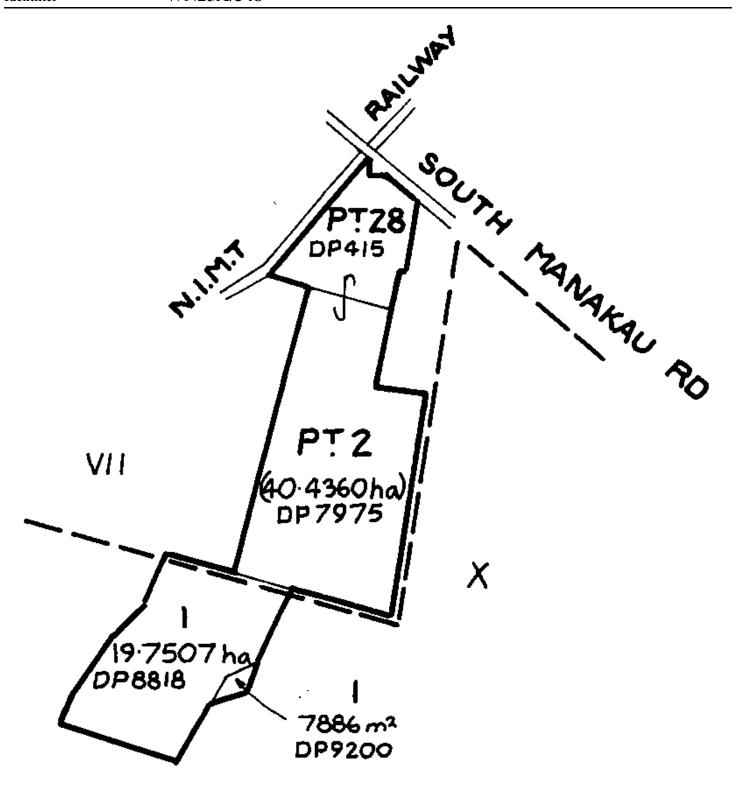
#### **Registered Owners**

Margaret Ellen Staples, Peter Marsden Staples and Wilfred Ferdinand Geerling

### Interests

Subject to water rights over part created by Transfer 180792

Subject to the reservations as to Coal Gold and Silver set out in 516880









Identifier WN26A/616

Land Registration District Wellington

Date Issued 30 May 1984

**Prior References** WN20D/1074

**Estate** Fee Simple

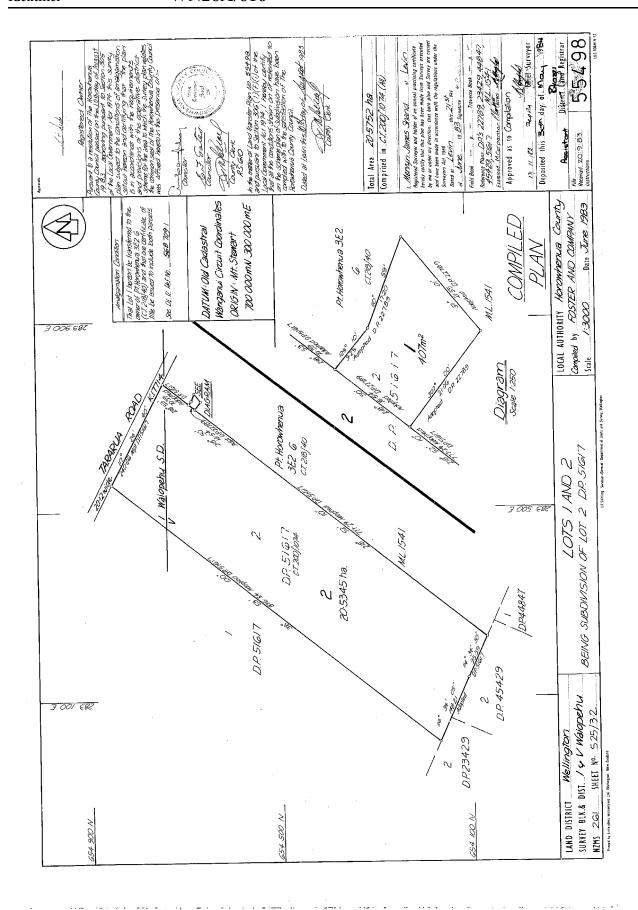
Area 20.5345 hectares more or less
Legal Description Lot 2 Deposited Plan 55498

**Registered Owners**Carl Ernest Lutz

### **Interests**

466647.3 Mortgage to Bank of New Zealand - 23.12.1981 at 12.18 pm

12144185.1 Compensation Certificate pursuant to Section 19 Public Works Act 1981 by Her Majesty the Queen - 3.6.2021 at 1:43 pm









Identifier WN26A/617

Land Registration District Wellington

Date Issued 01 June 1984

**Prior References** 

WN22A/942 WN22A/943

**Estate** Fee Simple

Area 2.4900 hectares more or less

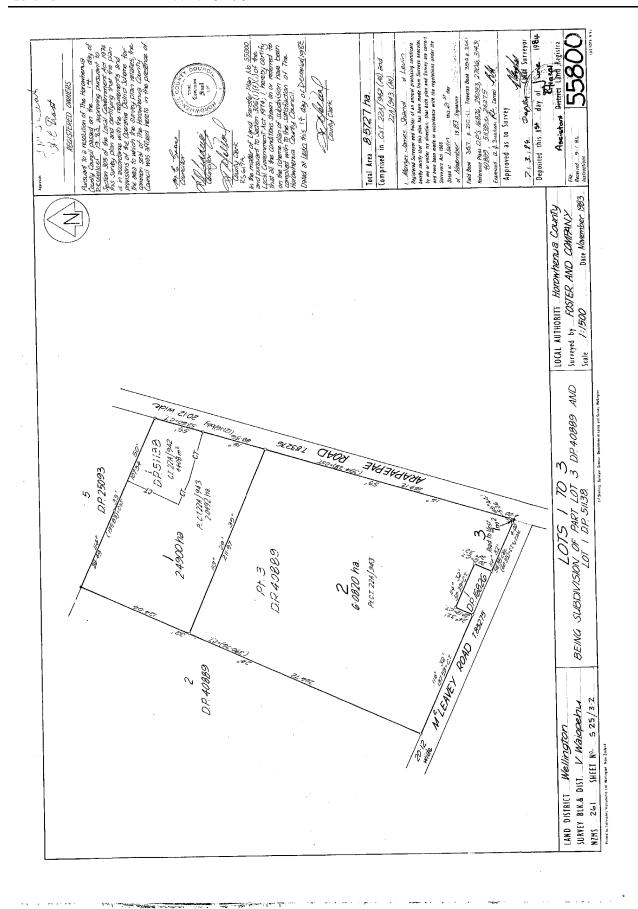
Legal Description Lot 1 Deposited Plan 55800

Purpose for use in connection with a road

**Registered Owners** Her Majesty The Queen

## **Interests**

Subject to the easements reserved by Transfer 108446





**Search Copy** 



Identifier WN26A/618

 $\ \ \, Land \ Registration \ District \ \ Wellington \\$ 

**Date Issued** 01 June 1984

**Prior References** WN22A/943

**Estate** Fee Simple

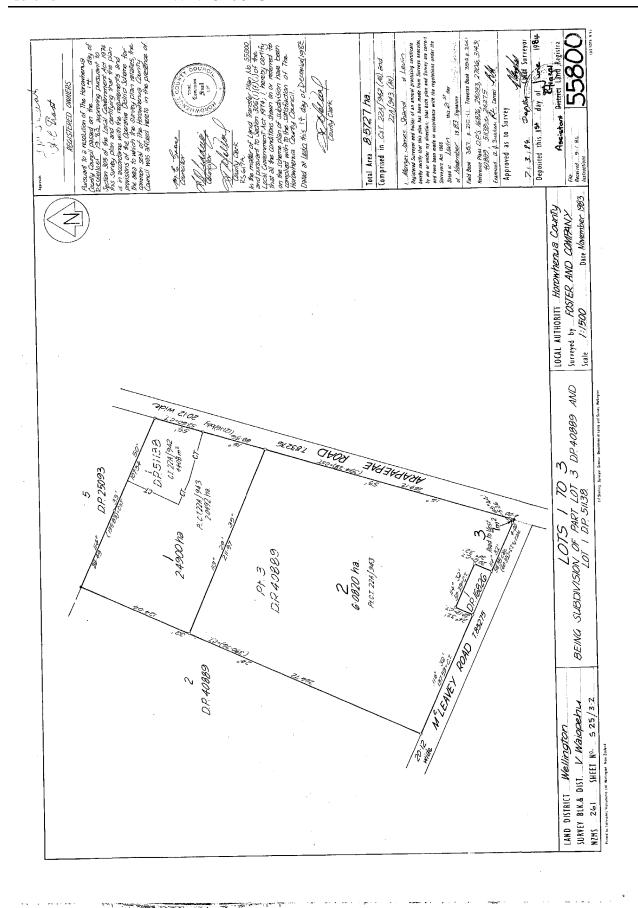
Area 6.0820 hectares more or less
Legal Description Lot 2 Deposited Plan 55800

**Registered Owners** 

David John Mudge and Bethley Violet Mudge

### **Interests**

Subject to the rights reserved by Transfer 108446









Identifier WN27C/643

Land Registration District Wellington

Date Issued 18 October 1985

**Prior References** 

WN8A/97

**Estate** Fee Simple

Area 2.1322 hectares more or less
Legal Description Lot 1 Deposited Plan 57801

**Registered Owners** 

Osmond Seymour Pidduck, Robyn Ann Pullen, David Ernest Pullen and Penelope Jane Pullen

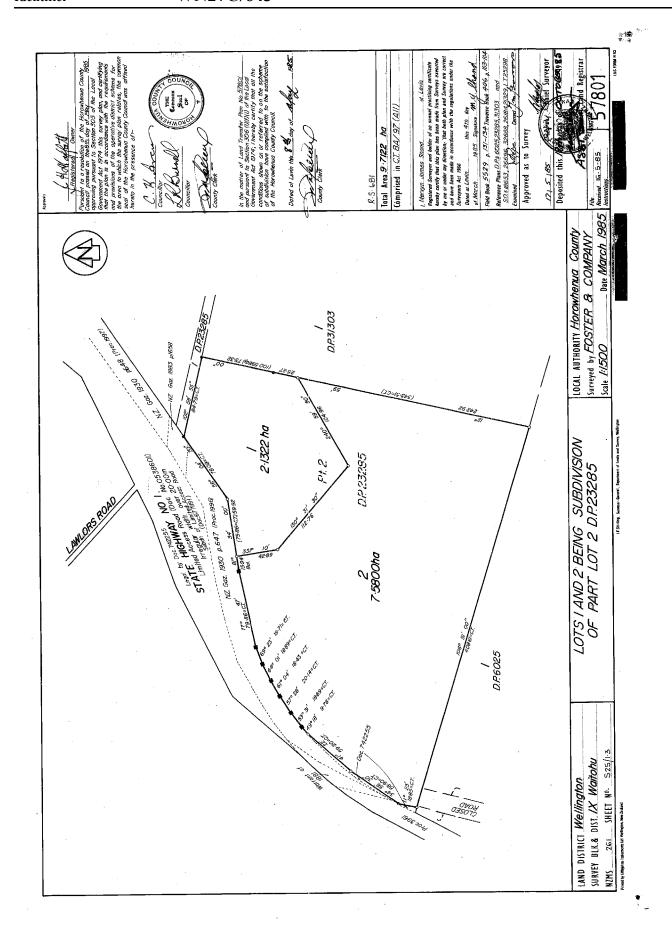
### **Interests**

516880 Reservation as to coal, gold and silver (affects Part)

053860.1 Gazette Notice declaring portion State Highway No 1 to be a limited access road - 10.9.1974 at 9.30 am

B646596.4 Notice pursuant to Section 91 Transit New Zealand Act 1989 - 22.1.1998 at 10.56 am

8354910.3 Mortgage to ANZ National Bank Limited - 12.1.2011 at 11:39 am









Identifier WN30B/345 Part-Cancelled

Land Registration District Wellington

Date Issued 23 February 1987

**Prior References** 

WN20D/1073 WN697/24

**Estate** Fee Simple

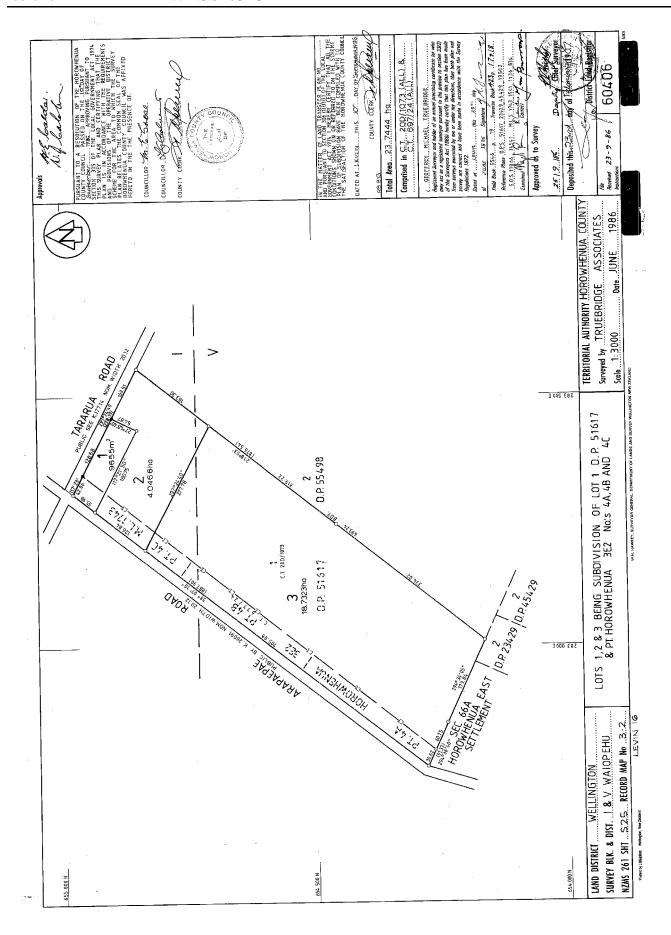
Area 9655 square metres more or less
Legal Description Lot 1 Deposited Plan 60406

**Registered Owners**Z Energy Limited

## **Interests**

B250753.1 Gazette Notice (Gaz 1991 page 3670) declaring State Highway No 57 to be a limited access road - 26.8.1992 at 9.26 am

B661901.1 Gazette Notice (4.4.1998 no. 54 p 1210) acquiring 128m² marked C SO 37712 herein for Limited access road and has become road, Limited access and State Highway and vested in The Crown - 21.4.1998 at 2.56 pm









Identifier WN30B/346

Land Registration District Wellington

Date Issued 23 February 1987

**Prior References** 

WN20D/1073 WN697/24

**Estate** Fee Simple

Area 4.0466 hectares more or less
Legal Description Lot 2 Deposited Plan 60406

**Registered Owners** 

Ronald William Horn as Executor

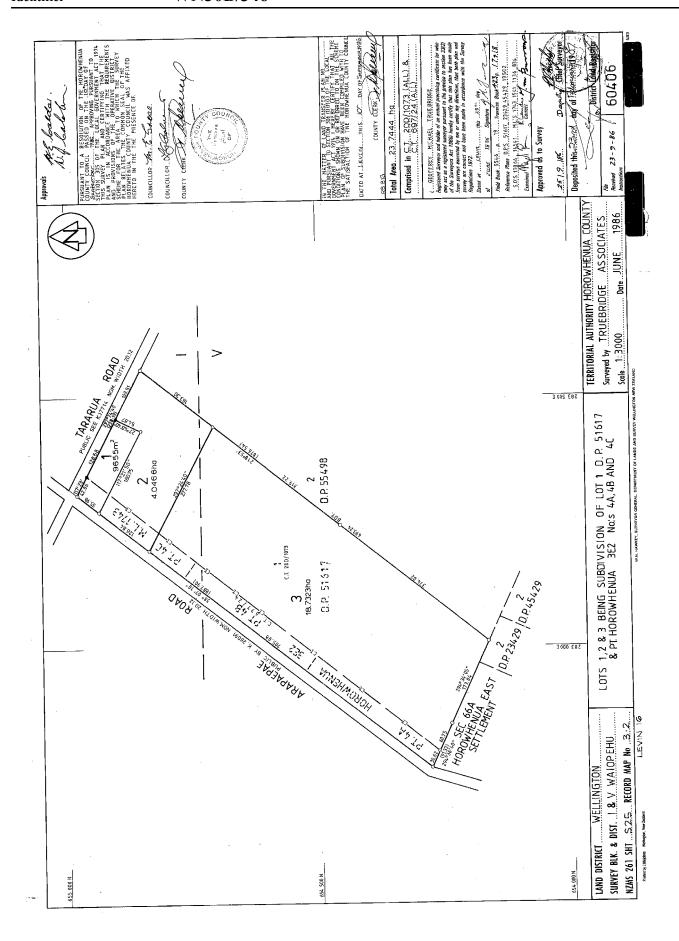
#### **Interests**

B250753.1 Gazette Notice (Gaz 1991 page 3670) declaring State Highway 57 to be a limited access road - 26.8.1992 at 9.26 am

B372963.1 Notice pursuant to Section 93 Transit New Zealand Act 1989 that the portion of State Highway fronting the within land (or part of the within land) is a road for the purpose of the deposit of a plan of subdivision and the issuing of Certificate of Title for 1 Lot plus the balance subject to conditions set out therein - 26.7.1994 at 9.34 am

Subject to a right of way over part marked A on DP 79362 specified in Easement Certificate B436957.4 - 2.6.1995 at 9.05 am

The easements specified in Easement Certificate B436957.4 are subject to Section 243 (a) Resource Management Act 1991









Identifier WN30B/939

Land Registration District Wellington

Date Issued 29 May 1987

**Prior References** WN6B/1089

**Estate** Fee Simple

Area 7.7224 hectares more or less
Legal Description Lot 3 Deposited Plan 59207

**Registered Owners** 

Peter Young

### **Interests**

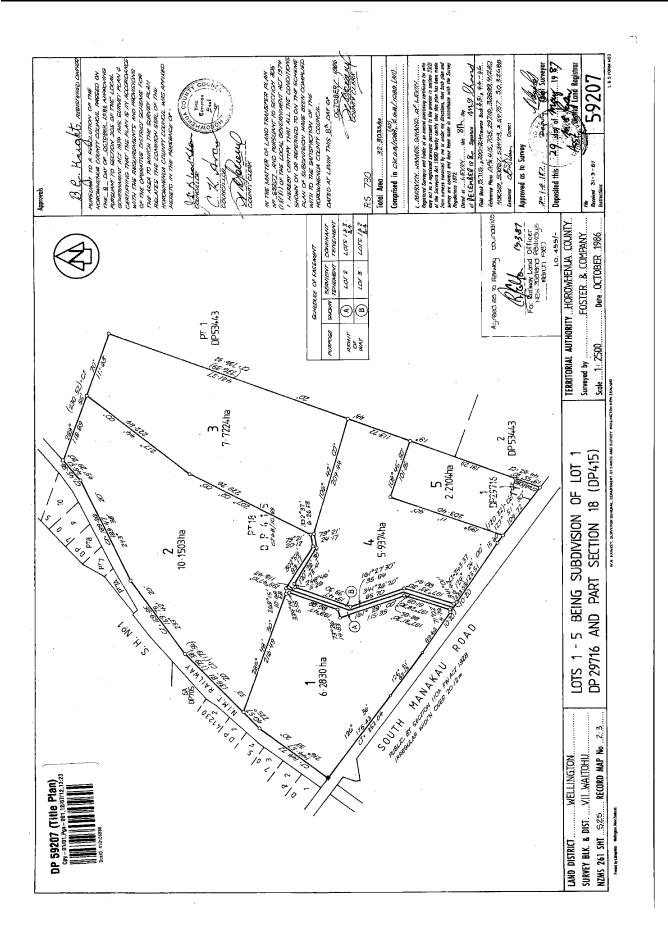
516880 Subject to the reservations as to Coal Gold and Silver

Appurtenant hereto is a right of way specified in Easement Certificate 853957.3 - 29.5.1987 at 9.44 am

Subject to a right of way over part marked B on DP 59207 specified in Easement Certificate 853957.3 - 29.5.1987 at 9.44 am

Appurtenant hereto are rights of way specified in Easement Certificate B180857.3 - 8.7.1991 at 10.51 am

The easements specified in Easement Certificate B180857.3 are subject to Section 309 (1) (a) Local Government Act 1974
10604228.1 Mortgage to Bank of New Zealand - 31.10.2016 at 4:28 pm









Identifier WN30B/942

Land Registration District Wellington

Date Issued 29 May 1987

**Prior References** WN9B/902

**Estate** Fee Simple

Area 4.2994 hectares more or less
Legal Description Lot 1 Deposited Plan 60994

**Registered Owners** 

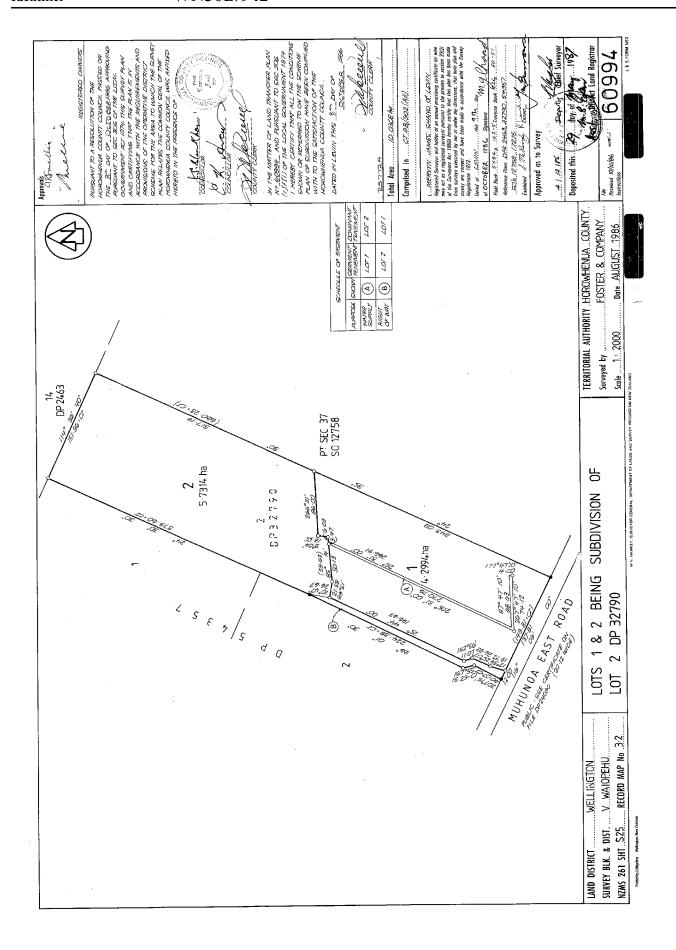
Tokonui Developments Limited

### **Interests**

Subject to Section 206 Land Act 1924

Subject to a right to water supply over part marked A on DP 60994 specified in Easement Certificate 853942.2 - 29.5.1987 at 9.15 am

Appurtenant hereto is a right of way specified in Easement Certificate 853942.2 - 29.5.1987 at 9.15 am 10874615.3 Mortgage to Bank of New Zealand - 1.9.2017 at 2:53 pm









Identifier WN30B/943

Land Registration District Wellington

Date Issued 29 May 1987

**Prior References** WN9B/902

**Estate** Fee Simple

Area 5.7314 hectares more or less
Legal Description Lot 2 Deposited Plan 60994

**Registered Owners** 

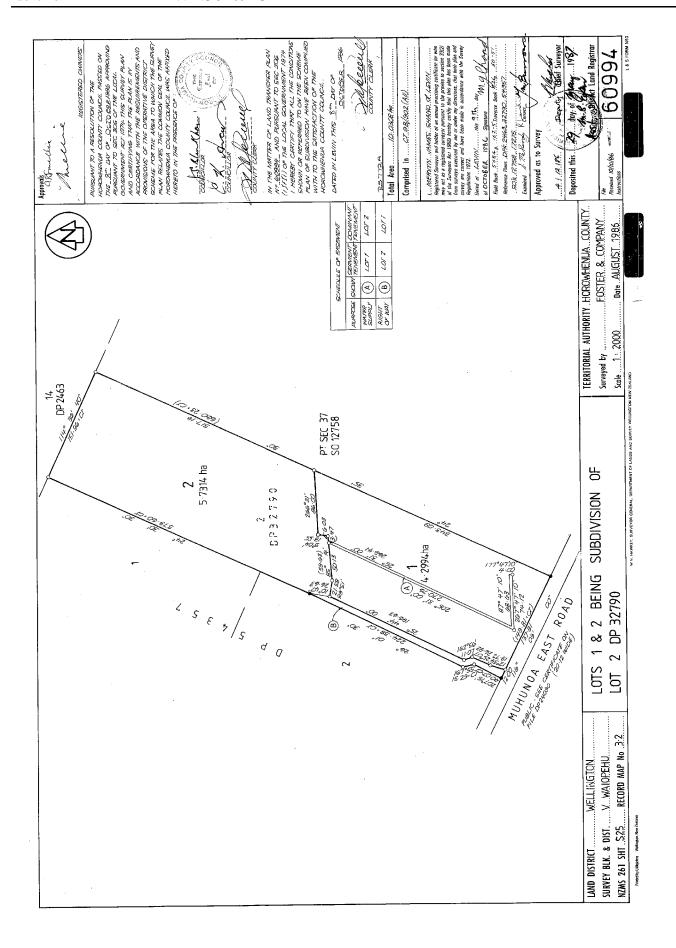
Tokonui Developments Limited

### **Interests**

Subject to Section 206 Land Act 1924

Appurtenant hereto is a right to water supply specified in Easement Certificate 853942.2 - 29.5.1987 at 9.15 am Subject to a right of way over part marked B on DP 60994 specified in Easement Certificate 853942.2 - 29.5.1987 at 9.15 am

10874615.3 Mortgage to Bank of New Zealand - 1.9.2017 at 2:53 pm









Identifier WN30D/831

**Land Registration District** Wellington **Date Issued** 16 July 1987

**Prior References** WN28D/356

**Estate** Fee Simple

Area 2.2057 hectares more or less

Legal Description Lot 1 Deposited Plan 59942

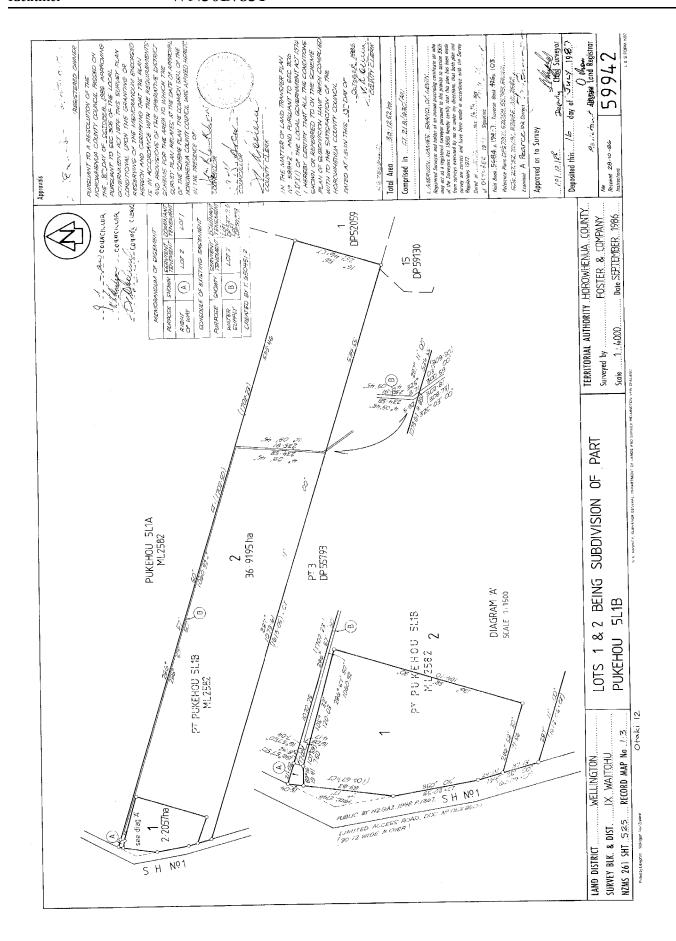
Purpose for use in connection with a road

**Registered Owners** Her Majesty the Queen

## Interests

053860.1 Gazette Notice declaring portion of No. 1 State Highway to be a limited access road - 10.9.1974 at 9.30 am Appurtenant hereto is a right of way as specified in Easement Certificate 863813.4 - 16.7.1987 at 2.40 pm

The easement specified in Easement Certificate 863813.4 is subject to Section 309 (1) (a) Local Government Act 1974 B646645.1 Crossing Place notice pursuant to Section 91 Transit New Zealand Act 1989 - 22.1.1998 at 1.34 pm









Identifier WN32C/938

Land Registration District Wellington

Date Issued 28 October 1988

**Prior References** WN30D/218

**Estate** Fee Simple

Area 6.7327 hectares more or less
Legal Description Lot 1 Deposited Plan 64531

**Registered Owners** 

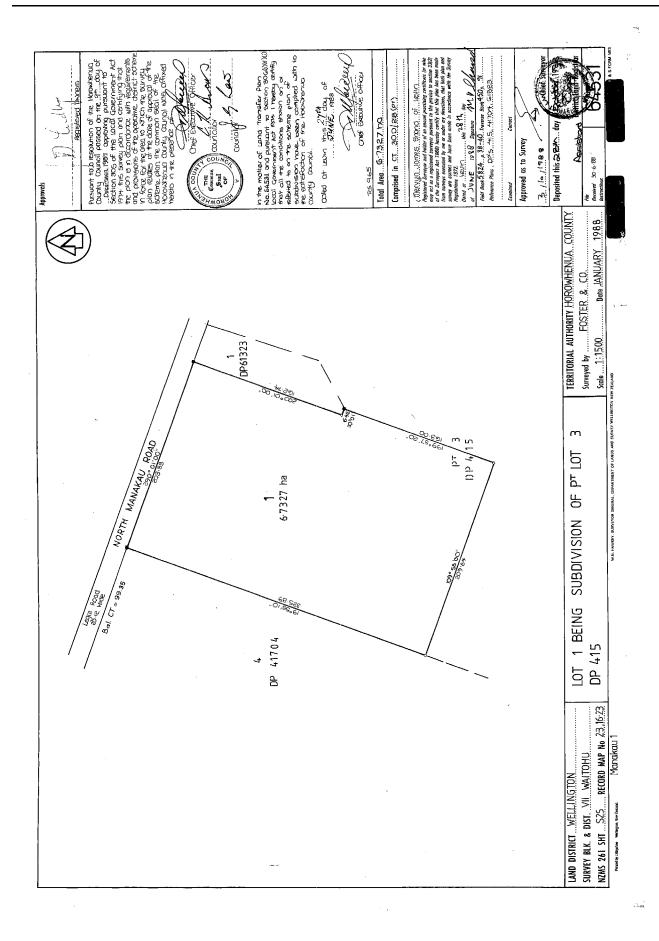
John Stuart Cudby and Marion Joyce Cudby

### **Interests**

Subject to the reservations as to coal, gold and silver as set out in Document 516880

B089808.1 Mortgage to Bank of New Zealand - 22.6.1990 at 9.02 am

Appurtenant hereto are rights to convey water created by Easement Instrument 8445701.1 - 23.4.2010 at 3:48 pm









Identifier WN33D/529

Land Registration District Wellington

Date Issued 21 December 1988

**Prior References** WN33D/280

**Estate** Fee Simple

Area 7.0550 hectares more or less

Legal Description Part Lot 2 Deposited Plan 59942

**Registered Owners** 

Trevor John Guy and Merie Christine Cannon

#### **Interests**

Subject to water supply rights over part marked B on DP 59942 created by Transfer 650451.2

053860.1 Gazette Notice declaring portion of State Highway No 1 to be a limited access road - 10.9.1974 at 9.30 am

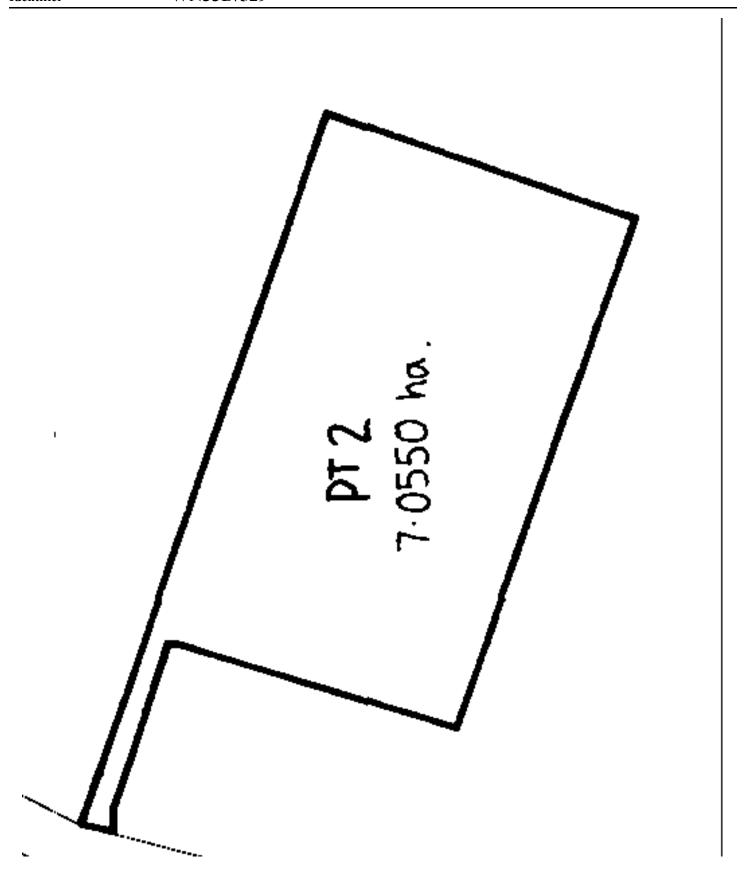
Subject to a right of way over part marked A on DP59942 specified in Easement Certificate 863813.4

The easement specified in Easement Certificate 863813.4 is subject to Section 309 (1) (a) Local Government Act 1974

B646644.1 Notice of authorised crossing place under Section 91 Transit New Zealand Act 1989 affecting State Highway 1 adjoining the within land - 22.1.1998 at 1.34 pm

8044760.2 Mortgage to Bank of New Zealand - 16.1.2009 at 12:49 pm

9877642.1 Compensation Certificate pursuant to Section 19 Public Works Act 1981 by Her Majesty the Queen - 24.10.2014 at 1:53 pm









Identifier WN36A/477

Land Registration District Wellington

Date Issued 24 January 1990

**Prior References** PROC 6123

**Estate** Fee Simple

Area 185 square metres more or less

Legal Description Section 1 Survey Office Plan 24047

**Registered Owners** 

Chorus New Zealand Limited

#### **Interests**

Subject to Section 27B State-Owned Enterprises Act 1986 (which provides for the resumption of land on the recommendation of the Waitangi Tribunal and which does not provide for third parties, such as the owner of the land, to be heard in relation to the making of any such recommendation)

Subject to Section 3 Petroleum Act 1937

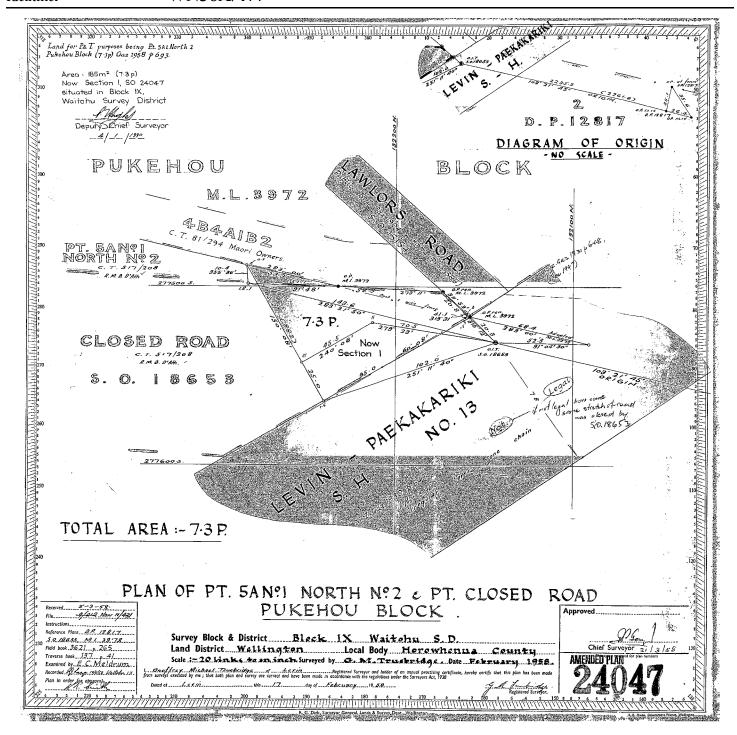
Subject to Section 8 Atomic Energy Act 1945

Subject to Section 3 Geothermal Energy Act 1953

Subject to Sections 6 and 8 Mining Act 1971

Subject to Sections 5 and 261 Coal Mines Act 1979

053860.1 Gazette Notice declaring potion No. 1 State Highway to be a limited access road - 10.9.1974 at 9.30 am









Identifier WN36C/91
Land Registration District Wellington

**Date Issued** 12 December 1989

**Prior References** WN20B/496

**Estate** Fee Simple

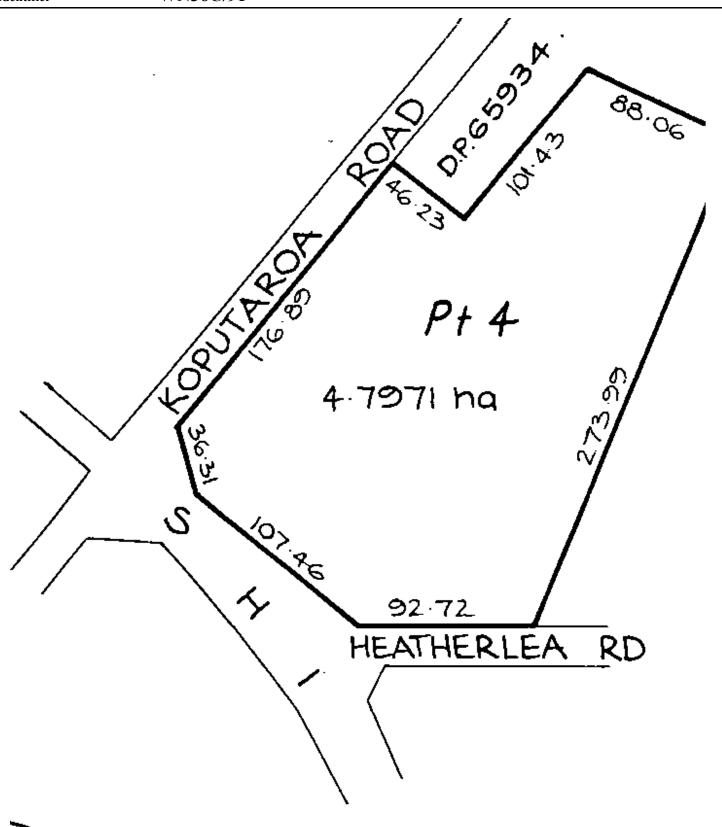
Area 4.7971 hectares more or less
Legal Description Part Lot 4 Deposited Plan 872

Purpose For use in connection with a Road

**Registered Owners**His Majesty the King

## Interests

A043839 Gazette Notice declaring the portion of No. 1 State Highway to be a Limited Access Road - 24.6.1974 at 9:05 am





**Search Copy** 



Identifier WN36C/865

Land Registration District Wellington

Date Issued 23 March 1990

**Prior References** WN21A/173

**Estate** Fee Simple

Area 7.2024 hectares more or less
Legal Description Lot 1 Deposited Plan 63980

**Registered Owners** 


James McDonnell Limited

### **Interests**

B250753.1 Gazette Notice (Gaz 1991 page 3670) declaring State Highway No 57 to be a limited access road - 26.8.1992 at 9.26 am

8570168.2 Mortgage to Rabobank New Zealand Limited - 1.9.2010 at 2:24 pm

12069793.1 Compensation Certificate pursuant to Section 19 Public Works Act 1981 by Her Majesty the Queen - 29.3.2021 at 7:00 am





**Search Copy** 



Identifier WN37A/229

Land Registration District Wellington

Date Issued 10 July 1990

Prior References WN30A/858

**Estate** Fee Simple

Area 2000 square metres more or less
Legal Description Lot 3 Deposited Plan 68623

**Registered Owners** 

Kerry Earl Woodmass, Cherrell Ann Woodmass and Thomas Charles Montague

### **Interests**

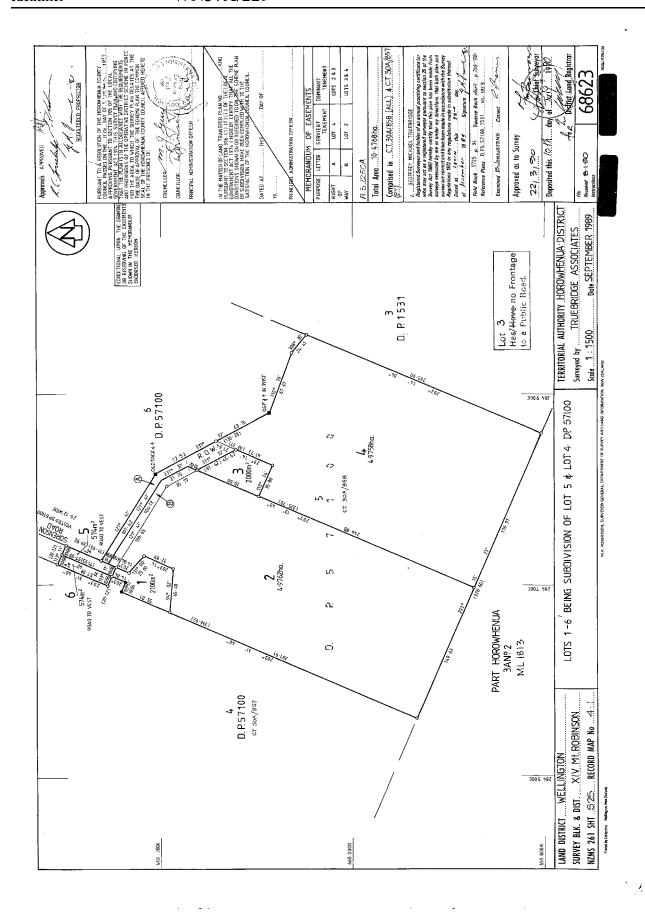
The within land has no frontage to a public road - see Resolution B093647.5

Subject to Section 59 Land Act 1948

Appurtenant hereto are rights of way specified in Easement Certificate B093647.7 - 10.7.1990 at 2.13 pm

The easements specified in Easement Certificate B093647.7 are subject to Section 309 (1) (a) Local Government Act 1974

5545894.3 Mortgage to ANZ Banking Group (New Zealand) Limited - 7.4.2003 at 9:00 am









Identifier WN37A/230

Land Registration District Wellington

Date Issued 10 July 1990

Prior References WN30A/858

**Estate** Fee Simple

Area 4.9758 hectares more or less
Legal Description Lot 4 Deposited Plan 68623

**Registered Owners** 

Hugh Pendril Bentall and Stephen James Bentall as to a 1/2 share

Lynne Frances Campbell, Brian Douglas Campbell and Malcolm Lawrence Walker as to a 1/2 share

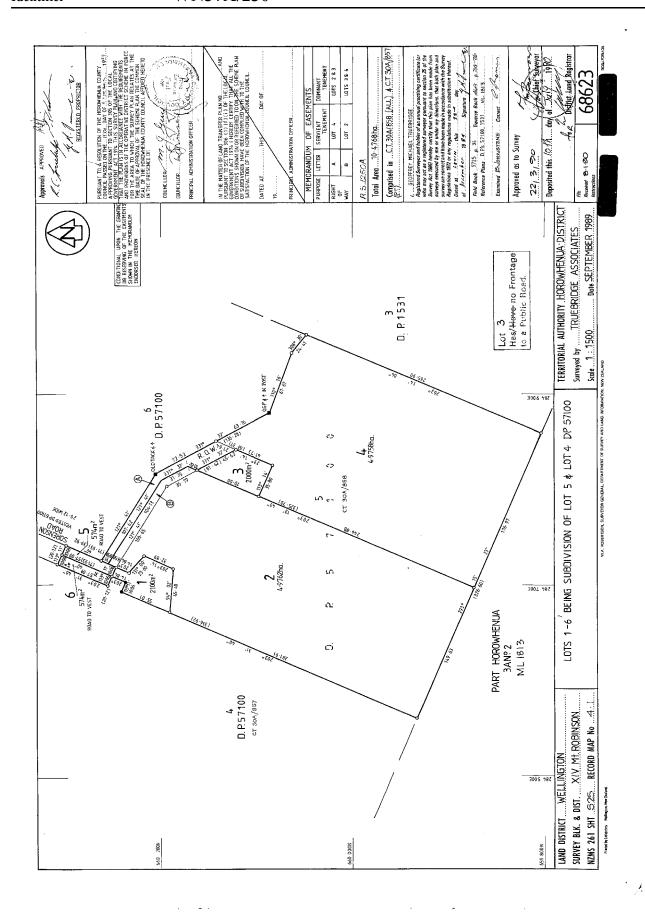
### **Interests**

Subject to Section 59 Land Act 1948

Subject to a right of way over part marked A on DP 68623 specified in Easement Certificate B093647.7 - 10.7.1990 at 2.13 pm

Appurtenant hereto is a right of way specified in Easement Certificate B093647.7 - 10.7.1990 at 2.13 pm

The easements specified in Easement Certificate B093647.7 are subject to Section 309 (1) (a) Local Government Act 1974 10491636.3 Mortgage to ANZ Bank New Zealand Limited - 12.8.2016 at 4:33 pm









Identifier WN37A/670

Land Registration District Wellington

Date Issued 29 August 1990

**Prior References** WN37A/231

**Estate** Fee Simple

Area 4.2977 hectares more or less
Legal Description Lot 2 Deposited Plan 69563

**Registered Owners** 

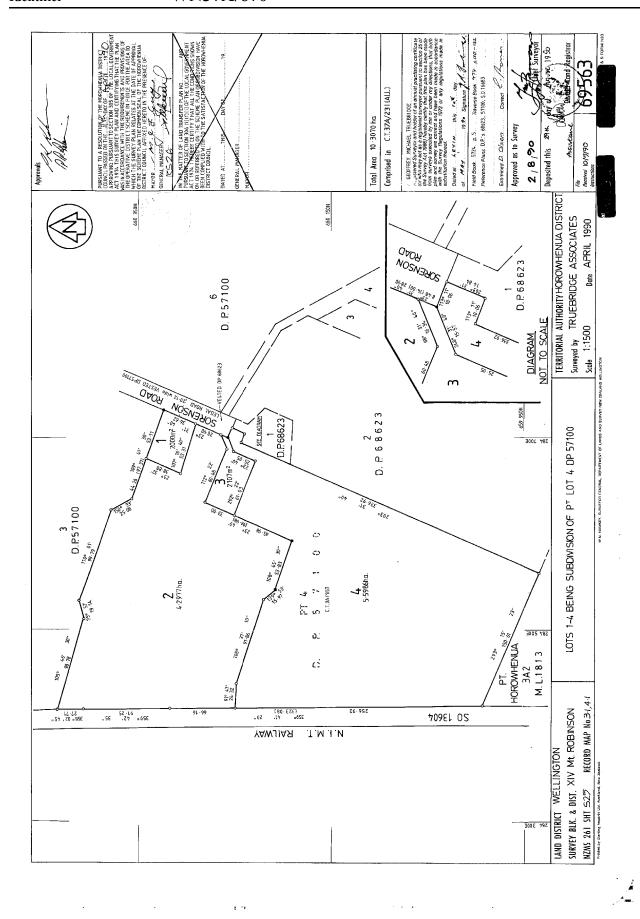
David Leslie Scott as to a 1/2 share Jierong Yang as to a 1/2 share

### **Interests**

Subject to Section 206 Land Act 1924

10445504.3 Mortgage to Westpac New Zealand Limited - 31.5.2016 at 3:23 pm

11730228.1 Compensation Certificate pursuant to Section 19 Public Works Act 1981 by Her Majesty the Queen - 2.4.2020 at  $4:16~\mathrm{pm}$ 





**Search Copy** 



Identifier WN37A/671

Land Registration District Wellington

Date Issued 29 August 1990

**Prior References** WN37A/231

**Estate** Fee Simple

Area 2107 square metres more or less

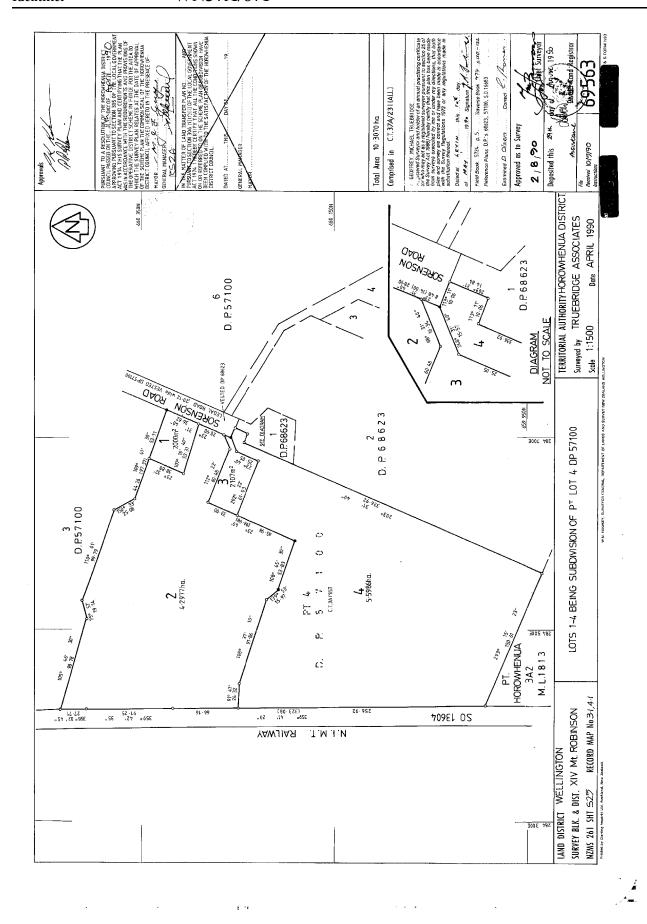
Legal Description Lot 3 Deposited Plan 69563

Purpose Use in connection with a road

**Registered Owners** Her Majesty the Queen

## **Interests**

Subject to Section 206 Land Act 1924









**Part-Cancelled** 

Identifier WN37B/865

Land Registration District Wellington

Date Issued 10 December 1990

**Prior References** WN32B/489

**Estate** Fee Simple

Area 6.9500 hectares more or less
Legal Description Lot 3 Deposited Plan 69970

**Registered Owners** 

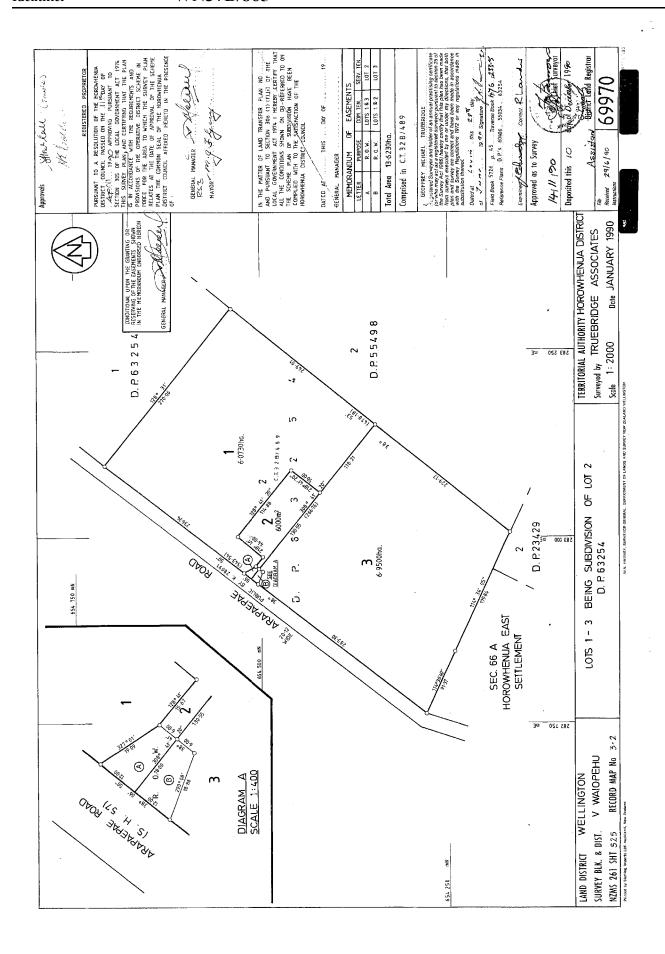
Macdougalls Orchard Limited

#### **Interests**

Appurtenant hereto is a right of way specified in Easement Certificate B134747.3 - 10.12.1990 at 10.27 am Subject to a right of way over part marked B on DP 69970 specified in Easement Certificate B134747.3 - 10.12.1990 at 10.27 am

The easements specified in Easement Certificate B134747.3 are subject to Section 309 (1) (a) Local Government Act 1974 B134904.1 Gazette Notice declaring part herein and hatched black hereon (204m²) acquired for road and vest in the Crown - 11.12.1990 at 9.20 am

B250753.1 Gazette Notice declaring the adjoining State Highway No 57 to be a limited access road - 26.8.1992 at 9.26 am 8357066.2 Partial Surrender of the right of way specified in Easement Certificate B134747.3 - 26.11.2009 at 3:17 pm 10400172.4 Mortgage to ANZ Bank New Zealand Limited - 22.4.2016 at 2:49 pm









Identifier WN38B/71

Land Registration District Wellington

Date Issued 08 July 1991

**Prior References** WN30B/938

**Estate** Fee Simple

Area 5.0605 hectares more or less
Legal Description Lot 1 Deposited Plan 68335

**Registered Owners** 

Peter Young

#### **Interests**

516880 Subject to the reservations as to Coal, Gold and Silver

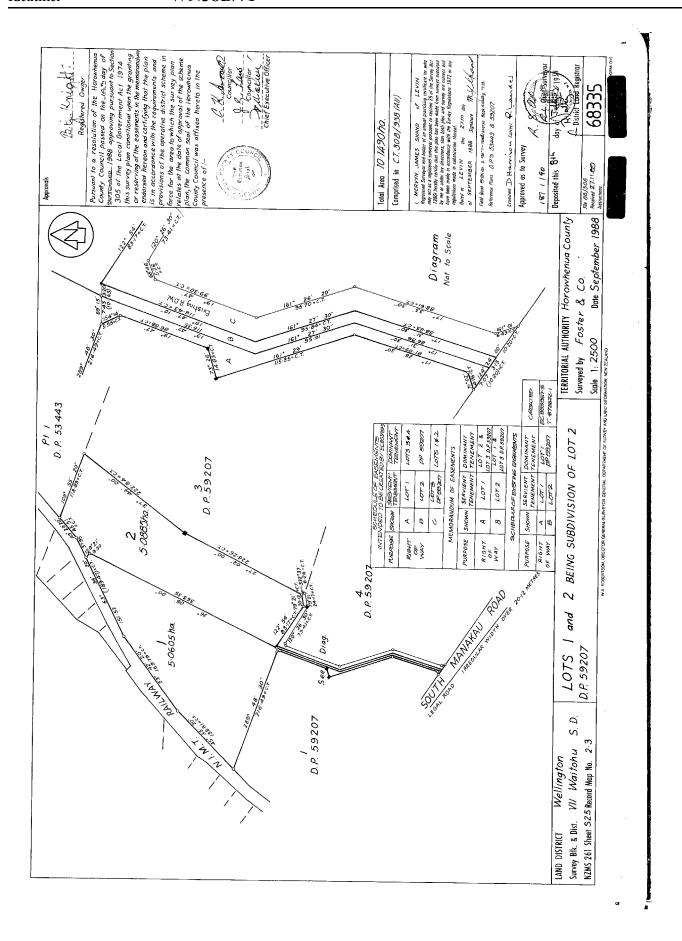
Subject to a right of way over part marked A on DP 68335 specified in Easement Certificate 853957.3 - 29.5.1987 at 9.44 am

Appurtenant hereto is a right of way specified in Easement Certificate 853957.3 - 29.5.1987 at 9.44 am

Subject to a right of way over part marked A on DP 68335 specified in Easement Certificate B180857.3 - 8.7.1991 at 10.51

Appurtenant hereto is a right of way specified in Easement Certificate B180857.3 - 8.7.1991 at 10.51 am

The easements specified in Easement Certificate B180857.3 are subject to Section 309 (1) (a) Local Government Act 1974 10604228.1 Mortgage to Bank of New Zealand - 31.10.2016 at 4:28 pm









Identifier WN38B/72

Land Registration District Wellington

Date Issued 08 July 1991

**Prior References** WN30B/938

**Estate** Fee Simple

Area 5.0885 hectares more or less
Legal Description Lot 2 Deposited Plan 68335

**Registered Owners** 

Peter Young

#### **Interests**

516880 Subject to the reservations as to Coal, Gold and Silver

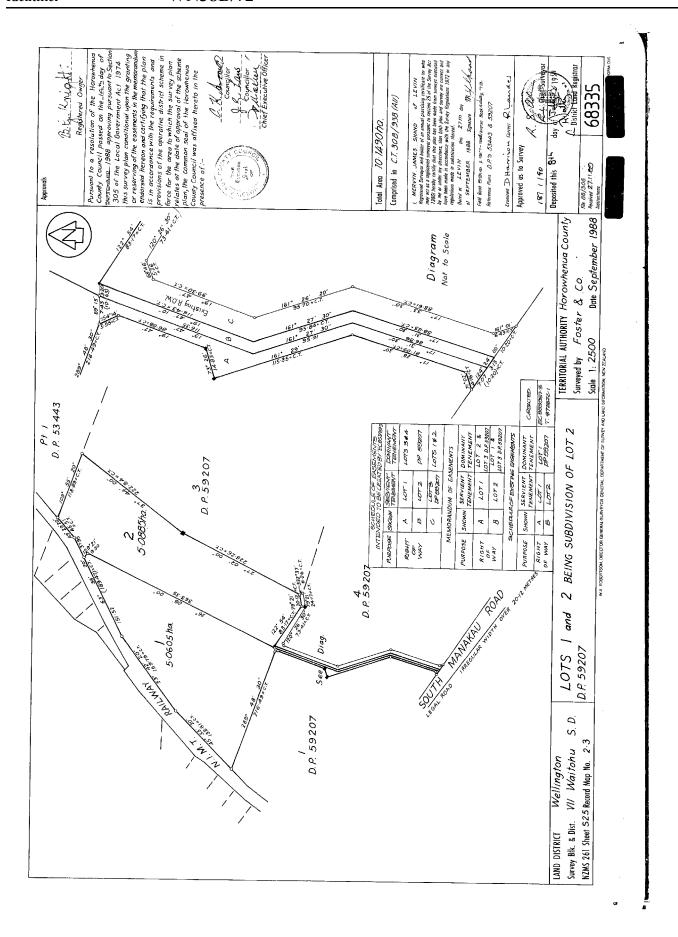
Subject to a right of way over part marked A on DP 68335 specified in Easement Certificate 853957.3 - 29.5.1987 at 9.44 am

Appurtenant hereto is a right of way specified in Easement Certificate 853957.3 - 29.5.1987 at 9.44 am

Appurtenant hereto is a right of way specified in Easement Certificate B180857.3 - 8.7.1991 at 10.51 am

Subject to a right of way over part marked B on DP 68335 specified in Easement Certificate B180857.3 - 8.7.1991 at 10.51 am

The easements specified in Easement Certificate B180857.3 are subject to Section 309 (1) (a) Local Government Act 1974 10604228.1 Mortgage to Bank of New Zealand - 31.10.2016 at 4:28 pm





**Search Copy** 



Identifier WN38C/466

Land Registration District Wellington

Date Issued 30 August 1990

**Prior References** WN14A/705

**Estate** Fee Simple

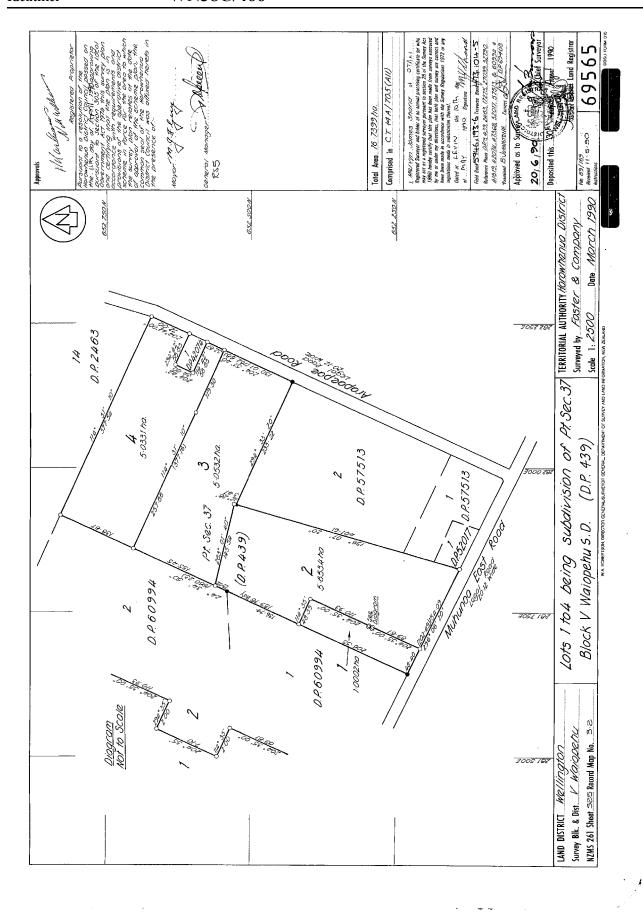
Area 5.0532 hectares more or less
Legal Description Lot 3 Deposited Plan 69565

**Registered Owners** 

Alan Philip MacArthur and Joy Margaret MacArthur

### **Interests**

B167278.1 Mortgage to Bank of New Zealand - 17.6.1991 at 2.50 pm





**Search Copy** 



Identifier WN38C/467

Land Registration DistrictWellingtonDate Issued30 August 1990

**Prior References** WN14A/705

**Estate** Fee Simple

Area 5.0331 hectares more or less
Legal Description Lot 4 Deposited Plan 69565

**Registered Owners** Sarah Ann Chapman

**Interests** 





**Search Copy** 



Identifier WN38D/58

Land Registration District Wellington

**Date Issued** 02 November 1990

**Prior References** 

WN194/182 WN5D/577

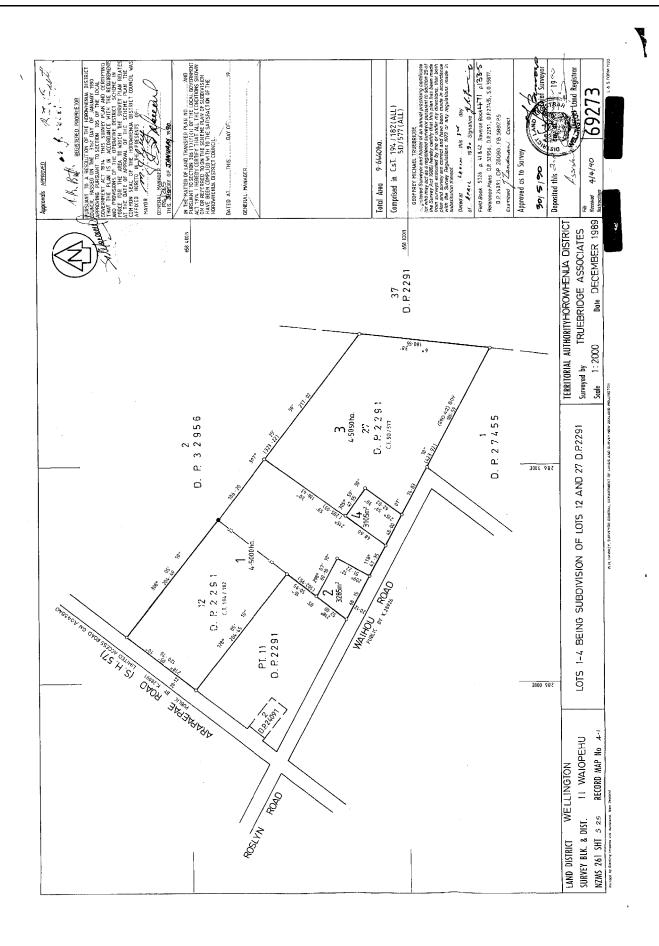
**Estate** Fee Simple

Area 4.5000 hectares more or less
Legal Description Lot 1 Deposited Plan 69273

**Registered Owners**DC & SK Sue Limited

### **Interests**

A043840 Gazette Notice declaring portion of No. 57 State Highway to be a limited access road - 24.6.1974 at 9.30 am









Identifier WN38D/60

Land Registration District Wellington

**Date Issued** 02 November 1990

**Prior References** 

WN5D/577

**Estate** Fee Simple

Area 4.5050 hectares more or less

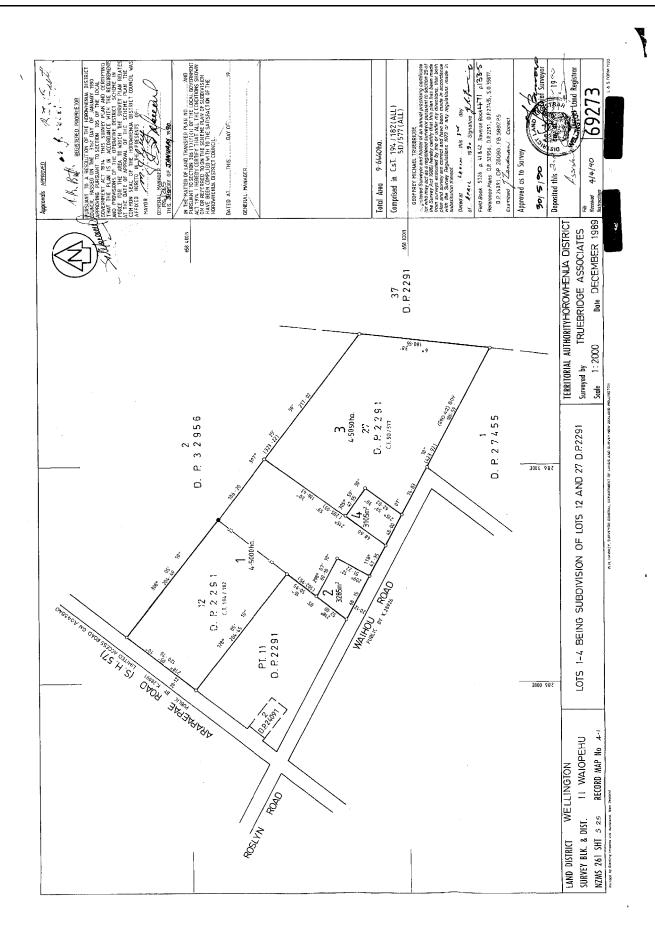
Legal Description Lot 3 Deposited Plan 69273

Purpose For use in connection with a road

**Registered Owners** Her Majesty the Queen

## Interests

12496075.1 Compensation Certificate pursuant to Section 19 Public Works Act 1981 by Her Majesty the Queen - 29.6.2022 at 7:00 am





**Search Copy** 



Identifier WN38D/61

Land Registration District Wellington

**Date Issued** 02 November 1990

**Prior References** WN5D/577

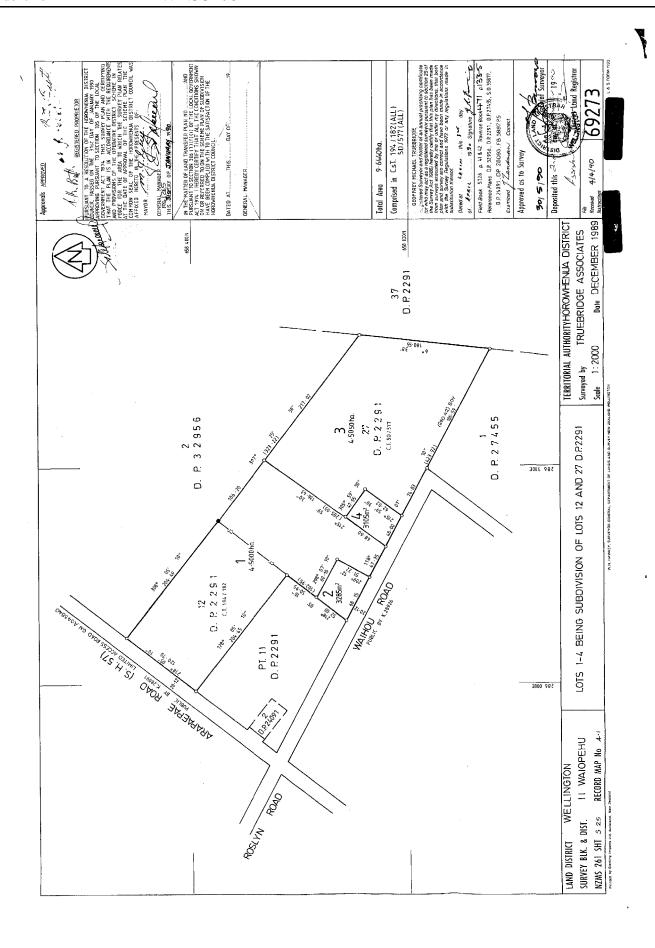
**Estate** Fee Simple

Area 3105 square metres more or less
Legal Description Lot 4 Deposited Plan 69273
Purpose For use in connection with a road

**Registered Owners** Her Majesty The Queen

## Interests

Fencing Covenant in Transfer B204436.1 - 15.11.1991 at 10.37 am









Identifier WN38D/252

Land Registration District Wellington

**Date Issued** 03 December 1990

**Prior References** WN30B/940

**Estate** Fee Simple

Area 7415 square metres more or less

Legal Description Lot 1 Deposited Plan 70411

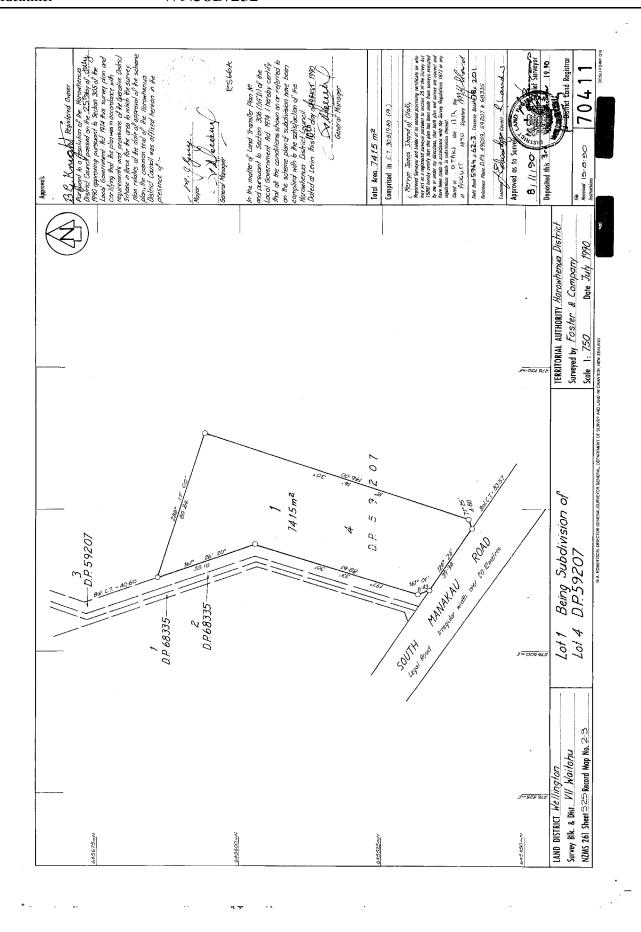
Purpose for use in connection with a road

**Registered Owners** Her Majesty The Queen

## **Interests**

516880 Subject to the reserverations as to coal, gold and silver

Appurtenant hereto are rights of way specified in Easement Certificate 853957.3 - 29.5.1987 at 9:44 am









Identifier WN38D/253

Land Registration District Wellington

Date Issued 03 December 1990

**Prior References** WN30B/940

**Estate** Fee Simple

Area 5.1959 hectares more or less
Legal Description Part Lot 4 Deposited Plan 59207

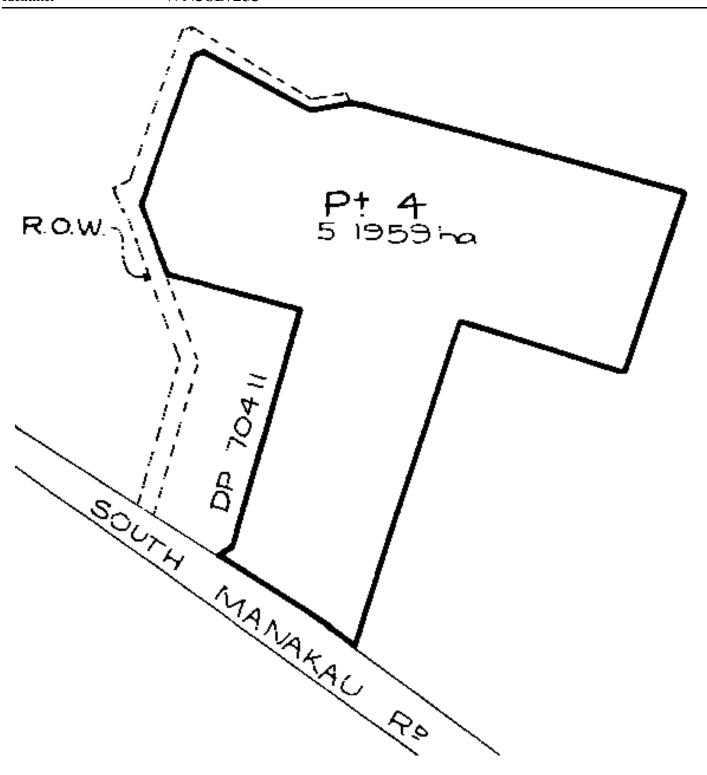
**Registered Owners** 

Bryan Luxford Bishop and Leah Pluma Bishop

### **Interests**

516880 Subject to the reservations as to Coal, Gold and Silver

Appurtenant hereto are rights of way as specified in Easement Certificate 853957.3 - 29.5.1987 at 9.44 am Subject to a water supply right over part marked A DP 89256 created by Transfer B797275.1 - 14.8.2000 at 3.16 pm 9161544.2 Mortgage to ANZ National Bank Limited - 30.8.2012 at 12:42 pm









Identifier WN39A/456

Land Registration District Wellington

Date Issued 19 March 1991

**Prior References** WN32B/852

**Estate** Fee Simple

Area 7.6946 hectares more or less

Legal Description Lot 1 Deposited Plan 69689

Purpose for use in connection with road

**Registered Owners** Her Majesty The Queen

### Interests

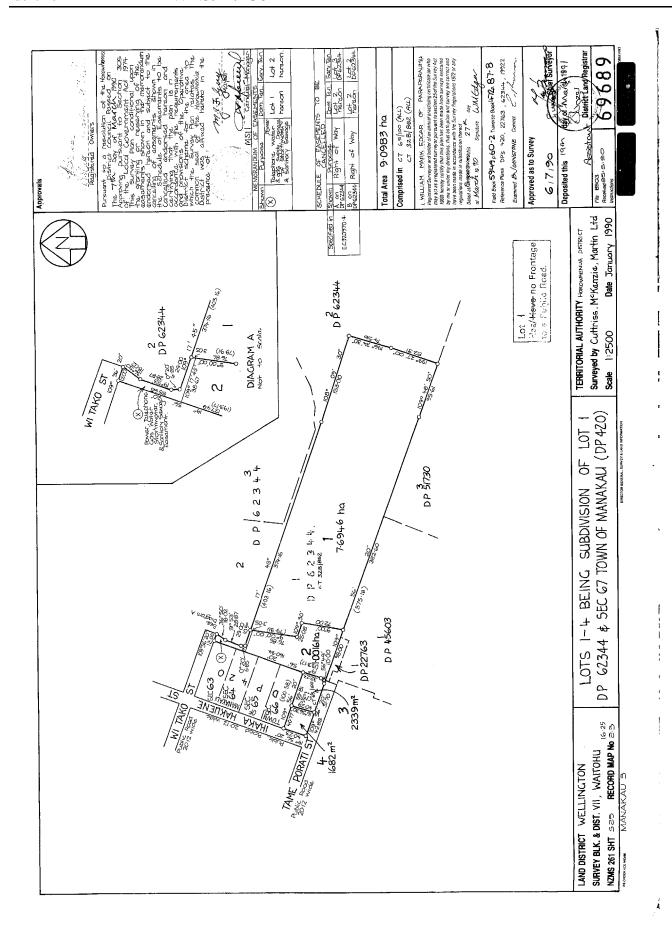
The within land has no frontage to a legal road - see resolution B149950.2

516880 Reservations as to Coal, Gold and Silver

Appurtenant hereto is a right to convey water and gas supply, right to drain water, stormwater and sewage and right to transmit power and telephone specified in Easement Certificate B149950.8 - 19.3.1991 at 11.15 am

The easements specified in Easement Certificate B149950.8 are subject to Section 309 (1) (a) Local Government Act 1974

Appurtenant hereto is a right of way created by Transfer B794007.8 - 21.7.2000 at 3.11 pm









Identifier WN39D/39

Land Registration DistrictWellingtonDate Issued19 March 1991

**Prior References** WN119/162

**Estate** Fee Simple

Area 18.0130 hectares more or less
Legal Description Lot 2 Deposited Plan 71290

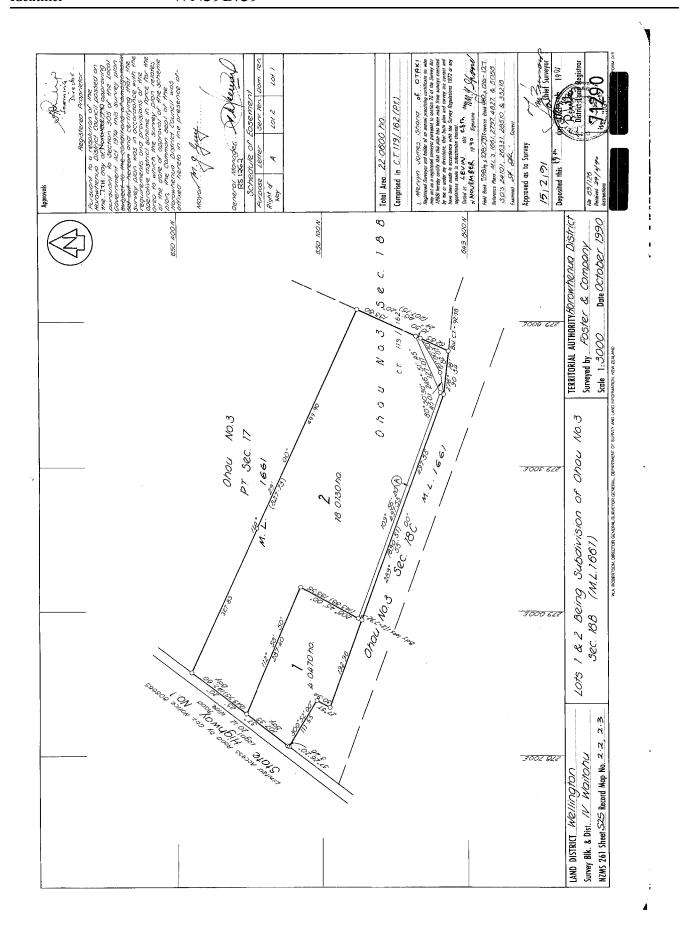
**Registered Owners** 

Jimmy Young, Jane Young and Stephen Soo

### **Interests**

806665 Gazette Notice declaring portion of No. 1 State Highway (Awapuni-Bluff) to be a limited access road - 18.11.1969 at 1.31 pm

Subject to a right of way over part marked A on DP 71290 specified in Easement Certificate B149975.3 - 19.3.1991 at 11.39 am





**Search Copy** 



Identifier WN39D/601

Land Registration District Wellington

Date Issued 28 May 1991

**Prior References** WN25D/670

**Estate** Fee Simple

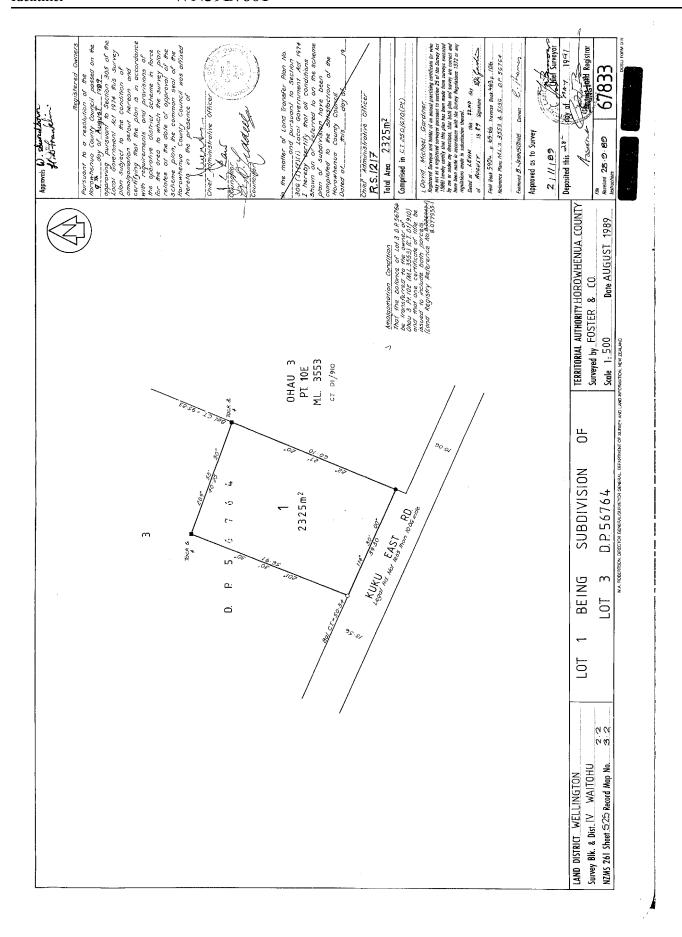
Area 2325 square metres more or less
Legal Description Lot 1 Deposited Plan 67833

**Registered Owners** 

Nigel Charles Beaton as to a 1/2 share Esther Jane Burns as to a 1/2 share

### **Interests**

 $12539420.1\ Compensation\ Certificate\ pursuant\ to\ Section\ 19\ Public\ Works\ Act\ 1981\ by\ Her\ Majesty\ the\ Queen-22.8.2022\ at\ 1:38\ pm$ 









Identifier WN40C/77

Land Registration District Wellington

Date Issued 22 November 1991

**Prior References** WN26A/429

**Estate** Fee Simple

Area 5.5800 hectares more or less
Legal Description Lot 1 Deposited Plan 73153

**Registered Owners** 

Robin Francis Wildbore, Lisa Jane Wildbore and Todd Whitehouse Trustees Limited

#### **Interests**

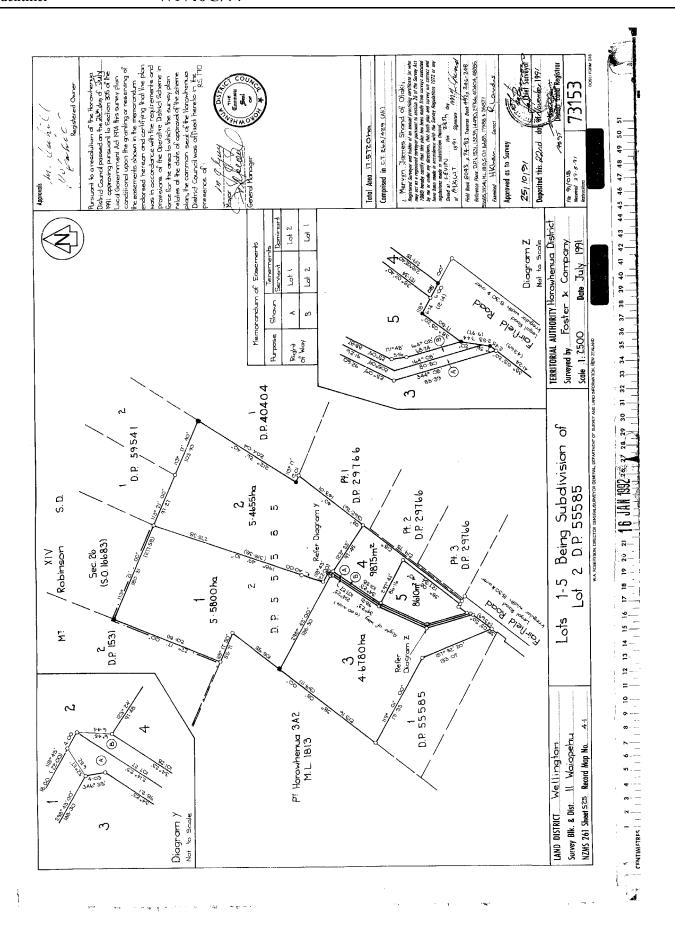
Subject to Section 206 Land Act 1924

Appurtenant hereto is a right of way specified in Easement Certificate B205793.3 - 22.11.1991 at 1.43 pm Subject to a right of way over part marked A on DP 73153 specified in Easement Certificate B205793.3 - 22.11.1991 at 1.43 pm

The easements specified in Easement Certificate B205793.3 are subject to Section 309 (1) (a) Local Government Act 1974 Land Covenant in Transfer B211114.1 - 20.12.1991 at 9.58 am

8643302.3 Mortgage to Bank of New Zealand - 29.11.2010 at 12:51 pm

11778109.1 Compensation Certificate pursuant to Section 19 Public Works Act 1981 by Her Majesty The Queen - 18.6.2020 at 1:19 pm









Identifier WN40C/78

Land Registration District Wellington

Date Issued 22 November 1991

**Prior References** WN26A/429

**Estate** Fee Simple

Area 5.4655 hectares more or less
Legal Description Lot 2 Deposited Plan 73153

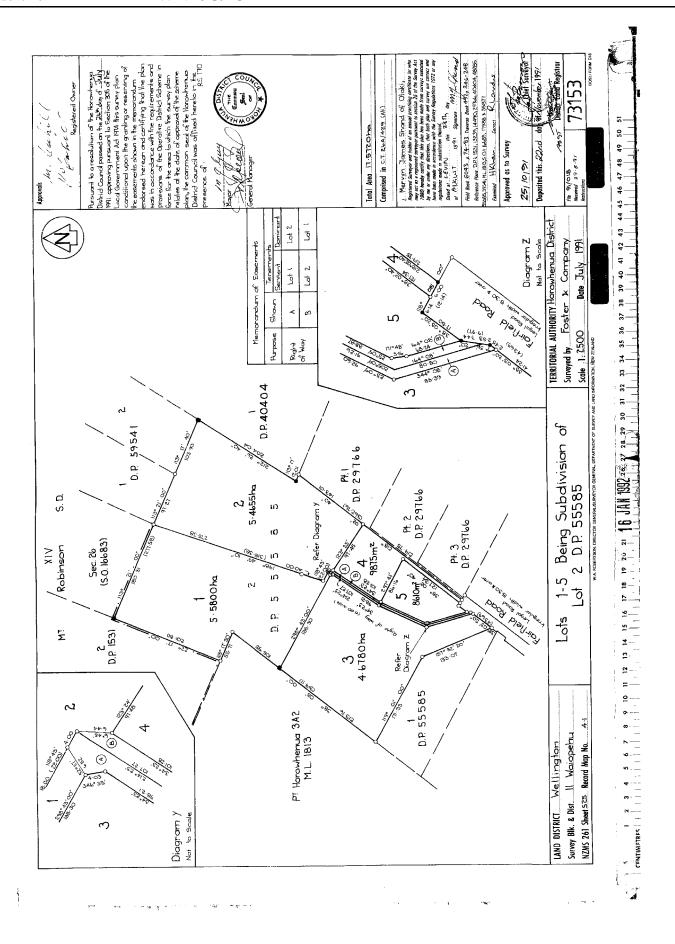
**Registered Owners** Alistair Bruce Haig

### **Interests**

Subject to Section 206 Land Act 1924

Appurtenant hereto is a right of way specified in Easement Certificate B205793.3 - 22.11.1991 at 1.43 pm Subject to a right of way over part marked B on DP 73153 specified in Easement Certificate B205793.3 - 22.11.1991 at 1.43 pm

The easements specified in Easement Certificate B205793.3 are subject to Section 309 (1) (a) Local Government Act 1974 Land Covenant in Transfer B211114.1 - 20.12.1991 at 9.58 am









Identifier WN40D/73

Land Registration District Wellington

**Date Issued** 15 November 1991

**Prior References** WN35C/21

**Estate** Fee Simple

**Area** 43.4451 hectares more or less

Legal Description Part Manawatu Kukutauaki 4E3 2B Block

**Registered Owners** 

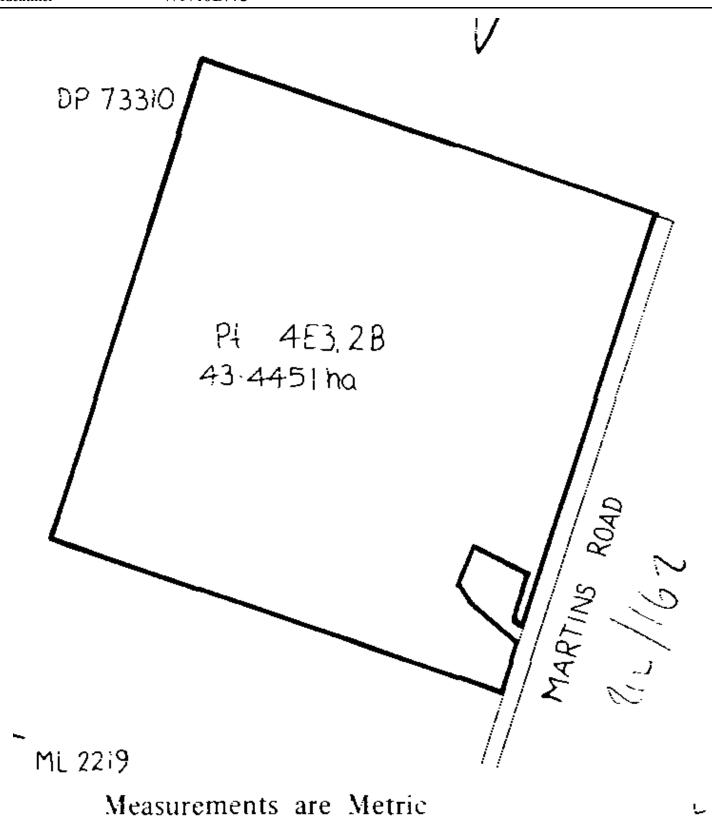
Andrew Thomas Martin, Alexandria Helen Nichengen-Nyo Martin, Nathan Stuart Craig Howell and Elizabeth Buist

### **Interests**

806665 Gazette Notice declaring portion of State Highway 1 (Awapuni- Bluff) to be a limited access road - (See B200987.1)

9836299.6 Mortgage to Rabobank New Zealand Limited - 31.3.2015 at 4:49 pm

11776869.1 Compensation Certificate pursuant to Section 19 Public Works Act 1981 by Her Majesty the Queen - 17.6.2020 at 11:42 am





**Search Copy** 



Identifier WN40D/730

Land Registration District Wellington

Date Issued 10 February 1992

Prior References WN12B/1381

**Estate** Fee Simple

Area 1.1059 hectares more or less

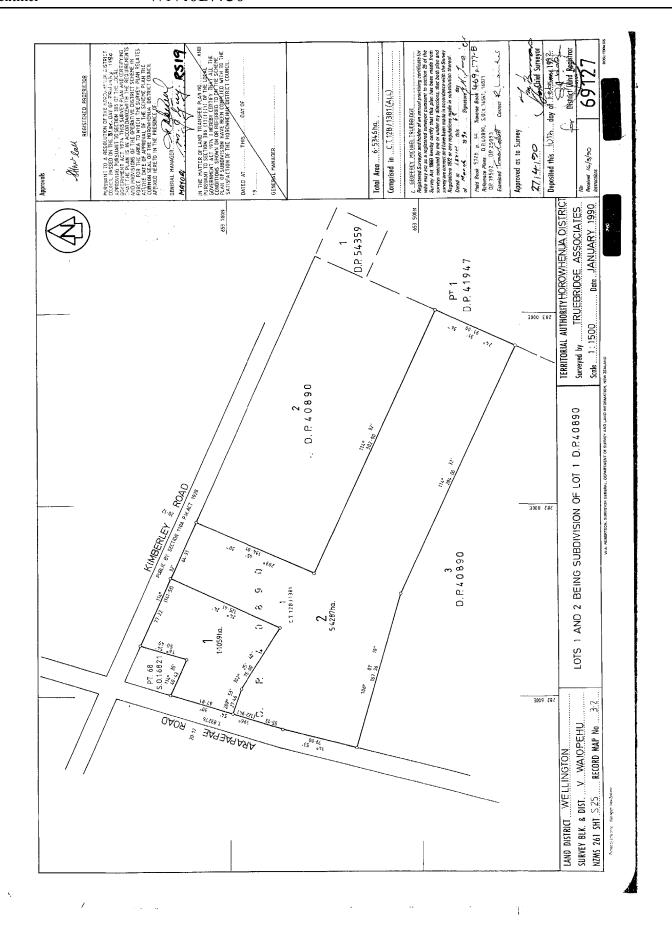
Legal Description Lot 1 Deposited Plan 69127

Purpose for use in connection with road

**Registered Owners** Her Majesty The Queen

## **Interests**

Subject to stormwater drainage rights over part marked A on DP 74950 created by Transfer B317869.1 - 8.11.1993 at 10.19 am





**Search Copy** 



Identifier WN40D/731

Land Registration District Wellington

Date Issued 10 February 1992

Prior References WN12B/1381

**Estate** Fee Simple

Area 5.4287 hectares more or less

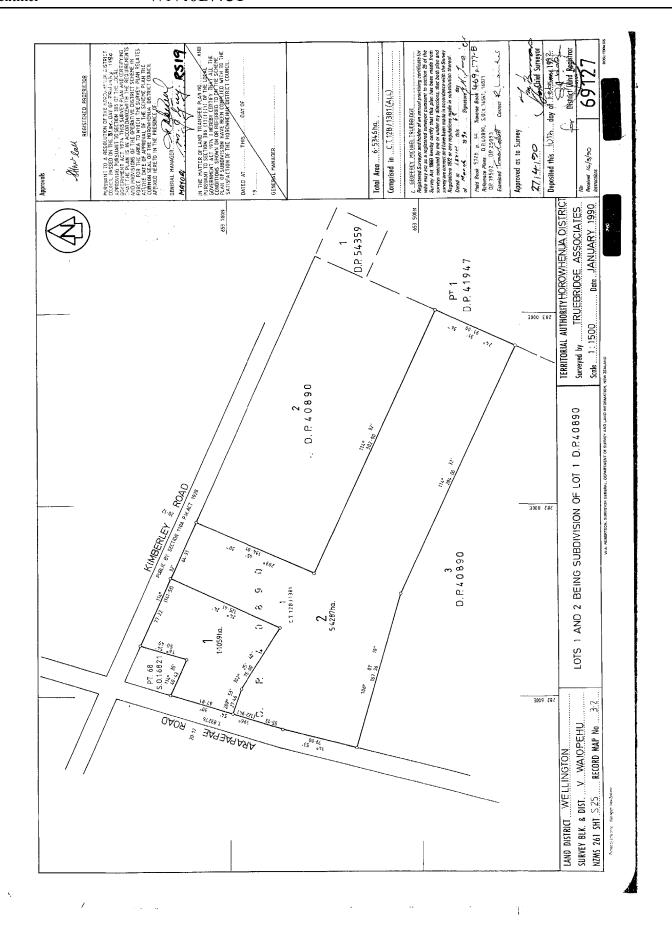
Legal Description Lot 2 Deposited Plan 69127

Purpose for use in connection with a road

**Registered Owners** Her Majesty The Queen

### Interests

Appurtenant hereto are stormwater drainage rights created by Transfer B317869.1 - 8.11.1993 at 10.19 am









Identifier WN42B/3

Land Registration District Wellington

**Date Issued** 13 November 1992

**Prior References** WN32C/939

**Estate** Fee Simple

Area 17.6646 hectares more or less
Legal Description Part Lot 3 Deposited Plan 415

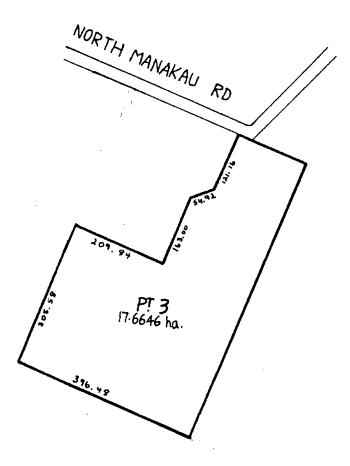
Registered Owners

Maple Securities Limited

### **Interests**

Subject to the reservations as to coal, gold and silver as set out in Document 516880











Identifier WN43B/167

Land Registration District Wellington

Date Issued 26 August 1993

**Prior References** 

WN20A/31 WN20A/32

**Estate** Fee Simple

Area 5.2268 hectares more or less
Legal Description Lot 2 Deposited Plan 76096

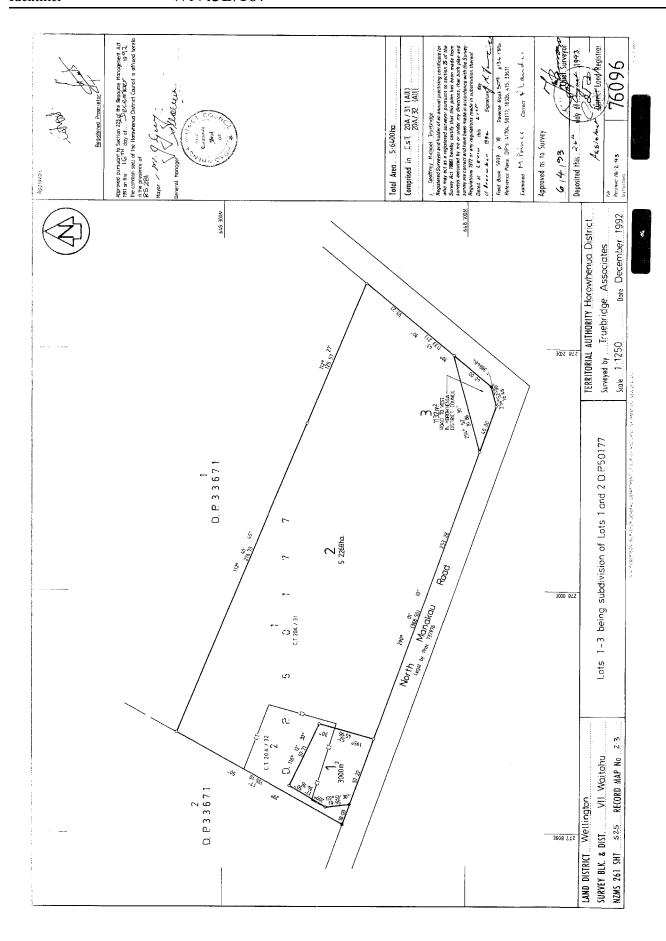
**Registered Owners** 

Greg Spicer Trustee Limited, Roy Young and Norman Young

### **Interests**

Subject to Section 5 Coal Mines Act 1979
Subject to Section 8 Mining Act 1971

5757319.6 Mortgage to The National Bank of New Zealand Limited - 8.10.2003 at 9:00 am









Identifier WN43C/180

Land Registration District Wellington

Date Issued 28 October 1993

**Prior References** WN12A/1015

**Estate** Fee Simple

Area 5.9591 hectares more or less
Legal Description Lot 2 Deposited Plan 77284

**Registered Owners** 

Robin George Croot, Wendy Therese Croot and Cullinane Steele Trustees (2020) Limited

### **Interests**

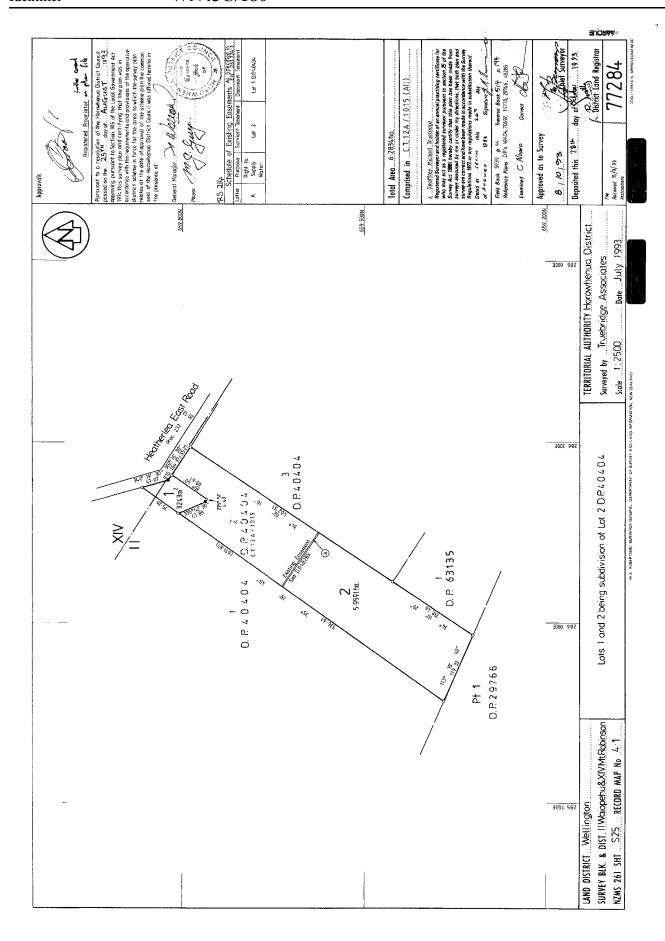
Appurtenant hereto are water rights created by Transfer 356038

Subject to the reservations as to Coal, Gold and Silver as set out in No.516880

Appurtenant hereto are water rights specified in Easement Certificate 261724.1

Subject to water rights over part marked A on DP 77284 specified in Easement Certificate 261724.1

Appurtenant hereto are water rights specified in Easement Certificate 261724.2









Identifier WN43D/742

Land Registration District Wellington

**Date Issued** 11 November 1994

**Prior References** WN36C/866

**Estate** Fee Simple

Area 7.1840 hectares more or less
Legal Description Lot 2 Deposited Plan 77522

**Registered Owners** 

James McDonnell Limited

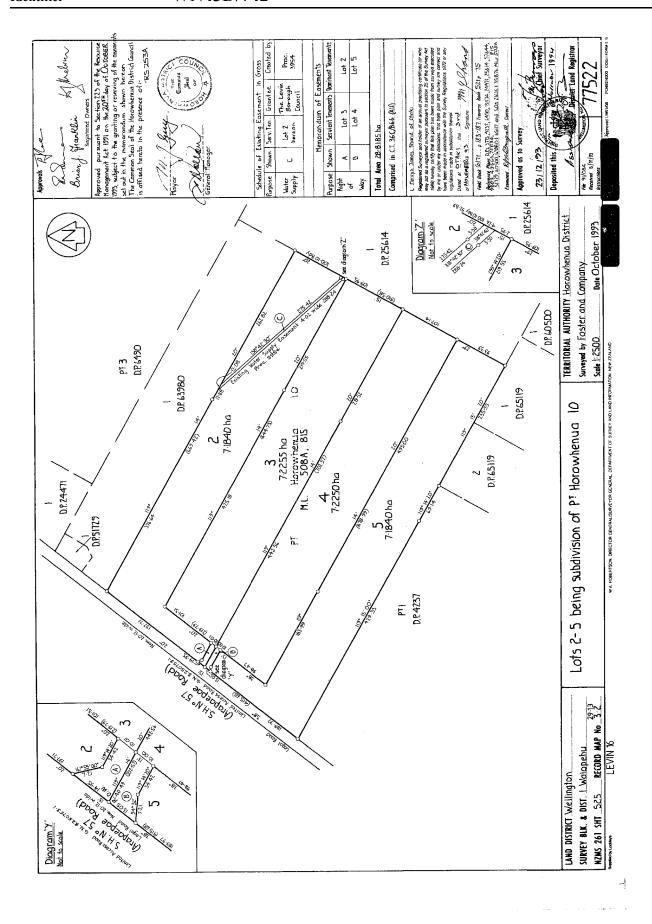
#### **Interests**

The within land has no frontage to a legal road - see Resolution B405027.2

B250753.1 Gazette Notice (Gaz 1991 page 3670) declaring State Highway No. 57 to be a limited access road - 26.8.1992 at 9.26 am

Appurtenant hereto are rights of way specified in Easement Certificate B405027.4 - 11.11.1994 at 9.06 am

The easements specified in Easement Certificate B405027.4 are subject to Section 243 (a) Resource Management Act 1991









Identifier WN43D/743

Land Registration District Wellington

Date Issued 11 November 1994

**Prior References** WN36C/866

**Estate** Fee Simple

Area 7.2255 hectares more or less
Legal Description Lot 3 Deposited Plan 77522

**Registered Owners** 

James McDonnell Limited

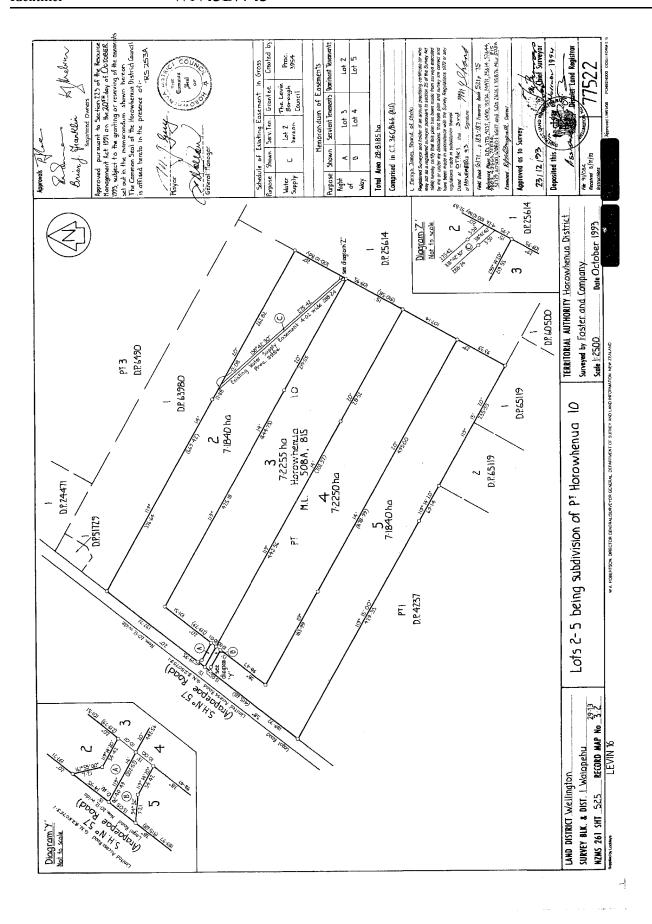
#### **Interests**

B250753.1 Gazette Notice (Gaz 1991 page 3670) declaring State Highway No. 57 to be a limited access road - 26.8.1992 at 9.26 am

Subject to a right of way over part marked A on DP 77522 specified in Easement Certificate B405027.4 - 11.11.1994 at 9.06 am

Appurtenant hereto is a right of way specified in Easement Certificate B405027.4 - 11.11.1994 at 9.06 am

The easements specified in Easement Certificate B405027.4 are subject to Section 243 (a) Resource Management Act 1991









Identifier WN43D/744

Land Registration District Wellington

**Date Issued** 11 November 1994

**Prior References** WN36C/866

**Estate** Fee Simple

Area 7.2250 hectares more or less
Legal Description Lot 4 Deposited Plan 77522

**Registered Owners** 

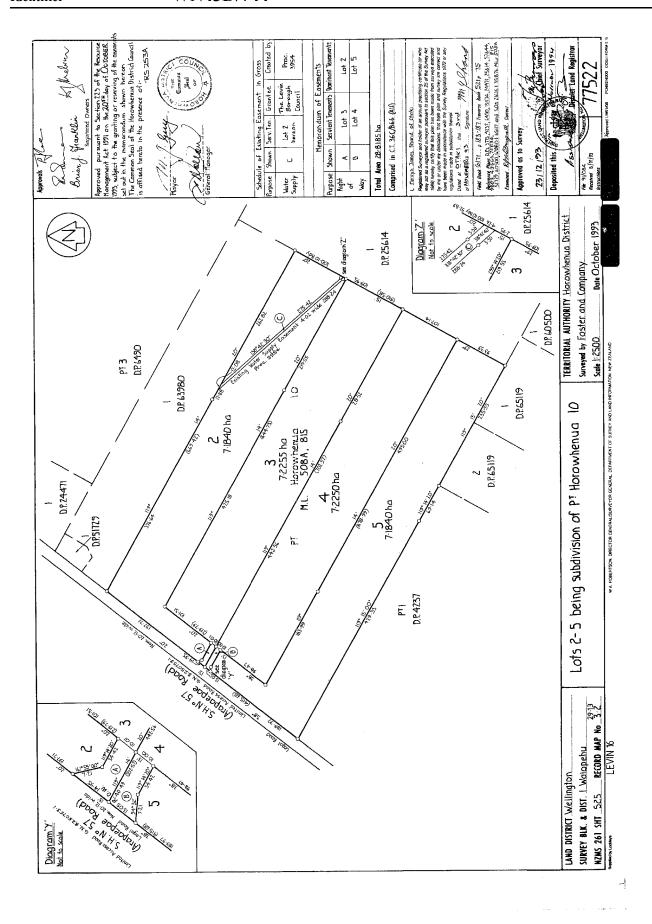
James McDonnell Limited

#### **Interests**

B250753.1 Gazette Notice (Gaz 1991 page 3670) declaring State Highway No. 57 to be a limited access road - 26.8.1992 at 9.26 am

Subject to a right of way over part marked B on DP 77522 specified in Easement Certificate B405027.4 - 11.11.1994 at 9.06 am

The easements specified in Easement Certificate B405027.4 are subject to Section 243 (a) Resource Management Act 1991 8570168.2 Mortgage to Rabobank New Zealand Limited - 1.9.2010 at 2:24 pm









Identifier WN43D/745

Land Registration District Wellington

Date Issued 11 November 1994

Driar Dafaranaas

**Prior References** WN36C/866

**Estate** Fee Simple

Area 7.1840 hectares more or less
Legal Description Lot 5 Deposited Plan 77522

**Registered Owners** 

James McDonnell Limited

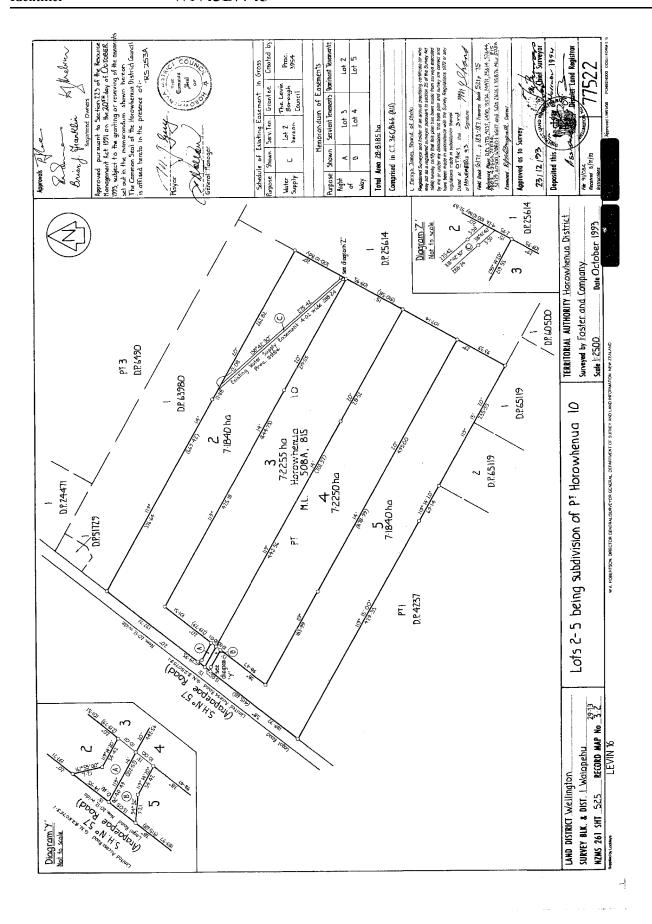
#### **Interests**

The within land has no frontage to a legal road - see Resolution B405027.2

B250753.1 Gazette Notice (Gaz 1991 page 3670) declaring State Highway No. 57 to be a limited access road - 26.8.1992 at 9.26 am

Appurtenant hereto is a right of way specified in Easement Certificate B405027.4 - 11.11.1994 at 9.06 am

The easements specified in Easement Certificate B405027.4 are subject to Section 243 (a) Resource Management Act 1991 8570168.2 Mortgage to Rabobank New Zealand Limited - 1.9.2010 at 2:24 pm





**Search Copy** 



Identifier WN44A/188

Land Registration District Wellington

Date Issued 31 January 1994

**Prior References** WN41B/861

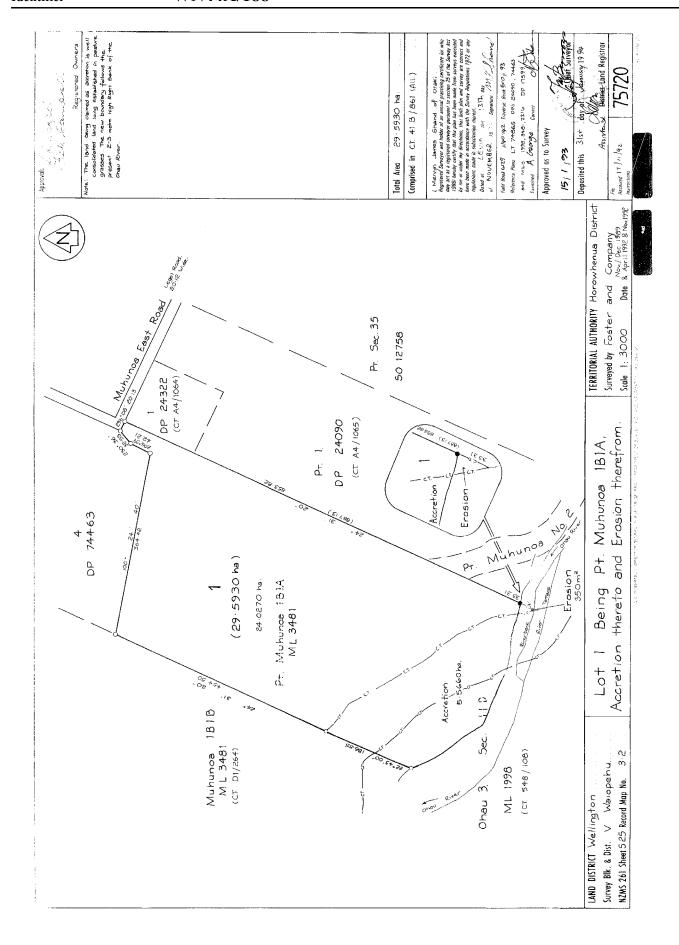
**Estate** Fee Simple

Area 29.5930 hectares more or less Legal Description Lot 1 Deposited Plan 75720

**Registered Owners** 

Wayne Bishop Builder Limited

**Interests** 









Identifier WN44D/213

Land Registration District Wellington

**Date Issued** 15 November 1999

**Prior References** 

WN6C/288

**Estate** Fee Simple

Area 3.6501 hectares more or less

Legal Description Purpose Part Lot 1 Deposited Plan 29766

for use in connection with a road

Registered Owners
Her Majesty The Queen

### **Interests**

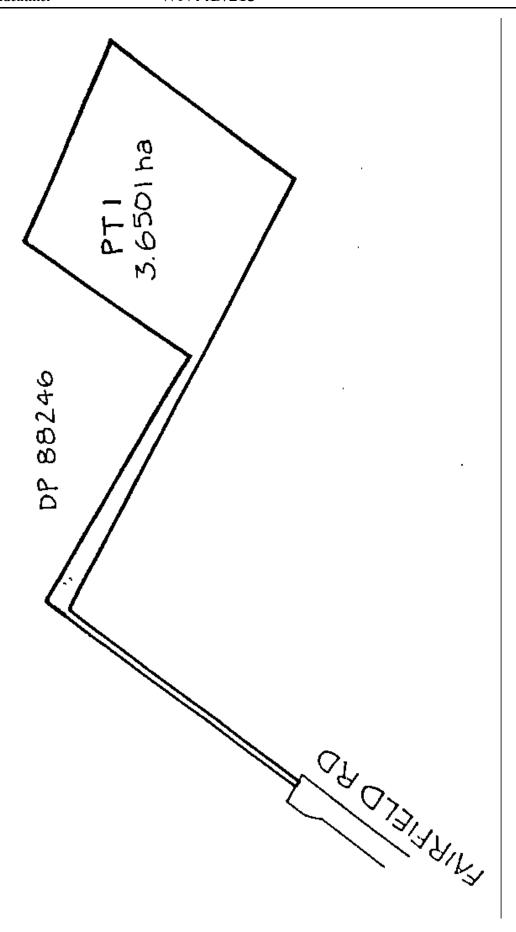
Subject to Section 206 Land Act 1924

Appurtenant hereto are rights of way and water, electric power and telephone rights specified in Easement Certificate 761081 - 15.10.1968 at 11.13 am

Subject to a right of way and to water, electric power and telephone rights over part marked A on DP 88246 specified in Easement Certificate 761081 - 15.10.1968 at 11.13 am

Subject to a right of way and a right to supply electricity and to telecommunications and water rights over part marked D on DP 88246 created by Transfer B754520.3 - 15.11.1999 at 9.15 am

The easements created by Transfer B754520.3 are subject to Section 243 (a) Resource Management Act 1991





**Search Copy** 



Identifier WN44D/400

Land Registration District Wellington

Date Issued 29 April 1994

**Prior References** WN34A/496

**Estate** Fee Simple

Area 4000 square metres more or less

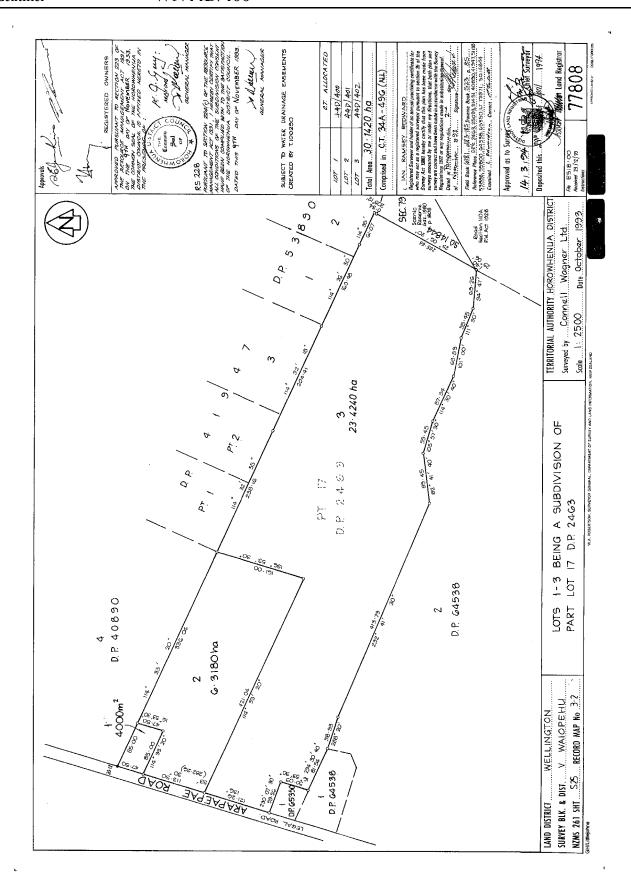
Legal Description Lot 1 Deposited Plan 77808

Purpose for use in connection with a road

**Registered Owners** Her Majesty the Queen

### Interests

Subject to rights relating to water races (in gross) in favour of Horowhenua County Council created by Transfer 100290 12116870.1 Compensation Certificate pursuant to Section 19 Public Works Act 1981 by Her Majesty the Queen - 10.5.2021 at 4:27 pm





**Search Copy** 



Identifier WN44D/401

Land Registration District Wellington

Date Issued 29 April 1994

**Prior References** WN34A/496

**Estate** Fee Simple

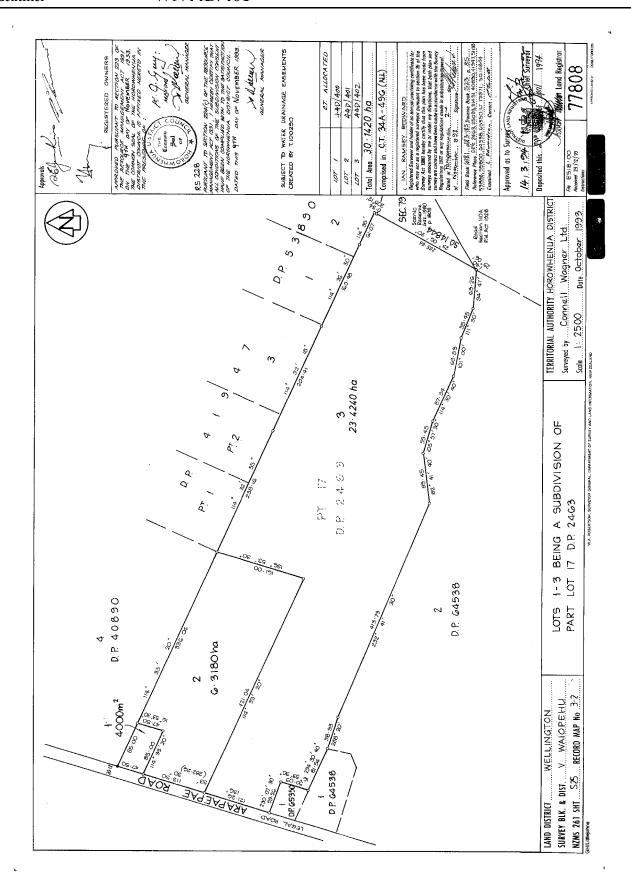
Area 6.3180 hectares more or less
Legal Description Lot 2 Deposited Plan 77808

**Registered Owners** 

Garry David Anderson and Glenys Karen Anderson

### **Interests**

Subject to water races rights (in gross) in favour of Horowhenua County Council created by Transfer 100290 B643536.2 Mortgage to (now) Wendy Isolene Barnes, Glenys Karen Anderson and Sybil Elizabeth Jenkins and to Sybil Elizabeth Jenkins, Glenys Karen Anderson, Wendy Isolene Barnes and Greg Spicer Trustee Limited in shares - 19.12.1997 at 9:22 am





**Search Copy** 



Identifier WN44D/500

Land Registration District Wellington

Date Issued 23 April 1996

**Prior References** WNA4/1065

**Estate** Fee Simple

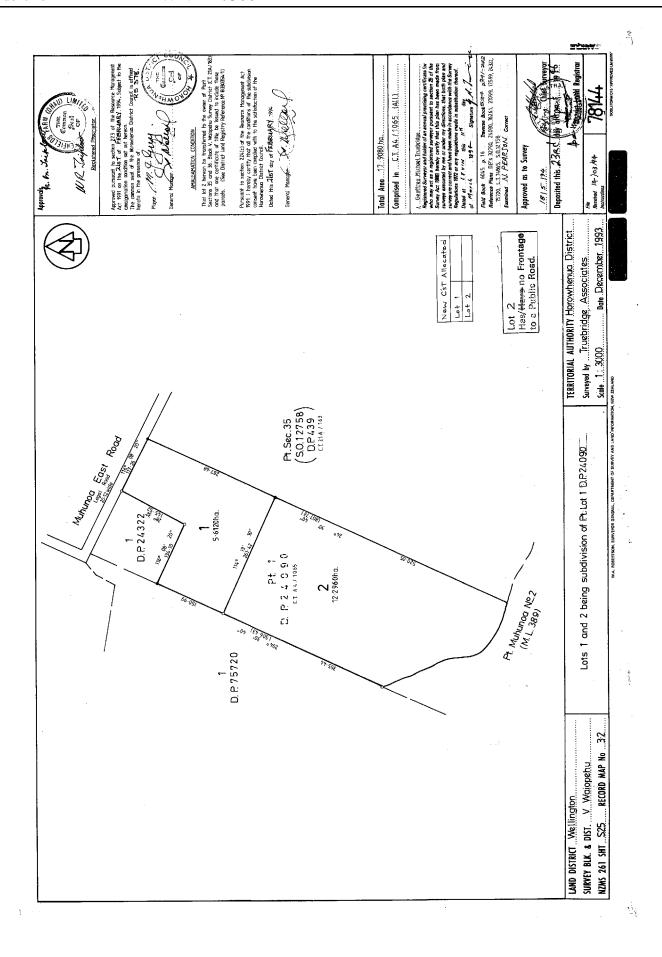
Area 5.6120 hectares more or less
Legal Description Lot 1 Deposited Plan 78144

**Registered Owners** 

Joshy Joseph Chirayath and Ann Jene Chirayath

### **Interests**

Subject to rights to convey water over part marked A on DP 80549 created by Transfer B514121.3 - 23.4.1996 at 11.11 am Appurtenant hereto are rights to convey water created by Transfer B514121.3 - 23.4.1996 at 11.11 am 12347061.1 Compensation Certificate pursuant to Section 19 Public Works Act 1981 by Her Majesty the Queen - 7.1.2022 at 8:20 am









Identifier WN44D/501

Land Registration District Wellington

Date Issued 23 April 1996

**Prior References** 

WN21A/163 WNA4/1065

**Estate** Fee Simple

**Area** 49.6758 hectares more or less

**Legal Description** Lot 2 Deposited Plan 78144 and Part

Section 35-36 Block V Waiopehu Survey

District

**Registered Owners** 

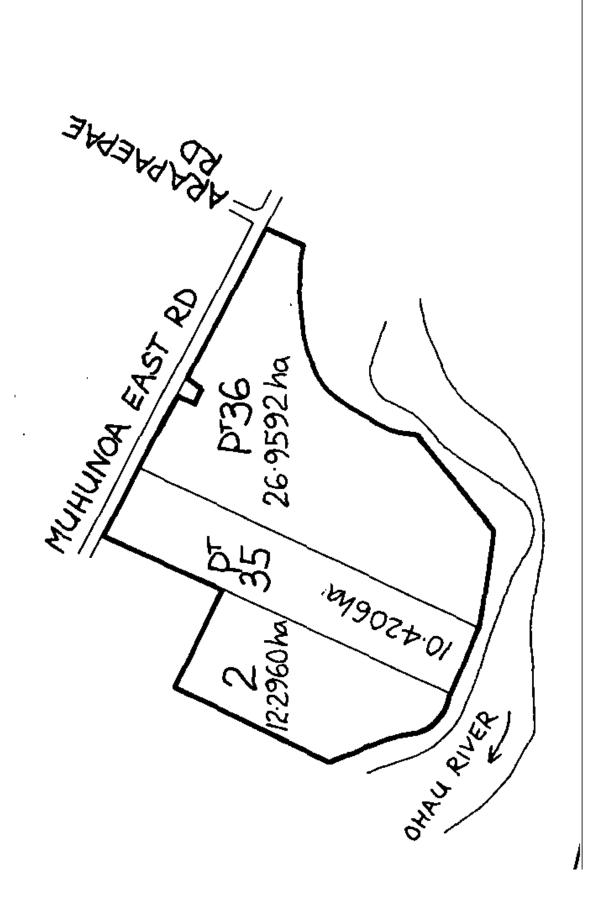
Tokonui Developments Limited

### **Interests**

Subject to Sections 241 & 242 (1) and (2) Resource Management Act 1991 (see B330354.1)

Subject to a right to convey water over parts marked B and C (affects Lot 2 DP 78144) and over part marked D on DP 80549 (affects part Section 35 Block V Waiopehu Survey District) created by Transfer B514121.3 - 23.4.1996 at 11.11 am 10874615.3 Mortgage to Bank of New Zealand - 1.9.2017 at 2:53 pm

11825182.1 Compensation Certificate pursuant to Section 19 Public Works Act 1981 by Her Majesty the Queen - 7.8.2020 at 12:31 pm





**Search Copy** 



Identifier WN45D/775

Land Registration District Wellington

Date Issued 02 June 1995

**Prior References** WN32B/488

**Estate** Fee Simple

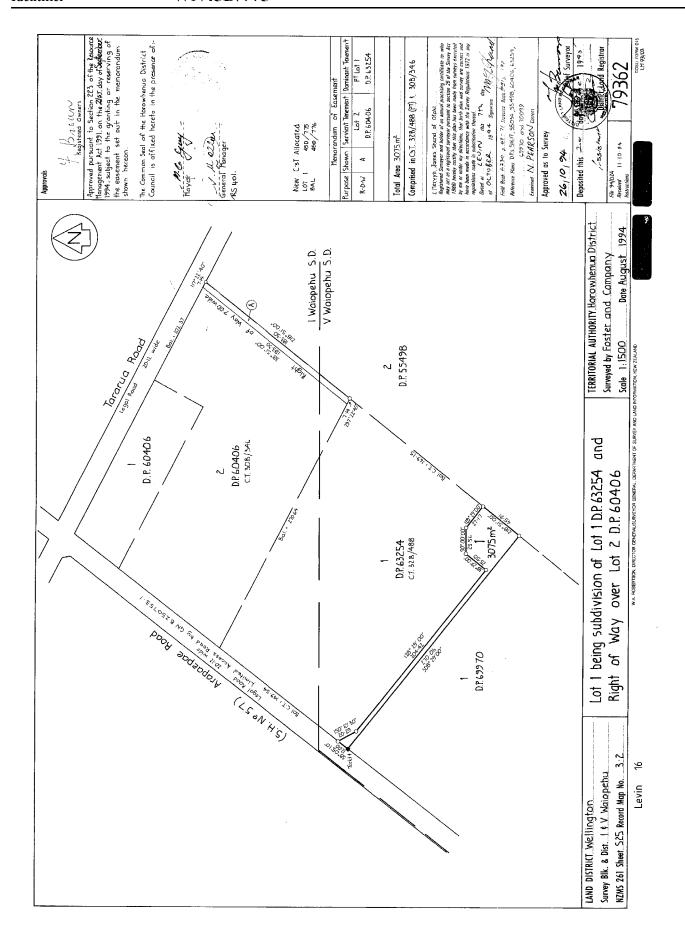
Area 3075 square metres more or less
Legal Description Lot 1 Deposited Plan 79362

**Registered Owners** Elizabeth Ann Brown

### **Interests**

B250753.1 Gazette Notice (1991 p 3670) declaring State Highway No. 57 to be a limited access road - 26.8.1992 at 9.26 am

B549686.1 Mortgage to (now) Westpac New Zealand Limited - 22.11.1996 at 2.21 pm





**Search Copy** 



Identifier WN45D/776

Land Registration District Wellington

Date Issued 02 June 1995

**Prior References** WN32B/488

**Estate** Fee Simple

Area 4.8011 hectares more or less

Legal Description Part Lot 1 Deposited Plan 63254

**Registered Owners** 

Ronald William Horn as Executor

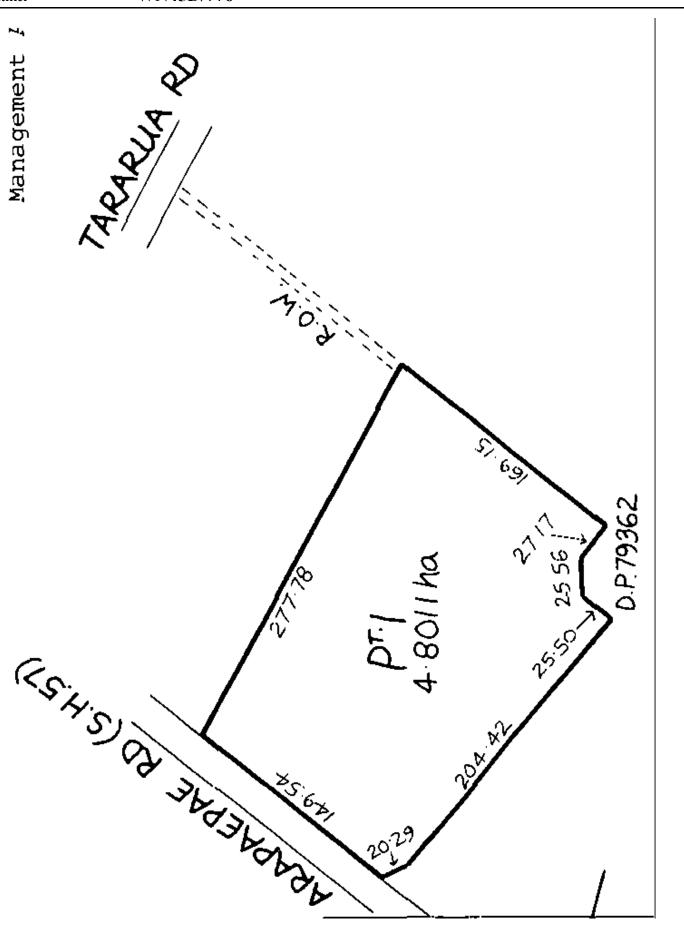
### **Interests**

B250753.1 Gazette Notice (1991 p 3670) declaring State Highway No. 57 to be a limited access road - 26.8.1992 at 9.26 am

Appurtenant hereto is a right of way specified in Easement Certificate B436957.4 - 2.6.1995 at 9.05 am

The easements specified in Easement Certificate B436957.4 are subject to Section 243 (a) Resource Management Act 1991

Management רדהמותט









Identifier WN48D/912

Land Registration District Wellington

Date Issued 01 October 1996

**Prior References** WN45C/111

**Estate** Fee Simple

Area 5330 square metres more or less
Legal Description Lot 1 Deposited Plan 82330
Purpose For use in connection with a road

**Registered Owners** Her Majesty The Queen

### Interests

The within land has no frontage to a legal road - B541442.1

A043840 Gazette Notice declaring portion of State Highway No. 57 to be a limited access road - 24.6.1974 at 9.30 am Subject to a right of way over part marked C and rights to water supply over part marked B on DP 82330 specified in Easement Certificate B541442.6 - 1.10.1996 at 3.23 pm

The easement specified in Easement Certificate B541442.6 are subject to Section 243 (a) Resource Management Act 1991 B548433.1 Notice of authorised crossing place under to Section 91 Transit New Zealand Act 1989 - 15.11.1996 at 10.24 am









Identifier WN48D/913

Land Registration District Wellington

Date Issued 01 October 1996

**Prior References** 

WN45C/111 WN45C/112

**Estate** Fee Simple

Area 9.2025 hectares more or less

Legal Description Lot 2 Deposited Plan 82330

Purpose For use in connection with a road

Registered Owners
Her Majesty The Queen

### **Interests**

A043840 Gazette Notice declaring portion of State Highway No. 57 to be limited access road - 24.6.1974 at 9.30 am Subject to a right to convey electricity (in gross) over part marked A in DP 82330 in favour of Horowhenua Energy Limited created by Transfer B541442.5 - 1.10.1996 at 3.23 pm

The easements created by Transfer B541442.5 are subject to Section 243 (a) Resource Management Act 1991 Appurtenant hereto is a right of way and a right to water supply specified in Easement Certificate B541442.6 - 1.10.1996 at 3.23 pm

The easement specified in Easement Certificate B541442.6 are subject to Section 243 (a) Resource Management Act 1991 B548433.2 Notice of authorised crossing place undert to Section 91 Transit New Zealand Act 1989 - 15.11.1996 at 10.24 am





**Search Copy** 



Identifier WN49A/938

Land Registration District Wellington

Date Issued 15 October 1996

**Prior References** 

WN207/38

**Estate** Fee Simple

Area 17.9348 hectares more or less

Legal Description Part Lot 14 Deposited Plan 2463

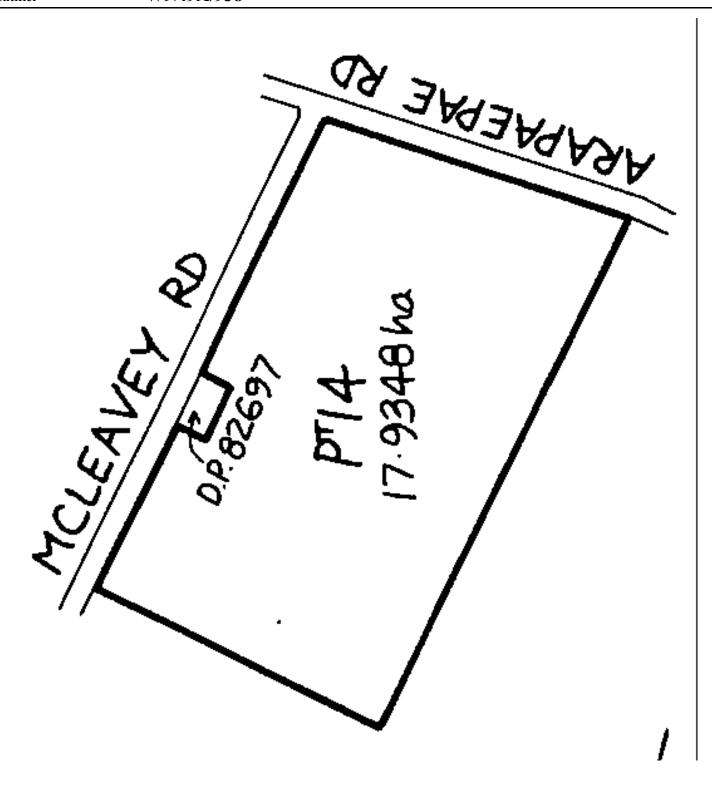
**Registered Owners** 

John William Brown and Jenifer Doreen Brown

#### **Interests**

9628785.1 Compensation Certificate pursuant to Section 19 Public Works Act 1981 by Her Majesty the Queen - 28.1.2014 at 2:18 pm

11552290.1 Open Space Covenant pursuant to Section 22 Queen Elizabeth The Second National Trust Act 1977 - 30.9.2019 at  $4:\!00~\!pm$ 





#### **Search Copy**



Identifier WN49D/504

Land Registration District Wellington

**Date Issued** 02 September 1996

**Prior References** WN327/137

**Estate** Fee Simple

Area 7.8130 hectares more or less
Legal Description Ohau 3A2 Sub 4A1B2 Block

**Registered Owners** 

Anne Marie Tawhai Mahauariki (also known as Anne Maree Tawhai) as to 140.0000 shares

Christine Helen Greig as to 139.5837 shares

Iriaka Tawhai as to 140.0000 shares

Joan Myra Easton as to 139.5836 shares

Lorraine Marie Shea as to 27.9166 shares

Mary Veronica Josephine McMullen as to 670.0000 shares

Shaun Caulton Deville White as to 140.0000 shares

Christine Helen Creig (also known as Christine Helen Easton) as to a 83.7498 share

Joan Myra Easton as to a 83.7499 share

Lorraine Marie Shea (also known as Lorraine Maria Easton) as to a 83.7499 share

Karla Anne Roff as to a 111.6665 share

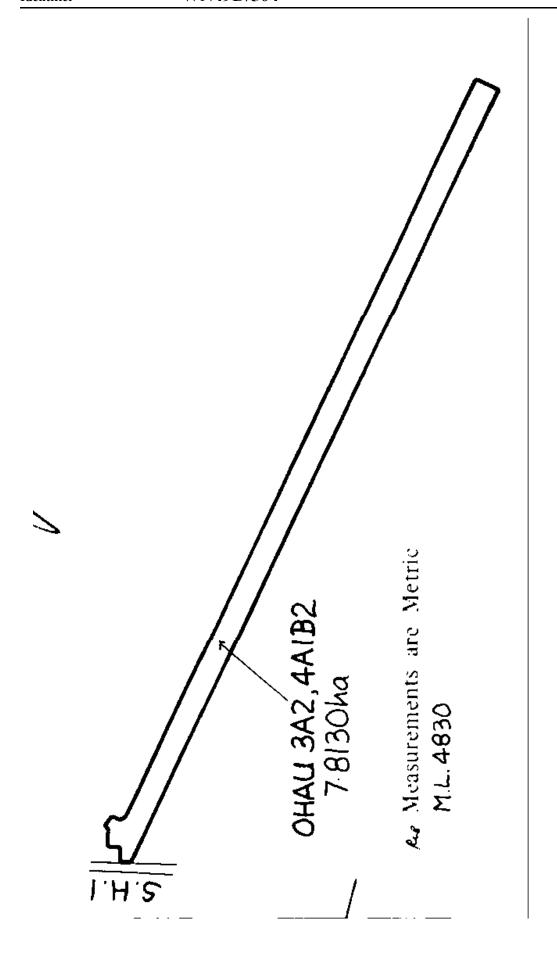
Sharelle Kim Parerawhiti Ratu as to a 140.0000 share

#### **Interests**

The proprietors listed above hold the shares out of a total of 1900 shares.

806665 Gazette Notice declaring portion of State Highway No. 1 (Awapuni-Bluff) to be a limited access road - 18.11.1969 at 1.31 pm

8145937.2 Status Order determining the status of the within land to be Maori Freehold Land - 29.4.2009 at 9:00 am





# Report on Maori Land details for the following Record(s) of Title



Record(s) of Title WN49D/504

Identified as potentially Maori Freehold Land

\*\*\* End of Report \*\*\*







Identifier WN52C/744 Part-Cancelled

Land Registration District Wellington

Date Issued 05 May 1999

**Prior References** 

WN326/30 WN632/99

**Estate** Fee Simple

Area 12.8945 hectares more or less

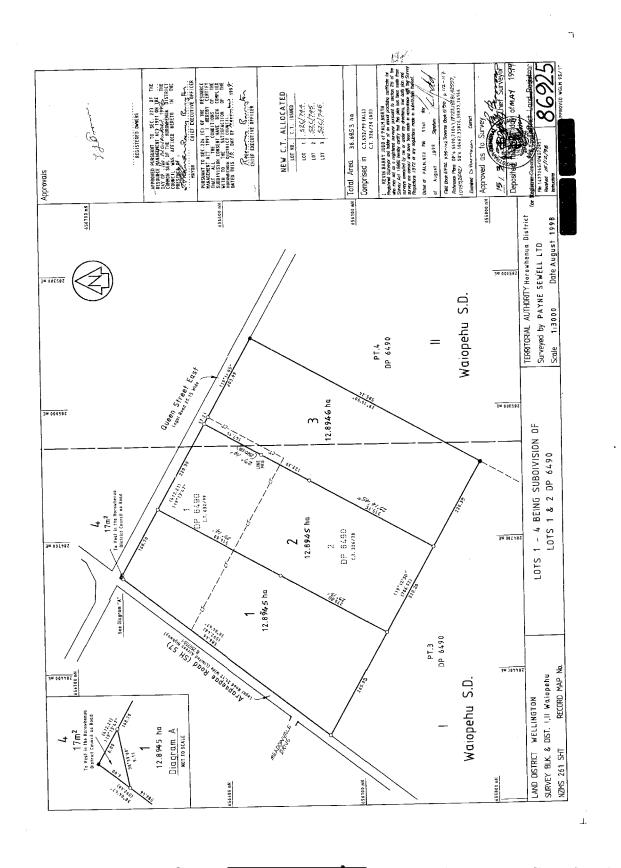
Legal Description Lot 1 Deposited Plan 86925

Purpose For use in connection with a road

Registered Owners
Her Majesty The Queen

#### **Interests**

B250753.1 Gazette Notice declaring State Highway 57 to be a limited access road - 26.8.1992 at 9.26 am 8176018.1 Gazette Notice (Gaz 2009 pg 1689) declaring part of the within land being 559 m2 Section 3 SO Plan 408793 to be road, limited access road and state highway and shall vest in the crown - 27.5.2009 at 11:31 am









Identifier WN52C/745

Land Registration District Wellington

Date Issued 05 May 1999

**Prior References** 

WN326/30 WN632/99

**Estate** Fee Simple

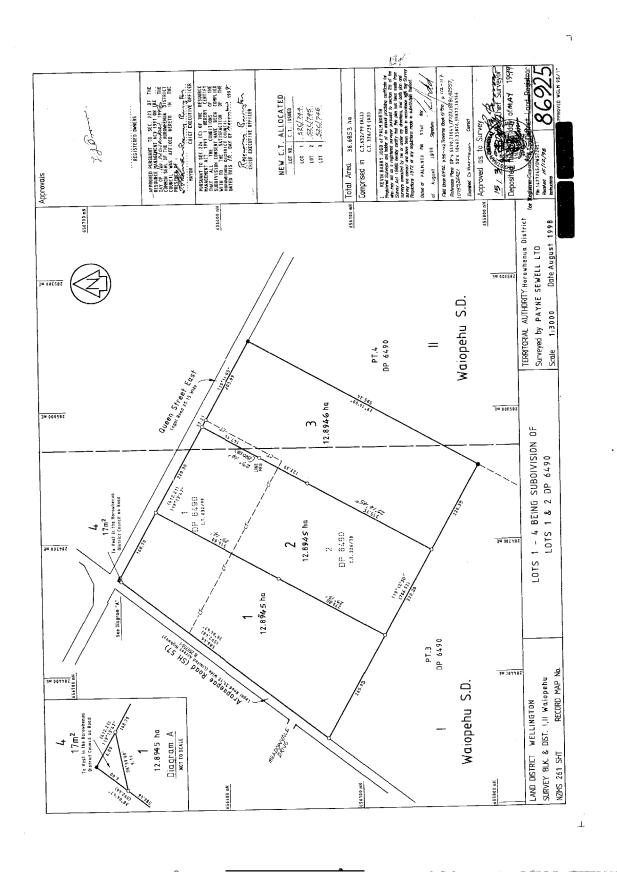
Area 12.8945 hectares more or less
Legal Description Lot 2 Deposited Plan 86925

**Registered Owners** 

Stephen Jeffrey Prouse, Karen Mary Prouse and Michael Anthony Cochrane as to a 1/2 share Karen Mary Prouse, Stephen Jeffrey Prouse and Michael Anthony Cochrane as to a 1/2 share

#### **Interests**

12071411.1 Compensation Certificate pursuant to Section 19 Public Works Act 1981 by Her Majesty the Queen - 29.3.2021 at 9:30 am









Identifier WN53C/388

Land Registration District Wellington

Date Issued 12 October 1998

**Prior References** WN24A/618

**Estate** Fee Simple

Area 2056 square metres more or less
Legal Description Lot 1 Deposited Plan 85775

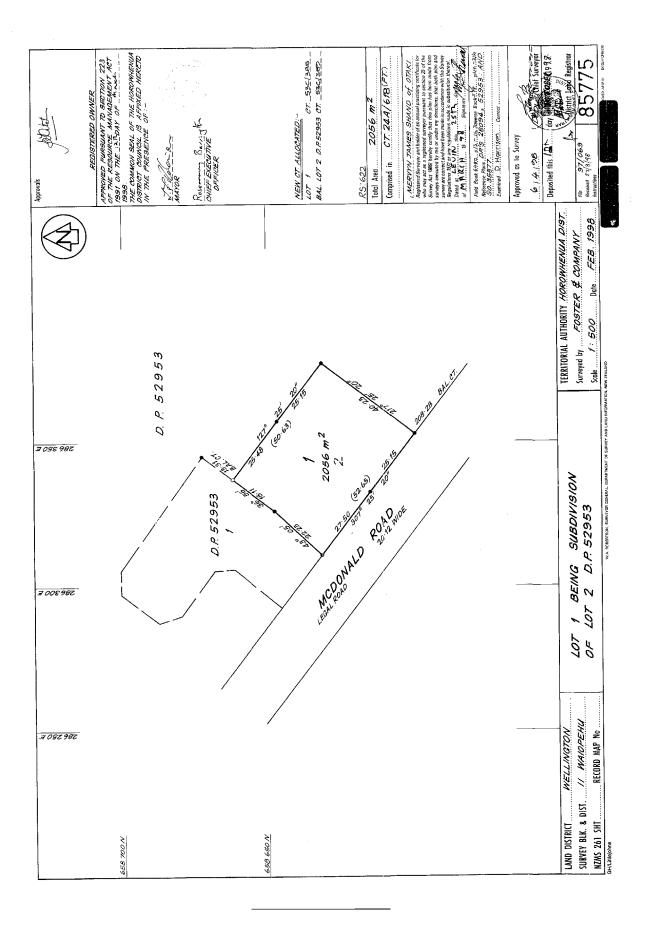
**Registered Owners** 

Tony Kenneth Evans and Joycelyn Te Ata Emma Evans

#### **Interests**

Appurtenant hereto is a Right to Transmit Electricity and a Right to Supply Water created by Easement Instrument 7708891.2 - 12.2.2008 at 9:00 am

8984483.2 Mortgage to ANZ National Bank Limited - 20.2.2012 at 10:30 am









Identifier WN53C/389

Land Registration District Wellington

Date Issued 12 October 1998

**Prior References** WN24A/618

**Estate** Fee Simple

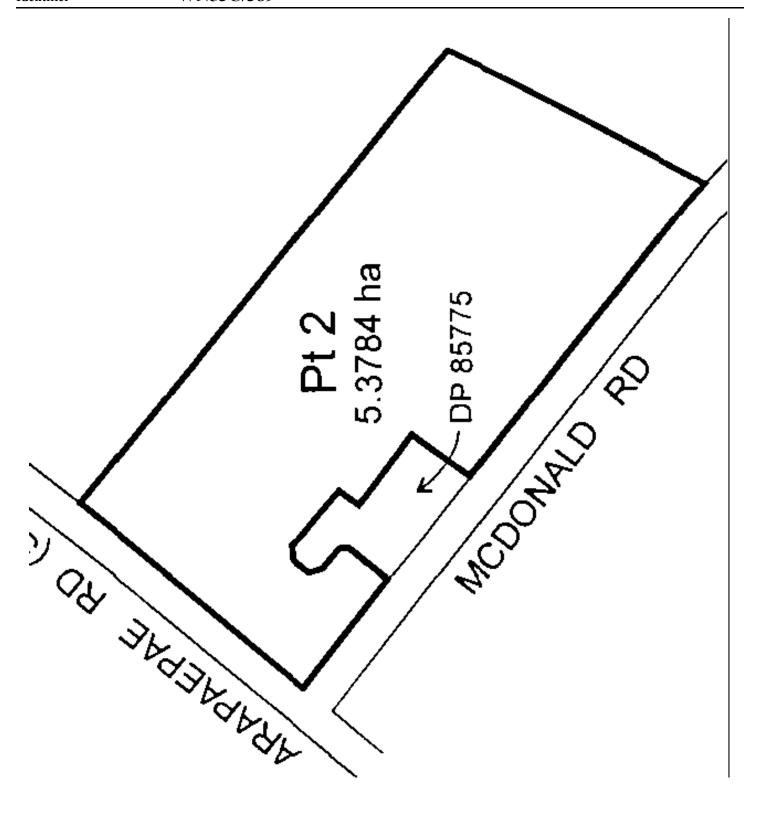
Area 5.3784 hectares more or less
Legal Description Part Lot 2 Deposited Plan 52953

**Registered Owners**Burnell Holdings Limited

#### **Interests**

A043840 Gazette Notice declaring the adjoining State Highway 57 to be a limited access road - 24.6.1982 at 9.30 am Subject to a right to Transmit Electricity over part marked A and a Right to Supply water over part marked B on DP 379106 created by Easement Instrument 7708891.1 - 12.2.2008 at 9:00 am

Subject to a right to Transmit Electricity over part marked A and a Right to Supply Water over part marked C on DP 379106 created by Easement Instrument 7708891.2 - 12.2.2008 at 9:00 am





**Search Copy** 



Identifier WN54B/742

Land Registration District Wellington

Date Issued 02 March 1999

**Prior References** WN27A/913

**Estate** Fee Simple

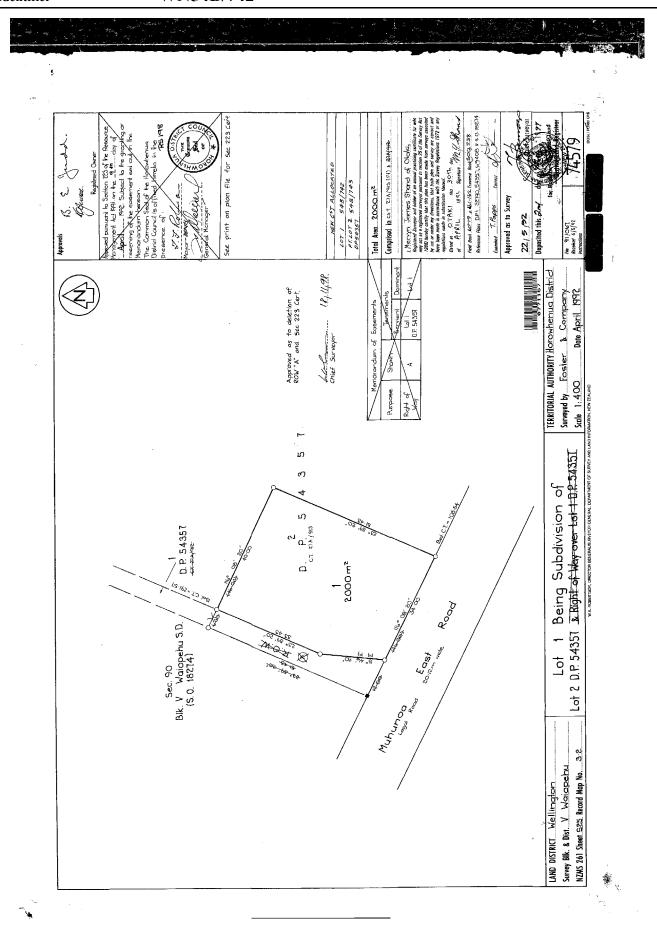
Area 2000 square metres more or less
Legal Description Lot 1 Deposited Plan 74579

**Registered Owners**Robert Leslie Farmer

#### **Interests**

Subject to Section 206 Land Act 1924

Appurtenant hereto is a right of way power specified in Easement Certificate 709758.2 - 19.8.1985 at 2.10 pm 9114845.3 Mortgage to ANZ National Bank Limited - 6.7.2012 at 3:43 pm





#### **Search Copy**



Identifier WN55A/971

Land Registration District Wellington

Date Issued 28 February 2000

Prior References WN46C/883

**Estate** Fee Simple

Area 15.4310 hectares more or less
Legal Description Lot 1 Deposited Plan 87746

**Registered Owners** 

Stuart Norman Mahan Brooker and John Clayton Meo

#### **Interests**

516880 Subject to reservations as to coal, gold and silver

Appurtenant hereto is a right of way specified in Easement Certificate 425966.3

The easement specified in Easement Certificate 425966.3 is subject to Section 309 (1) (a) Local Government Act 1974

Subject to a right of way and rights to electricity and telecommunication over parts marked C & CA on DP 87746 created by Transfer B243347.2

Appurtenant hereto is a right of way created by Transfer B243347.2

The easements created by Transfer B243347.2 are subject to Section 309 (1) (a) Local Government Act 1974

B770961.5 Consent Notice pursuant to Section 221(1) Resource Management Act 1991 by The Kapiti Coast District Council - 28.2.2000 at 11.05 am

Subject to a right of way over part marked CA and rights to water supply and conveyance, electricity over parts marked C & CA on DP 87746 specified in Easement Certificate B770961.14 - 28.2.2000 at 11.05 am

Appurtenant hereto is a electricity right specified in Easement Certificate B770961.14 - 28.2.2000 at 11.05 am

Appurtenant hereto is a right of way and rights to water supply and conveyance, telecommunications specified in Easement Certificate B770961.15 - 28.2.2000 at 11.05 am

Some of the easements specified in Easement Certificate B770961.15 are subject to Section 243 (a) Resource Management Act 1991 (See DP 87747)

Appurtenant hereto is a right of way and rights to telecommunications, water supply and conveyance specified in Easement Certificate B770961.16 - 28.2.2000 at 11.05 am

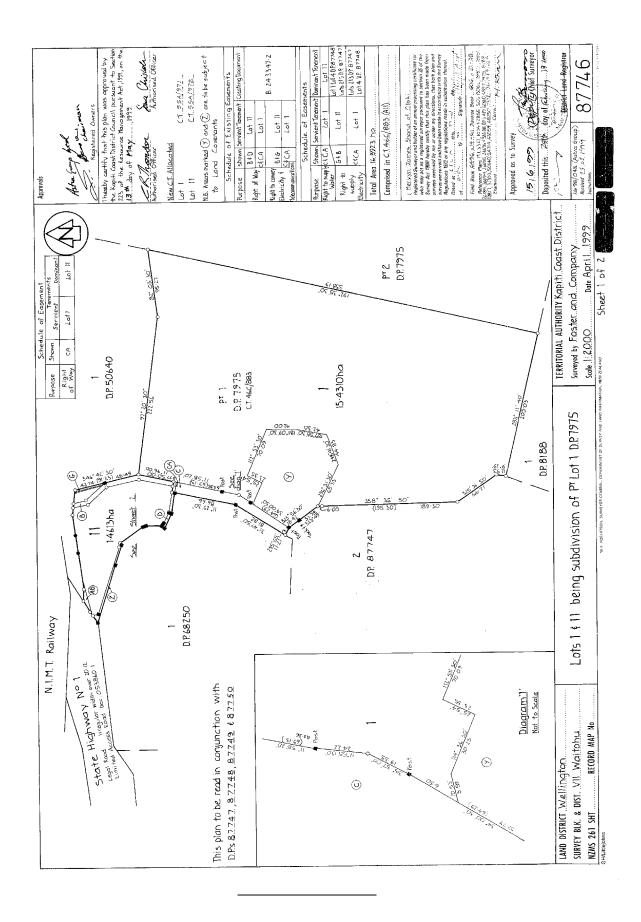
Some of the easements specified in Easement Certificate B770961.16 are subject to Section 243 (a) Resource Management Act 1991 (See DP 87748)

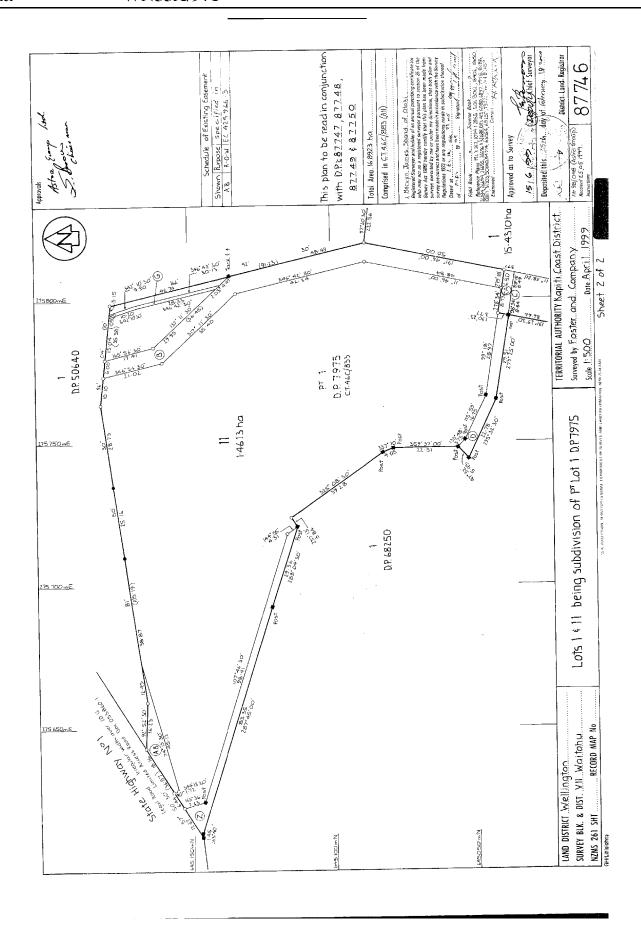
Appurtenant hereto are rights to water supply and conveyance specified in Easement Certificate B770961.17 - 28.2.2000 at 11.05 am

Subject to a right (in gross) to supply and convey water over part marked C & CA in favour of Pukehou Water Rights North Limited created by Transfer B770961.19 - 28.2.2000 at 11.05 am

B770961.22 Encumbrance to Kapiti Coast District Council - 28.2.2000 at 11:05 am (affects part marked Y on DP 87746)

10259748.1 Forestry Right pursuant to the Forestry Rights Registration Act 1983 to Southern Abalone Limited - 22.12.2015 at 12:30 pm







#### **Search Copy**



Identifier WN55A/972

Land Registration District Wellington

Date Issued 28 February 2000

**Prior References** WN46C/883

**Estate** Fee Simple

Area 1.4613 hectares more or less

Legal Description Lot 11 Deposited Plan 87746

Purpose functioning indirectly of a road

**Registered Owners**Her Majesty the Queen

#### **Interests**

516880 Subject to reservations as to coal, gold and silver

053860.1 Gazette Notice declaring portion of State Highway No. 1 to be a limited access road

281823.1 Gazette Notice revoking Gazette Notice 053860.1 as to part

Appurtenant hereto is a right of way specified in Easement Certificate 425966.3

Subject to a right of way over part marked AB on DP 87746 specified in Easement Certificate 425966.3

The easements specified in Easement Certificate 425966.3 are subject to Section 309 (1) (a) Local Government Act 1974

532630.1 Gazette Notice declaring portion of State Highway No. 1 to be a limited access road

Appurtenant hereto is a right of way created by Transfer B243347.2 - 13.7.1992

Subject to a right of way over parts marked B & D and rights to electricity and telecommunication over parts marked B & G on DP 87746 created by Transfer B243347.2 - 13.7.1992

The easements created by Transfer B243347.2 are subject to Section 309 (1) (a) Local Government Act 1974

Land Covenant in Transfer B243347.3 - 13.7.1992

B646877.3 Crossing Place Notice pursuant to Section 91 Transit New Zealand Act 1989 - 23.1.1998 at 12.46 pm

B770961.5 Consent Notice pursuant to Section 221(1) Resource Management Act 1991 - 28.2.2000 at 11.05 am

Subject to a electricity right over parts marked G & B on DP 87746 specified in Easement Certificate B770961.14 - 28.2.2000 at 11.05 am


Appurtenant hereto is a right of way and rights to water supply and conveyance specified in Easement Certificate B770961.14 - 28.2.2000 at 11.05 am

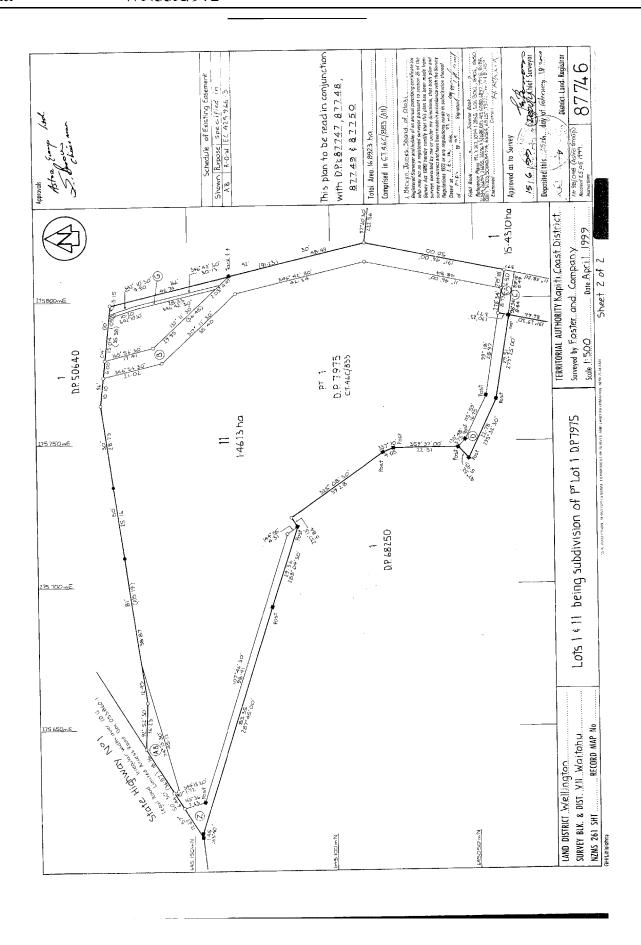
Appurtenant hereto are rights to water supply and conveyance specified in Easement Certificate B770961.15 - 28.2.2000 at 11.05 am

Appurtenant hereto are rights to water supply and conveyance specified in Easement Certificate B770961.16 - 28.2.2000 at 11.05 am

Appurtenant hereto are rights to water supply and conveyance specified in Easement Certificate B770961.17 - 28.2.2000 at 11.05 am

B770961.22 Encumbrance to Kapiti Coast District Council - 28.2.2000 at 11:05 am (affects part marked Z on DP 87746)







#### **Search Copy**



Identifier WN55A/976

Land Registration District Wellington

Date Issued 28 February 2000

**Prior References** 

WN439/277 WN46C/883

**Estate** Fee Simple

Area 22.2161 hectares more or less
Legal Description Lot 5 Deposited Plan 87749

**Registered Owners**Goh Realty Limited

#### **Interests**

516880 Subject to reservations as to coal, gold and silver (affects the part formerly in CT WN46C/883 and the part formerly being part Section 31 Block X Waitohu Survey District)

281823.1 Gazette Notice revoking Gazette Notice 053860.1 as to part

Appurtenant hereto is a right of way specified in Easement Certificate 425966.3 (affects part formerly in CT WN41C/255)

The easement specified in Easement Certificate 425966.3 is subject to Section 309 (1) (a) Local Government Act 1974

053860.1 and 532630.1 Gazette Notices declaring portion of State Highway No.1 to be a Limited Access Road

Appurtenant hereto is a right of way created by Transfer B243347.2 (affects part formerly in CT WN41C/255)

The easement created by Transfer B243347.2 is subject to Section 309 (1) (a) Local Government Act 1974

B646877.3 Crossing place notice pursuant to Section 91 Transit New Zealand Act 1989 - 23.1.1998 at 12.46 pm

B770961.5 Consent Notice pursuant to Section 221 Resource Management Act 1991 - 28.2.2000 at 11.05 am

Subject to are rights to supply and convey water over part marked AA, BB & CC on DP 87749 created by Transfer B770961.13 - 28.2.2000 at 11.05 am

Appurtenant hereto are rights to water supply right and convenyance specified in Easement Certificate B770961.16 - 28.2.2000 at 11.05 am

Subject to a right of way and telecommunications over part marked BB and water supply and conveyance rights over part marked CC & BB, AA and Q on DP 87749 specified in Easement Certificate B770961.17 - 28.2.2000 at 11.05 am

The right of way specified in Easement Certificate B770961.17 when created will be subject to Section 243 (a) Resource Management Act 1991

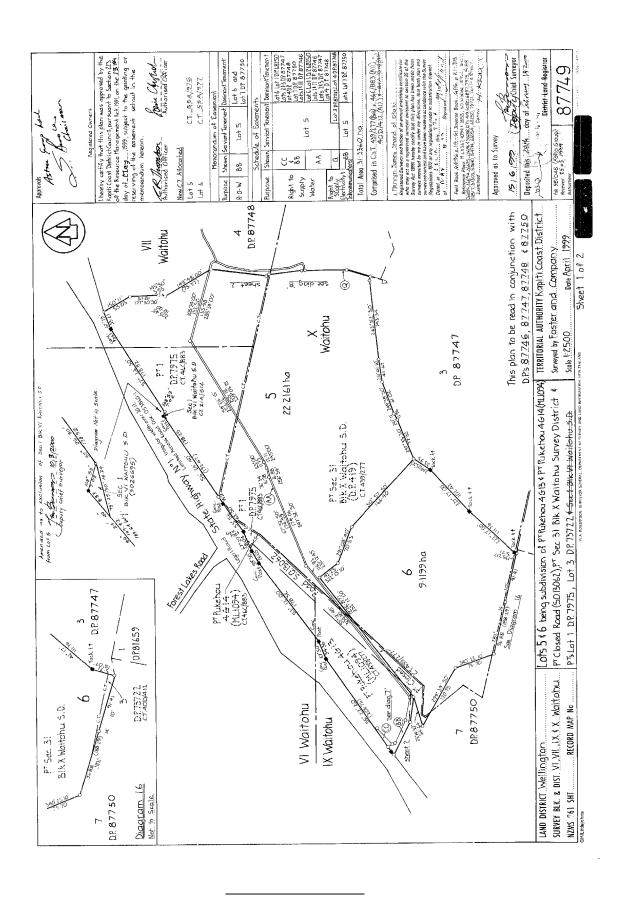
Subject to a right a way over part marked BB on DP 87750 specified in Easement Certificate B770961.18 - 28.2.2000 at 11.05 am

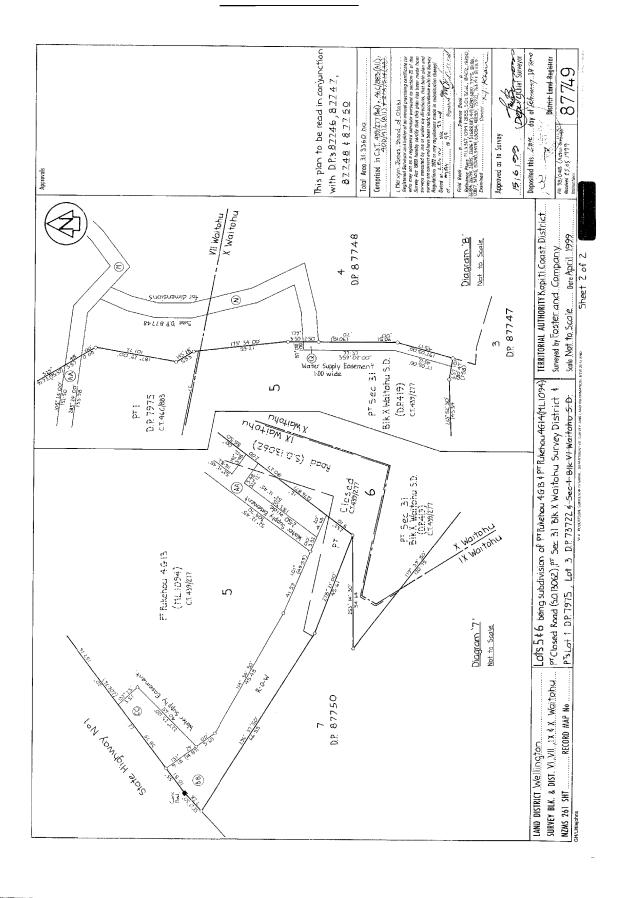
The easement specified in Easement Certificate B770961.18 when created will be subject to Section 243 (a) Resource Management Act 1991

Subject to are rights to supply and convey water (in gross) over parts marked CC, BB, AA & Q on DP 87749 in favour of Pukehou Water Rights North Limited created by Transfer B770961.19 - 28.2.2000 at 11.05 am

11807268.1 Compensation Certificate pursuant to Section 19 Public Works Act 1981 - 21.7.2020 at 11:35 am

12387254.1 Compensation Certificate pursuant to Section 19 Public Works Act 1981 by Her Majesty the Queen - 24.2.2022 at 11:31 am











Identifier WN55A/977

Land Registration District Wellington

Date Issued 28 February 2000

**Prior References** 

WN40D/412 WN439/277

**Estate** Fee Simple

Area 9.1199 hectares more or less
Legal Description Lot 6 Deposited Plan 87749

**Registered Owners** 

Betsyn Maria McHardy as Executor

#### **Interests**

516880 Subject to reservations as to coal, gold and silver (affects the part formerly being part Section 31 Blk X Waitohu Survey District)

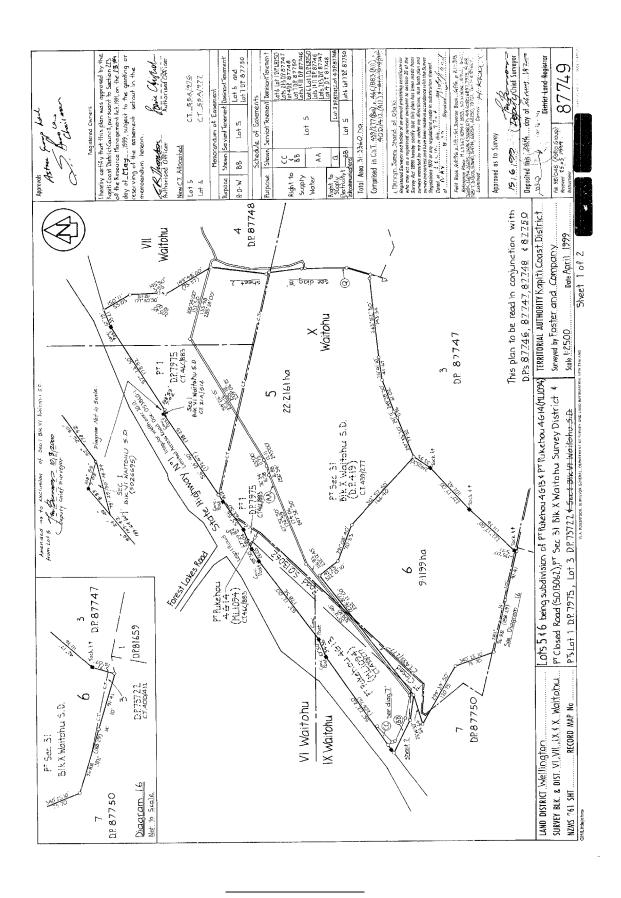
B770961.5 Consent Notice pursuant to Section 221 Resource Management Act 1991 - 28.2.2000 at 11.05 am


Appurtenant hereto is a right of way and rights to electricity and telecommunications, water supply and conveyance specified in Easement Certificate B770961.17 - 28.2.2000 at 11.05 am

Some of the easement specified in Easement Certificate B770961.17 is subject to Section 243 (a) Resource Management Act 1991 (See DP 87749)

Appurtenant hereto is a right of way specified in Easement Certificate B770961.18 - 28.2.2000 at 11.05 am

The easements specified in Easement Certificate B770961.18 are subject to Section 243 (a) Resource Management Act 1991







#### **Search Copy**



Identifier WN55A/978

Land Registration District Wellington

Date Issued 28 February 2000

**Prior References** 

WN404/238 WN40D/411 WN40D/412

WN439/277 WN43B/180

**Estate** Fee Simple

Area 9.6604 hectares more or less

Legal Description Lot 7 Deposited Plan 87750

Purpose for use in connection with a road

**Registered Owners** Her Majesty the Queen

#### **Interests**

516880 Subject to reservations as to coal, gold and silver (affects the part formerly part Section 31 Blk X Waitohu Survey District)

053860.1 Gazette Notice declaring portion of State Highway No. 1 to be a limited access road - 10.9.1974 at 9.30 am

B646643.4 Notice pursuant to Section 91 Transit New Zealand Act 1989 - 22.1.1998 at 1.34 pm

B770961.5 Consent Notice pursuant to Section 221(1) Resource Management Act 1991 - 28.2.2000 at 11.05 am

Appurtenant hereto is a right of way and electricity and telecommunications, water supply and conveyance rights specified in Easement Certificate B770961.17 - 28.2.2000 at 11.05 am

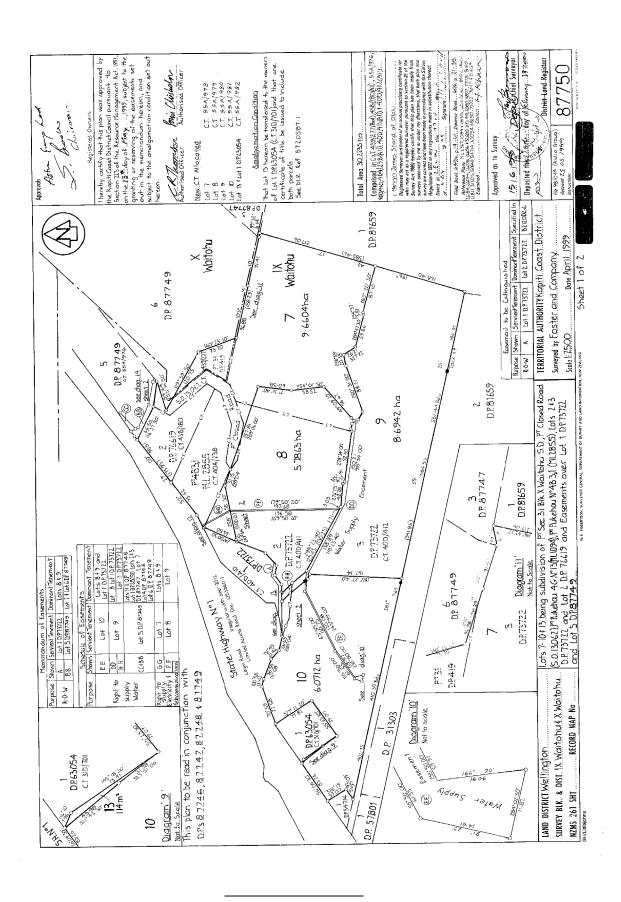
Some of the easements specified in Easement Certificate B770961.17 are subject to Section 243 (a) Resource Management Act 1991 (See DP 87749)

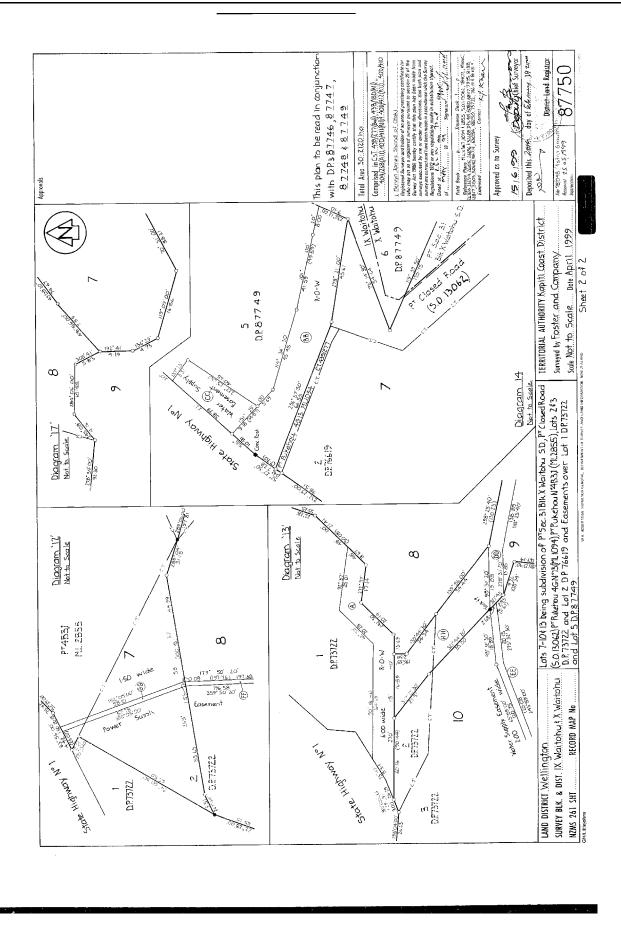
Subject to electricity and telecommunications rights over part marked GG on DP 87750 specified in Easement Certificate B770961.18 - 28.2.2000 at 11.05 am

Appurtenant hereto is a right of way specified in Easement Certificate B770961.18 - 28.2.2000 at 11.05 am

Some of the easements specified in Easement Certificate B770961.18 are subject to Section 243 (a) Resource Management Act 1991 (See DP 87750)

11729672.1 Compensation Certificate pursuant to Section 19 Public Works Act 1981 by Her Majesty the Queen - 1.4.2020 at 2:43 pm











Identifier WN55A/979

Land Registration District Wellington

Date Issued 28 February 2000

**Prior References** 

WN40D/411 WN40D/412 WN439/277

**Estate** Fee Simple

Area 5.7863 hectares more or less
Legal Description Lot 8 Deposited Plan 87750

**Registered Owners** 

Graeme Ross Allison as to a 66.1% share Erin Margaret Lamb as to a 33.9% share

#### **Interests**

B770961.5 Consent Notice pursuant to Section 221(1) Resource Management Act 1991 - 28.2.2000 at 11.05 am

Appurtenant hereto is a right of way created by Transfer B770961.11 - 28.2.2000 at 11.05 am

The easements created by Transfer B770961.11 are subject to Section 243 (a) Resource Management Act 1991

Appurtenant hereto are water supply and conveyance, electricity and telecommunications rights specified in Easement Certificate B770961.18 - 28.2.2000 at 11.05 am


Subject to electricity and telecommunications rights over part marked FF on DP 87750 specified in Easement Certificate B770961.18 - 28.2.2000 at 11.05 am

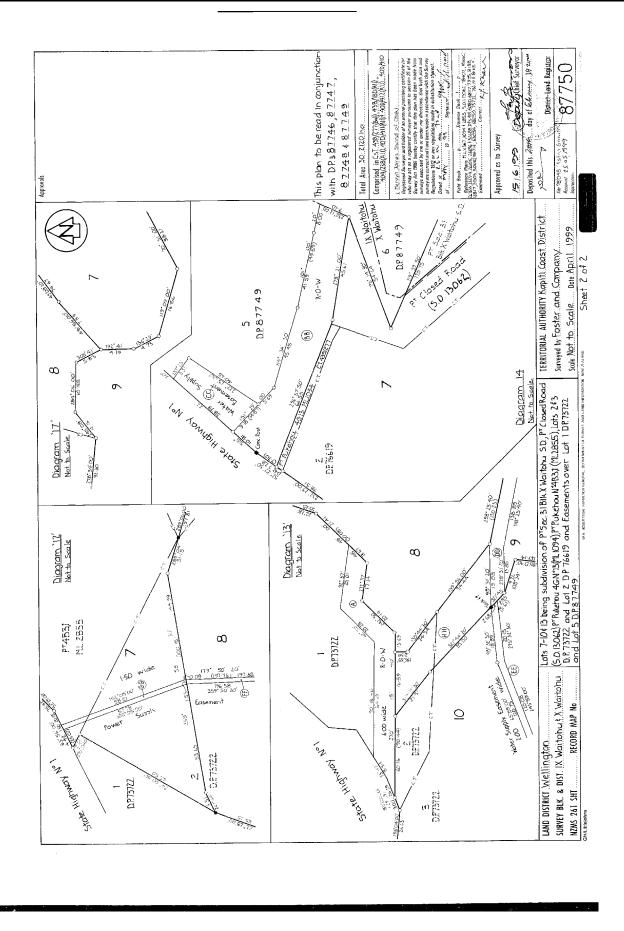
6387261.3 Mortgage to TSB Bank Limited - 18.4.2005 at 9:00 am

6387261.4 Mortgage to James Edward Joseph Tasker and Lisa-Jane Dench - 18.4.2005 at 9:00 am

11916061.1 Compensation Certificate pursuant to Section 19 Public Works Act 1981 by Her Majesty The Queen - 5.11.2020 at 7:00 am

12345922.1 Compensation Certificate pursuant to Section 19 Public Works Act 1981 by Her Majesty the Queen - 24.12.2021 at 7:00 am











Identifier WN55A/980

Land Registration District Wellington

Date Issued 28 February 2000

**Prior References** 

WN40D/411 WN40D/412

**Estate** Fee Simple

Area 8.6942 hectares more or less
Legal Description Lot 9 Deposited Plan 87750

**Registered Owners** 

Simone Brooker and Gault Mitchell Trustee Services Limited as to a 1/2 share

David James Mahan Brooker and Gault Mitchell Trustee Services Limited as to a 1/2 share

#### **Interests**

B770961.5 Consent Notice pursuant to Section 221(1) Resource Management Act 1991 - 28.2.2000 at 11.05 am

Appurtenant hereto is a right of way created by Transfer B770961.11 - 28.2.2000 at 11.05 am

The easements created by Transfer B770961.11 are subject to Section 243 (a) Resource Management Act 1991

Subject to rights to supply and convey water over part marked DD & HH on DP 87750 created by Transfer B770961.12 - 28.2.2000 at 11.05 am


Subject to rights to water supply and conveyance over part marked DD on DP 87750 specified in Easement Certificate B770961.18 - 28.2.2000 at 11.05 am

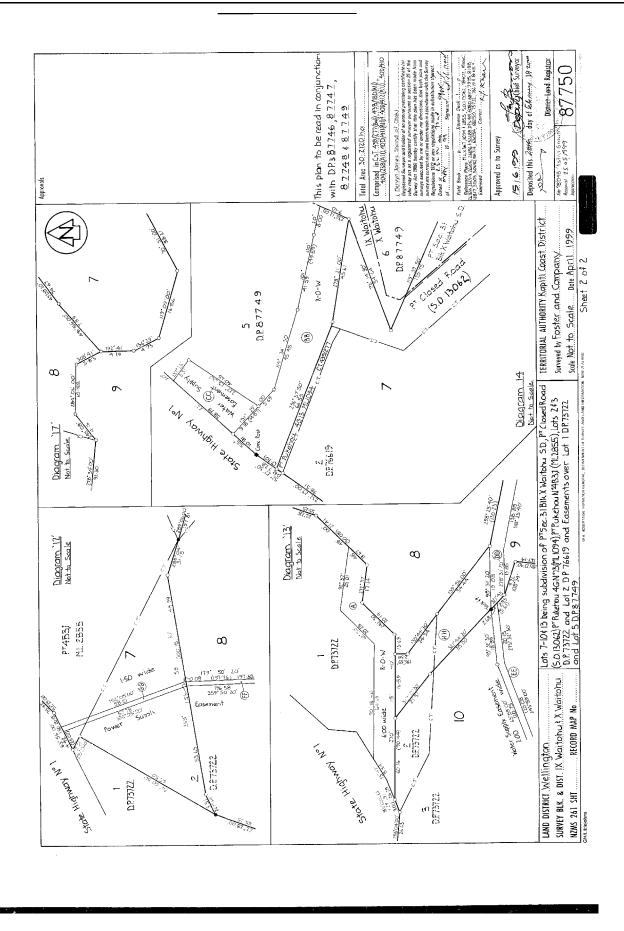
Appurtenant hereto are rights to water supply and conveyance and electricity and telecommuncations rights specified in Easement Certificate B770961.18 - 28.2.2000 at 11.05 am

Subject to rights to supply and convey water (in gross) over part marked DD & HH on DP 87750 in favour of Pukehou Water Rights South Limited created by Transfer B770961.20 - 28.2.2000 at 11.05 am

10768287.2 Mortgage to Bank of New Zealand - 1.5.2017 at 5:37 pm

11749630.1 Compensation Certificate pursuant to Section 19 Public Works Act 1981 by Her Majesty the Queen - 14.5.2020 at 9:32 am











Identifier WN55A/981

Land Registration District Wellington

Date Issued 28 February 2000

**Prior References** 

WN40D/411 WN40D/412

**Estate** Fee Simple

Area 6.0712 hectares more or less
Legal Description Lot 10 Deposited Plan 87750

**Registered Owners** 

Simone Brooker and Gault Mitchell Trustee Services Limited as to a 1/2 share

David James Mahan Brooker and Gault Mitchell Trustee Services Limited as to a 1/2 share

#### **Interests**

053860.1 Gazette Notice declaring portion of State Highway No. 1 to be a limited access road - 10.9.1974 at 9.30 am

B646643.1 Notice pursuant to Section 91 Transit New Zealand Act 1989 - 22.1.1998 at 1.34 pm

B646643.3 Notice pursuant to Section 91 Transit New Zealand Act 1989 - 22.1.1998 at 1.34 pm

B726142.1 Notice pursuant to Section 91 Transit New Zealand Act 1989 - 4.6.1999 at 3.25 pm


B770961.5 Consent Notice pursuant to Section 221(1) Resource Management Act 1991 - 28.2.2000 at 11.05 am


Subject to rights to supply and convey water over part marked EE on DP 87750 created by Transfer B770961.12 - 28.2.2000 at 11.05 am

Subject to rights to water supply and conveyance over part marked EE on DP 87750 specified in Easement Certificate B770961.18 - 28.2.2000 at 11.05 am

Subject to rights to supply and convey water (in gross) over part marked EE on DP 87750 in favour of Pukehou Water Rights South Limited created by Transfer B770961.20 - 28.2.2000 at 11.05 am

10768287.2 Mortgage to Bank of New Zealand - 1.5.2017 at 5:37 pm











Identifier WN55D/113

Land Registration District Wellington

**Date Issued** 15 November 1999

**Prior References** 

WN6C/288

**Estate** Fee Simple

Area 3.5963 hectares more or less
Legal Description Lot 1 Deposited Plan 88246

**Registered Owners**Graeme John Gouldsmith

#### **Interests**

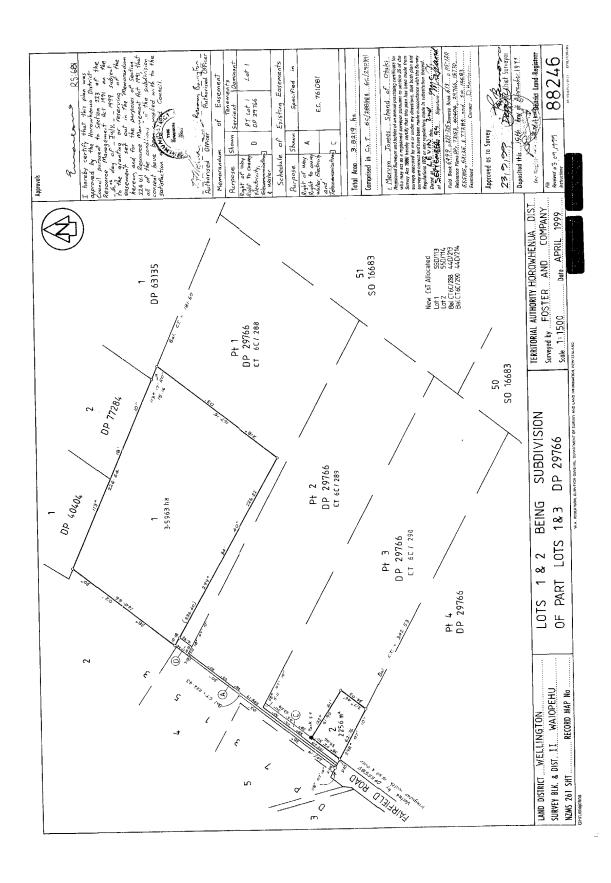
No Road Frontage

Subject to Section 206 Land Act 1924

Appurtenant hereto is a right of way, water, electric power and telephone rights specified in Easement Certificate 761081 - 15.10.1968 at 11.13 am

Appurtenant hereto is a right of way and electricity supply, telecommunications and water rights created by Transfer B754520.3 - 15.11.1999 at 9.15 am

The easements created by Transfer B754520.3 are subject to Section 243 (a) Resource Management Act 1991 11874621.1 Compensation Certificate pursuant to Section 19 Public Works Act 1981 by Her Majesty the Queen - 25.9.2020 at 9:54 am









Identifier WN56C/911

Land Registration District Wellington

Date Issued 19 May 2000

**Prior References** WN11B/664

**Estate** Fee Simple

Area 2.8465 hectares more or less

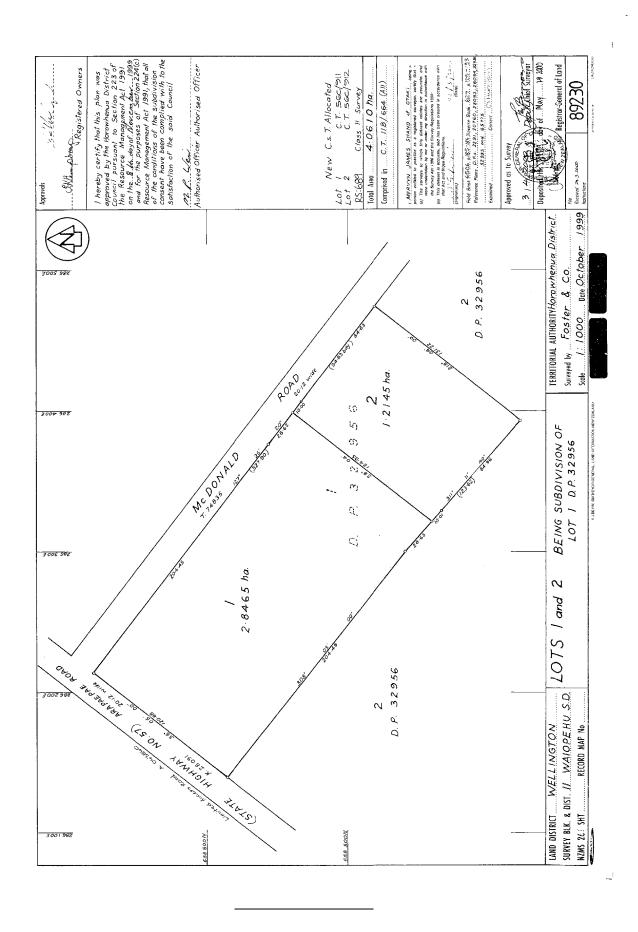
Legal Description Lot 1 Deposited Plan 89230

Purpose For use in connection with a road

**Registered Owners** Her Majesty The Queen

### Interests

A043840 Gazette Notice declaring portion of No 57 State Highway to be a limited access road - 24.6.1974 at 9.30 am





**Search Copy** 



Identifier WN56C/965

Land Registration District Wellington

Date Issued 14 August 2000

**Prior References** 

WN11B/665 WN56C/912

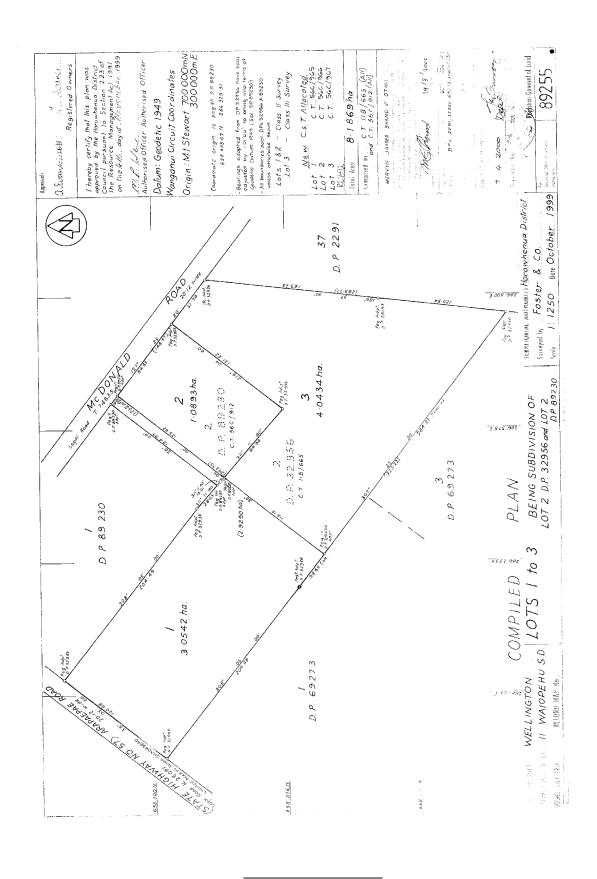
**Estate** Fee Simple

Area 3.0542 hectares more or less
Legal Description Lot 1 Deposited Plan 89255

**Registered Owners**George Stuart Toomer

#### **Interests**

A043840 Gazette Notice declaring portion of No.57 State Highway to be a limited access road - 24.6.1974 at 9.30 am 12556905.1 Compensation Certificate pursuant to Section 19 Public Works Act 1981 by His Majesty the King - 9.9.2022 at 12:53 pm





**Search Copy** 



Identifier WN56C/966

Land Registration District Wellington

Date Issued 14 August 2000

**Prior References** WN56C/912


**Estate** Fee Simple

Area 1.0893 hectares more or less
Legal Description Lot 2 Deposited Plan 89255
Purpose Use in connection with a road.

**Registered Owners** Her Majesty the Queen

### Interests

B797277.4 Consent Notice pursuant to Section 221(1) Resource Management Act 1991 - 14.8.2000 at 3.16 pm





**Search Copy** 



Identifier WN56C/967

Land Registration DistrictWellingtonDate Issued14 August 2000

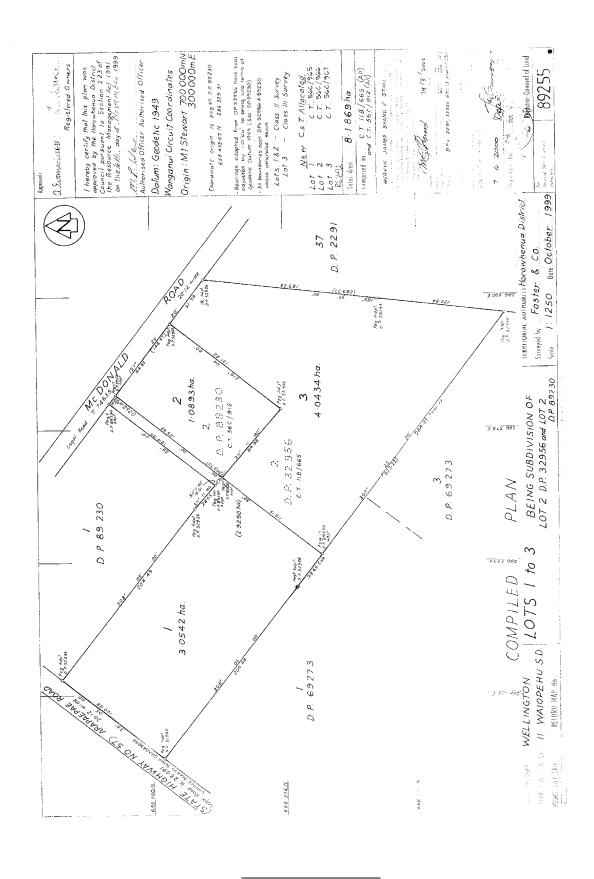
**Prior References** WN11B/665

**Estate** Fee Simple

Area 4.0434 hectares more or less
Legal Description Lot 3 Deposited Plan 89255
Purpose Use in connection with a road

**Registered Owners** Her Majesty the Queen

**Interests** 





**Search Copy** 



Identifier WN57C/122

Land Registration District Wellington

**Date Issued** 29 November 2000

Prior References WN12B/1383

**Estate** Fee Simple

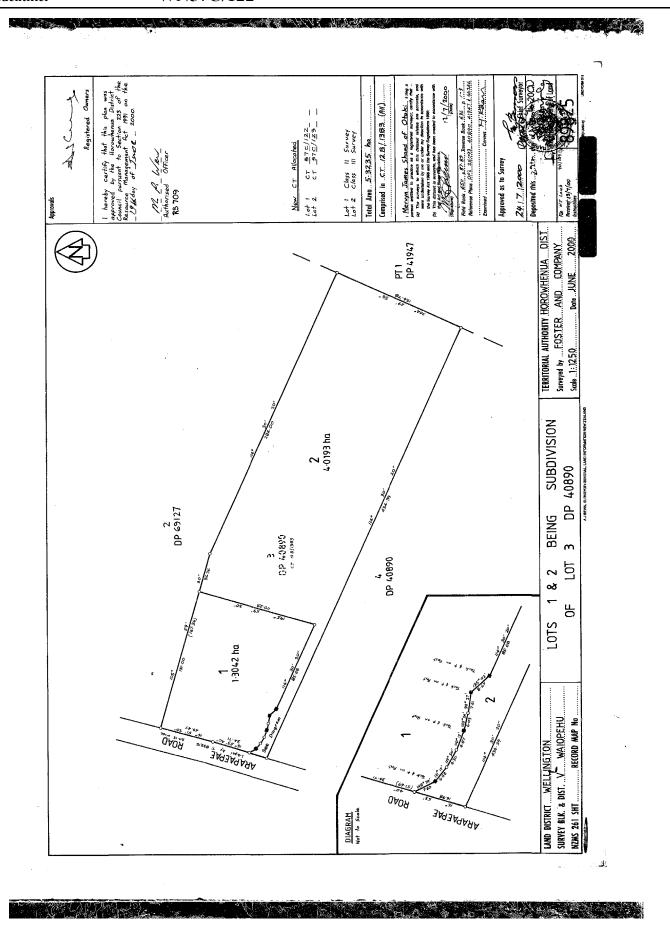
Area 1.3042 hectares more or less

Legal Description Lot 1 Deposited Plan 89825

Purpose for use in connection with a road

**Registered Owners** Her Majesty the Queen

Interests





**Search Copy** 



Identifier WN57C/123

Land Registration District Wellington

Date Issued 29 November 2000

Prior References WN12B/1383

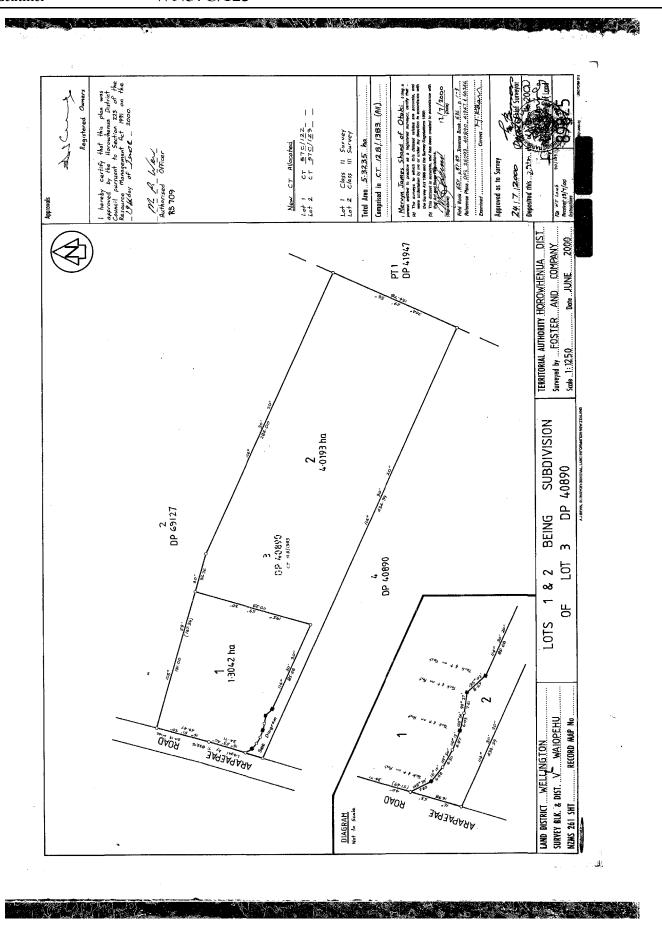
**Estate** Fee Simple

Area 4.0193 hectares more or less
Legal Description Lot 2 Deposited Plan 89825

**Registered Owners**Judy Kay Paulsen

#### **Interests**

11006539.1 Mortgage to Westpac New Zealand Limited - 25.1.2018 at 3:24 pm









Identifier WN57C/939

Land Registration District Wellington

Date Issued 18 December 2000

**Prior References** WN54B/743

**Estate** Fee Simple

Area 2.0895 hectares more or less
Legal Description Lot 5 Deposited Plan 90212

**Registered Owners** 

Shane Edward Saville as to a 1/2 share Virginia Thea Judd as to a 1/2 share

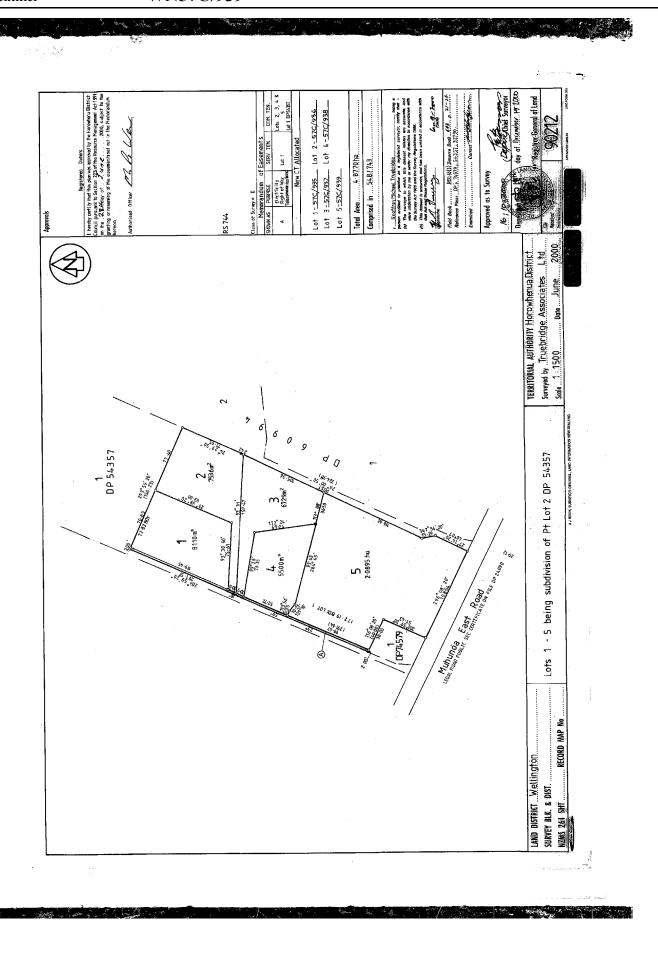
#### **Interests**

Subject to Section 206 Land Act 1924

Appurtenant hereto is a right of way and a right to power specified in Easement Certificate 709758.2 - 19.8.1985 at 2:10 pm

Appurtenant hereto is a right of way and rights to electricity and telecommunications as specified in Easement Certificate B815799.5 - 18.12.2000 at 3.55 pm

The easement specified in Easement Certificate B815799.5 is subject to Section 243 (a) Resource Management Act 1991 10261229.2 Mortgage to Westpac New Zealand Limited - 1.12.2015 at 10:39 am









Identifier WN59A/938

Land Registration District Wellington

Date Issued 20 July 2001

**Prior References** 

WN54D/917 WN722/42

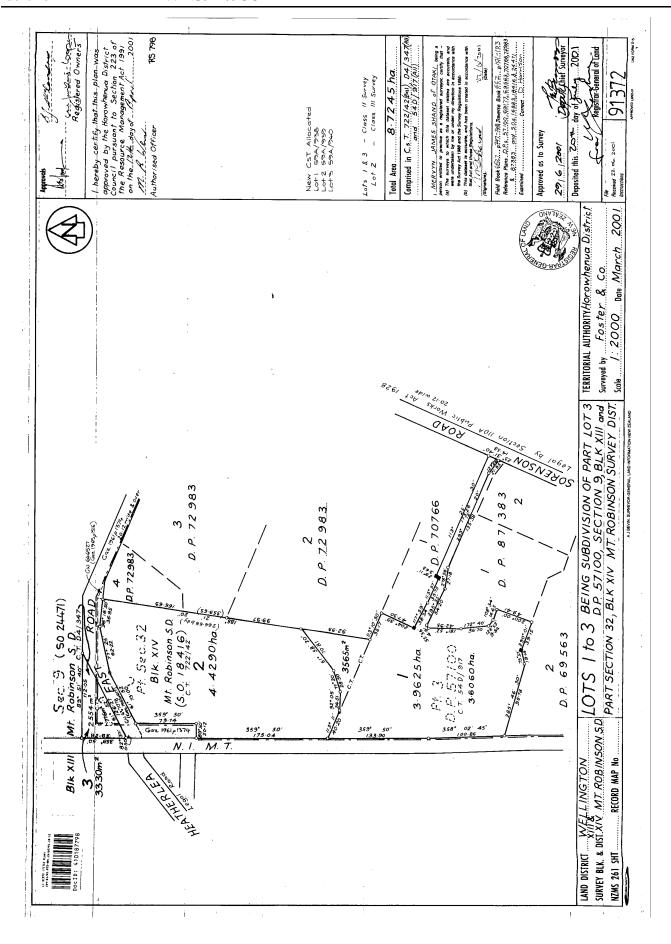
**Estate** Fee Simple

Area 3.9625 hectares more or less
Legal Description Lot 1 Deposited Plan 91372
Purpose Use in connection with a road

**Registered Owners** Her Majesty the Queen

### Interests

Subject to Section 206 Land Act 1924









Identifier WN92/162 Part-Cancelled

Land Registration District Wellington

Date Issued 25 January 1898

**Prior References** 

WN40/16 WN40/17

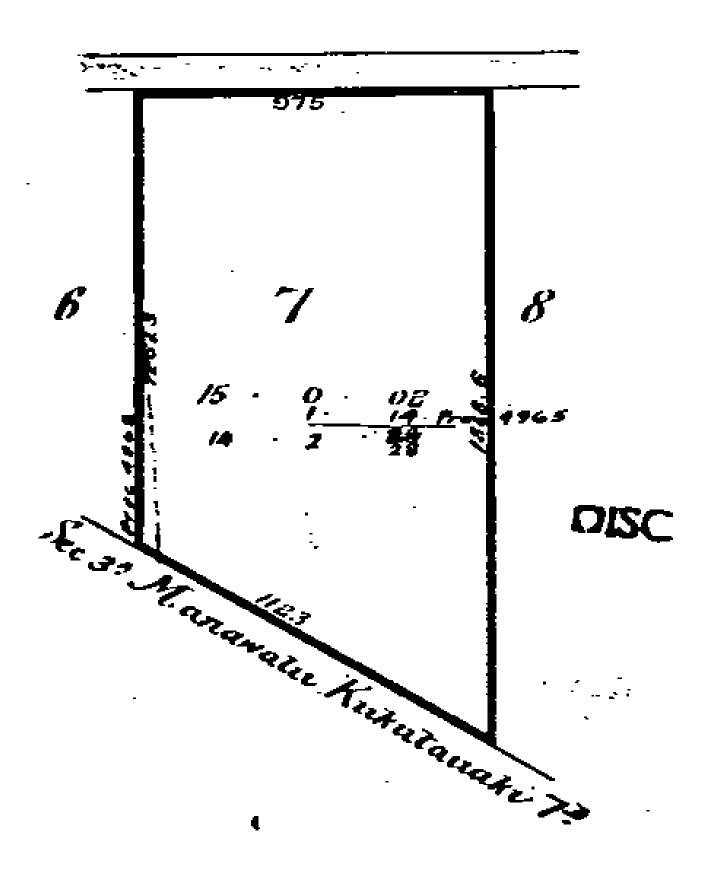
**Estate** Fee Simple

Area 6.0753 hectares more or less
Legal Description Lot 7 Deposited Plan 872

**Registered Owners**Jung Properties Limited

#### **Interests**

4965 Proclamation taking part (1 rood 14 perches) for road - 23.12.1953 at 10.00 am
A043839 Gazette Notice declaring portion of No.1 State Highway to be a limited access road - 24.6.1974 at 9.05 am
10785421.3 Mortgage to Bank of New Zealand - 18.5.2017 at 1:31 pm









**Part-Cancelled** 

Identifier WN118/138

Land Registration DistrictWellingtonDate Issued15 May 1902

**Prior References** 

WN53/13

**Estate** Fee Simple

**Area** 16.1874 hectares more or less

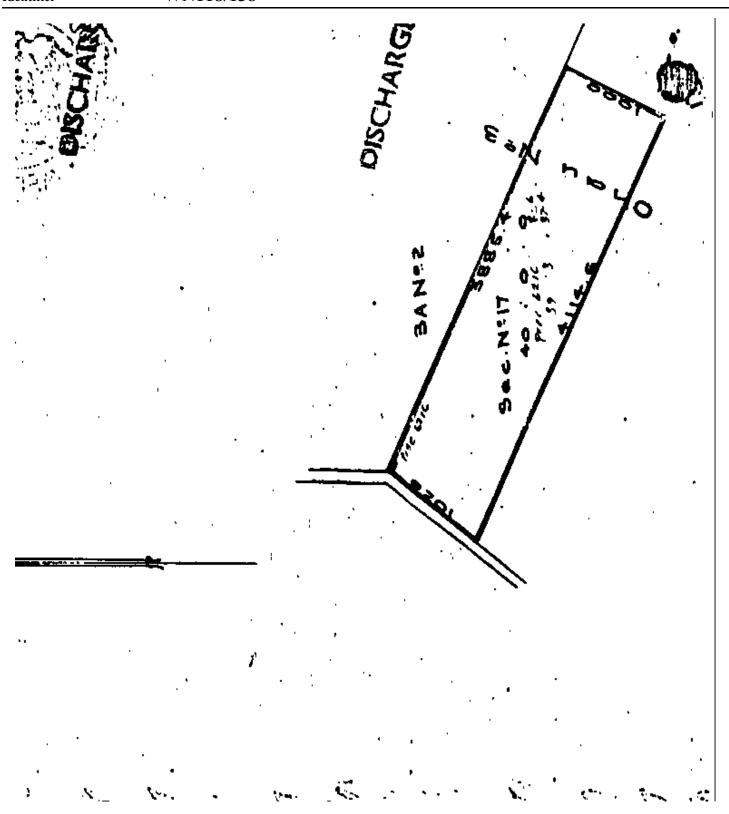
**Legal Description** Ohau 3 17 Block

**Registered Owners** Tommy Young

#### **Interests**

6216 Proclamation taking part (2.6 perches) for post and telegraph purposes (co-axial cable station) on and after 1st September 1958 - 17.9.1958 at 2.00 pm

806665 Gazette Notice declaring portion of No 1 State Highway (Awapuni- Bluff) to be a limited access road - 18.11.1969 at 1.31 pm









Identifier WN194/178

Land Registration District Wellington

Date Issued 20 December 1911

**Prior References** 

WN64/186 WN73/127

**Estate** Fee Simple

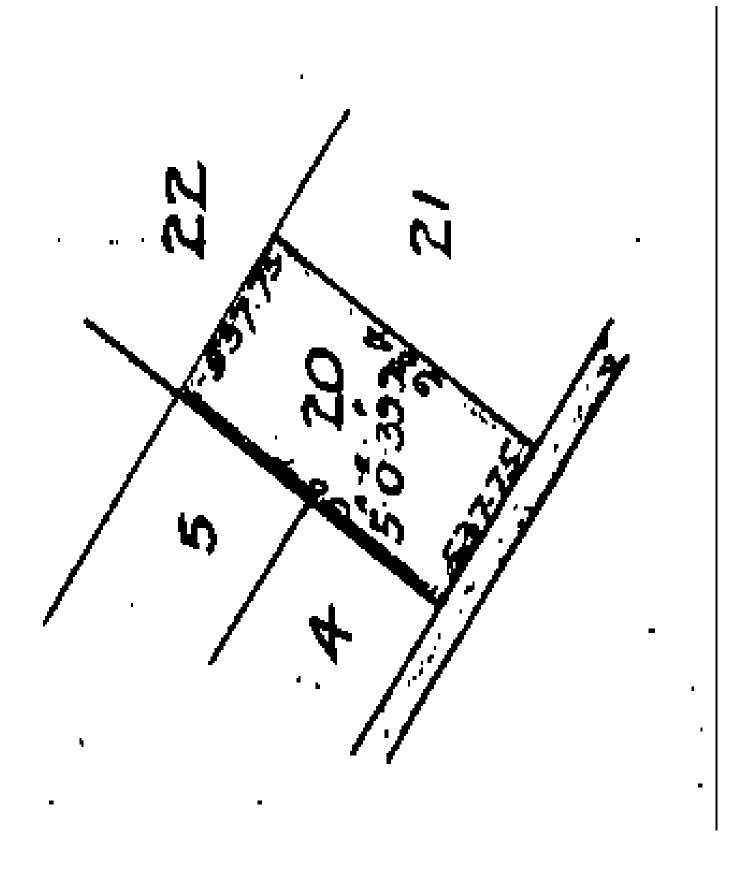
Area 2.1243 hectares more or less
Legal Description Lot 20 Deposited Plan 2291

**Registered Owners** 

John Alexander Pescini as to a 1/2 share

John Alexander Fluker and Donald Justin Pescini as to a 1/2 share

### **Interests**









Identifier WN327/59
Land Registration District Wellington

**Date Issued** 26 August 1925

**Prior References** 

WN119/41

**Estate** Fee Simple

**Area** 17.4242 hectares more or less

Legal Description Ohau 3 4A Block

**Registered Owners** 

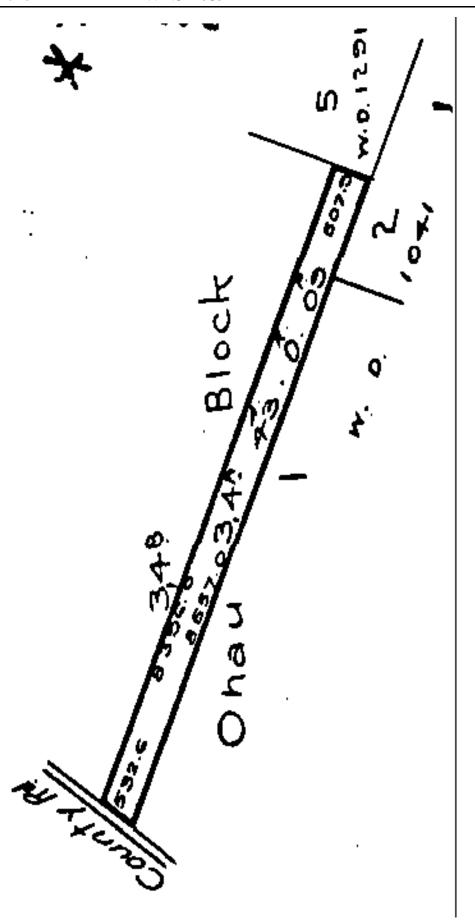
Janine Frances Winiata and Conway Patrick Winiata as Administrators

#### **Interests**

806665 Gazette Notice declaring the portion of State Highway No.1 (Awapuni-Bluff) to be a limited access road - 18.11.1969 at 1.31 pm

857407 Status Declaration by the Registrar of the Maori Land Court - 2.2.1971 at 9:02 am

12226437.1 Compensation Certificate pursuant to Section 19 Public Works Act 1981 by Her Majesty the Queen - 24.8.2021 at 10:39 am









Identifier WN454/48

Land Registration District Wellington

Date Issued 16 December 1936

**Prior References** 

WA 7/79 WNPR13/18

**Estate** Fee Simple

Area 5413 square metres more or less

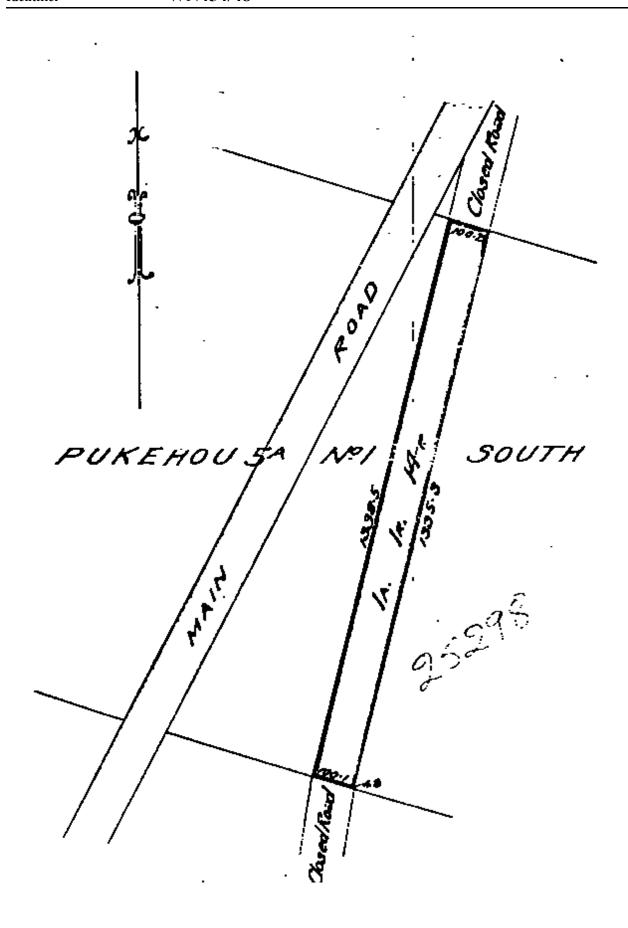
Legal Description Section 1 Survey Office Plan 17751

**Registered Owners** Ratanui Farm Limited

#### **Interests**

654819 STATUTORY LAND CHARGE PURSUANT TO THE STATUTORY LAND CHARGES REGISTRATION ACT 1928 - 8.12.1965 AT 9.01 AM

053660.1 Gazette Notice declaring portion of No. 1 State Highway to be a limited access road - 10.9.1974 at 9.30 am





**Search Copy** 



Identifier WN488/108

Land Registration District Wellington

Date Issued 09 October 1941

**Prior References** 

WN118/27

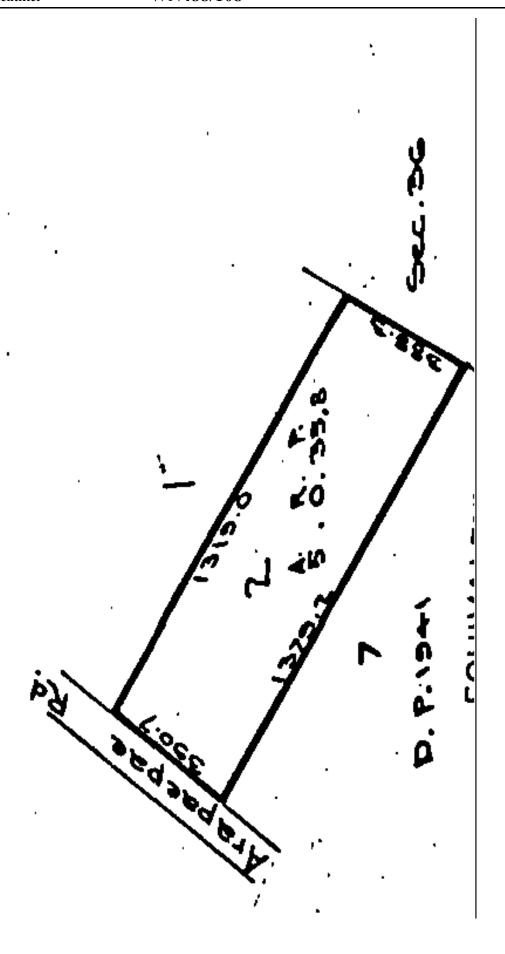
**Estate** Fee Simple

Area 2.1140 hectares more or less
Legal Description Lot 2 Deposited Plan 12297

**Registered Owners**Sheryl Christina Tonks

#### **Interests**

A043840 Gazette Notice declaring part of State Highway No 57 to be a limited access road - 24.6.1974 at 9.30 am









Identifier WN509/166

Land Registration DistrictWellingtonDate Issued29 August 1945

**Prior References** WN488/109

**Estate** Fee Simple

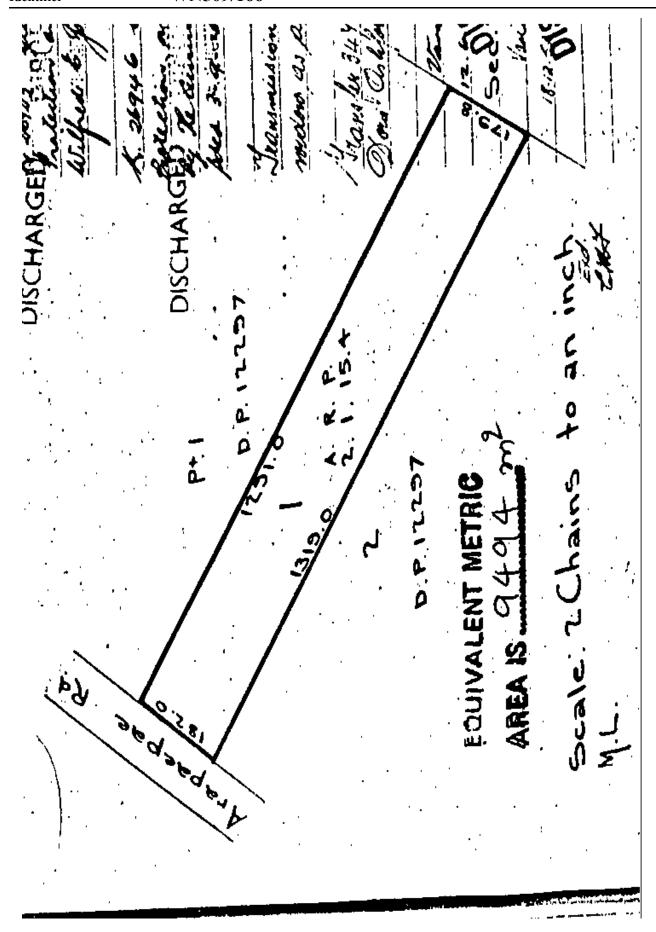
Area 9495 square metres more or less
Legal Description Lot 1 Deposited Plan 13107

**Registered Owners** 

Housing New Zealand Corporation

#### **Interests**

A043840 Gazette Notice declaring portion of No 57 State Highway to be a limited access road - 24.6.1974 at 9.30 am





**Search Copy** 



Identifier WN527/160

Land Registration District Wellington

Date Issued 08 July 1947

**Prior References** 

WN213/93

**Estate** Fee Simple

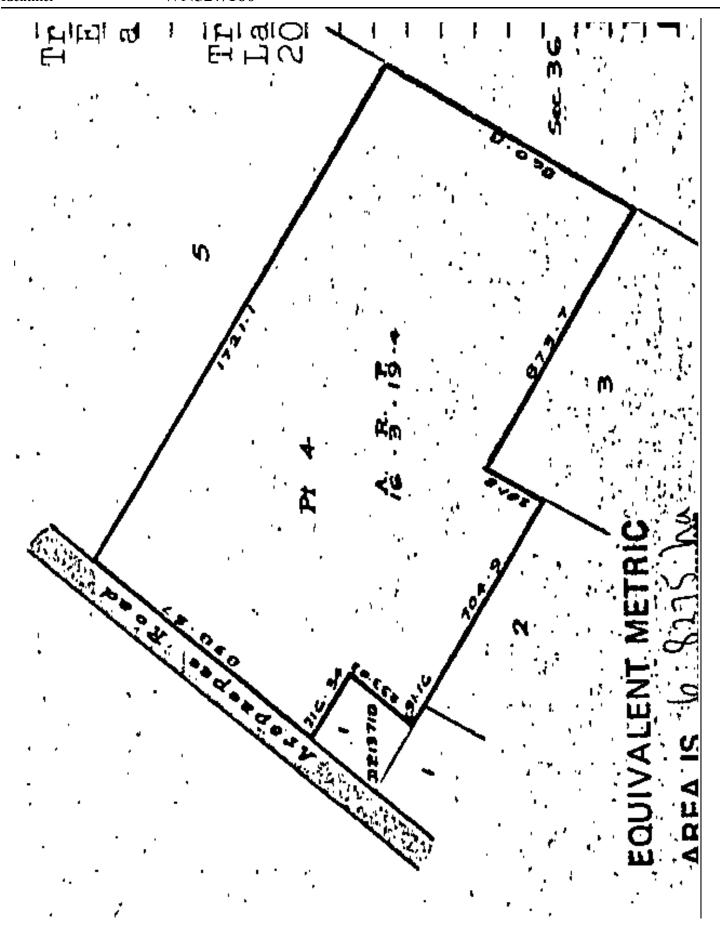
Area 6.8276 hectares more or less
Legal Description Part Lot 4 Deposited Plan 1941

**Registered Owners** 

John Alexander Pescini and John Alexander Fluker

#### **Interests**

A043840 Gazette Notice declaring portion of No 57 State Highway to be a limited access road - 24.6.1974 at 9.30 am





**Search Copy** 



Identifier WN533/49

Land Registration District Wellington
Date Issued 23 January 1948

**Prior References** WN488/109

**Estate** Fee Simple

Area 1.0739 hectares more or less

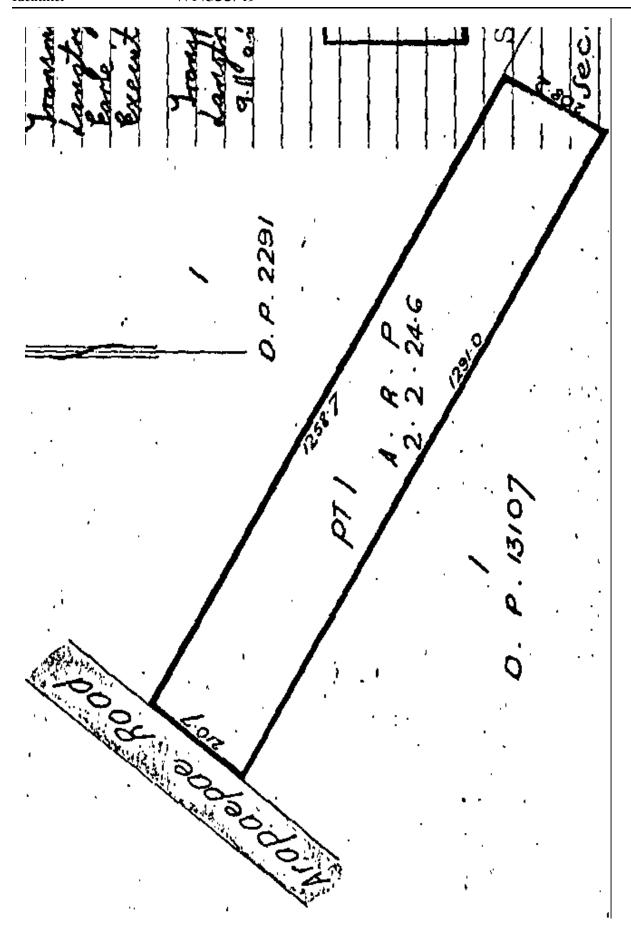
Legal Description Part Lot 1 Deposited Plan 12297

**Registered Owners** 

Housing New Zealand Corporation

#### **Interests**

A043840 Gazette Notice declaring portion of No.57 State Highway to be a limited access road - 24.6.1974 at 9.30 am









Identifier WN548/108 Part-Cancelled

Land Registration District Wellington
Date Issued 28 July 1949

**Prior References** 

WN178/167 WN308/281

**Estate** Fee Simple

**Area** 89.8316 hectares more or less

**Legal Description** Part Muhunoa 1B2E Block, Part Ohau 3

11C Block and Part Ohau 3 11D Block

#### **Registered Owners**

Mary Jean Kilsby, Daniel John Kilsby-Halliday, Matthew Jacob Kilsby-Halliday and Geoffrey Stewart Lewis

#### **Interests**

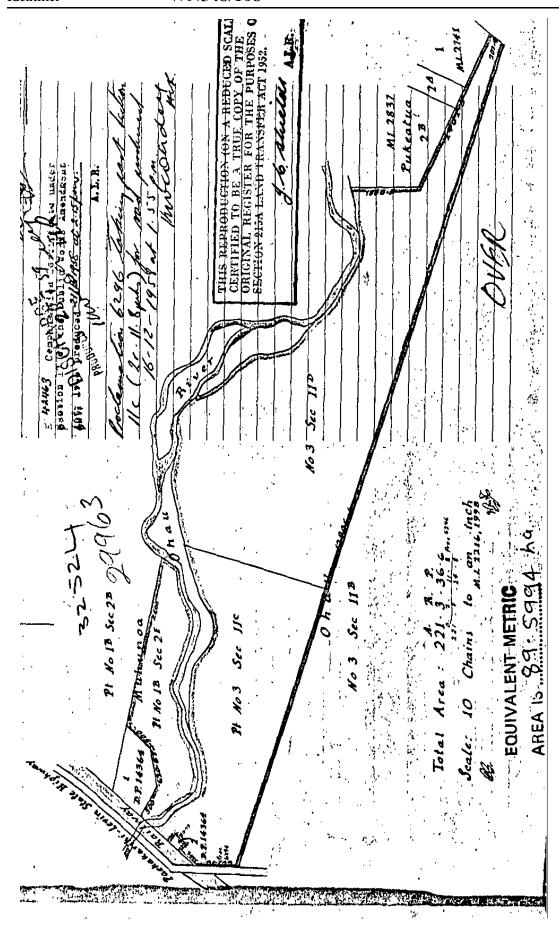
6296 Proclamation taking part of Ohau 3 11C Block (2r. 11.8 perches) for road - 16.12.1958 at 1.55 pm

806665 Gazette Notice declaring portion of No. 1 State Highway (Awanui - Bluff) to be a limited access road - 18.11.1969 at 1.31 pm

Subject to anchorage and ancilliary rights over part coloured yellow on DP 32524 created by Transfer 876747 - 25.6.1971 at 10.45 am

876747 Transfer granting a Profit a Prendre in respect of shingle, gravel and sand over part of the within land coloured yellow over blue on DP 32524 to Ohau Shingle Supplies Limited - 25.6.1971 at 10.45 am

11822641.1 Compensation Certificate pursuant to Section 19 Public Works Act 1981 by Her Majesty the Queen - 7.8.2020 at 3:43 pm









WN601/184 **Identifier** 

Land Registration District Wellington

**Date Issued** 09 September 1953

**Prior References** 

WN247/152

**Estate** Fee Simple

Area 1012 square metres more or less Lot 1 Deposited Plan 16826 **Legal Description** 

**Registered Owners** 

Gordon Nigel Scott and Natalie Patricia Scott

#### **Interests**

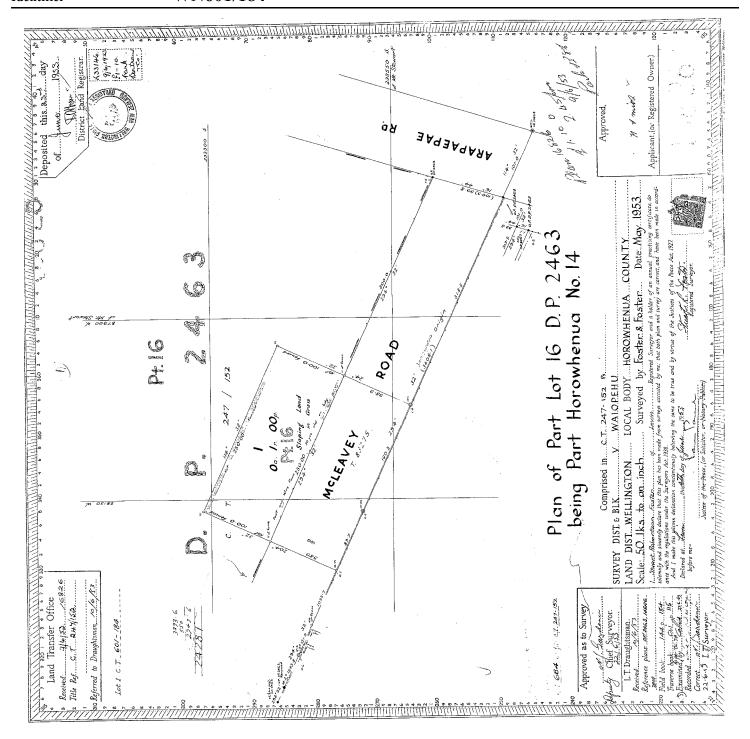
Subject to the easements created by Transfer 108446

B662403.2 Mortgage to Bank of New Zealand - 23.4.1998 at 3.26 pm

10450680.1 Variation of Mortgage B662403.2 - 10.6.2016 at 2:55 pm

12455839.1 Compensation Certificate pursuant to Section 19 Public Works Act 1981 by Her Majesty the Queen -

13.5.2022 at 7:00 am









Identifier WN614/92

Land Registration District Wellington

Date Issued 25 June 1954

**Prior References** 

WN60/73

**Estate** Fee Simple

**Area** 45.3096 hectares more or less

Legal Description Part Ohau 3 1 Block and Ohau 3,2 Block

**Registered Owners** 

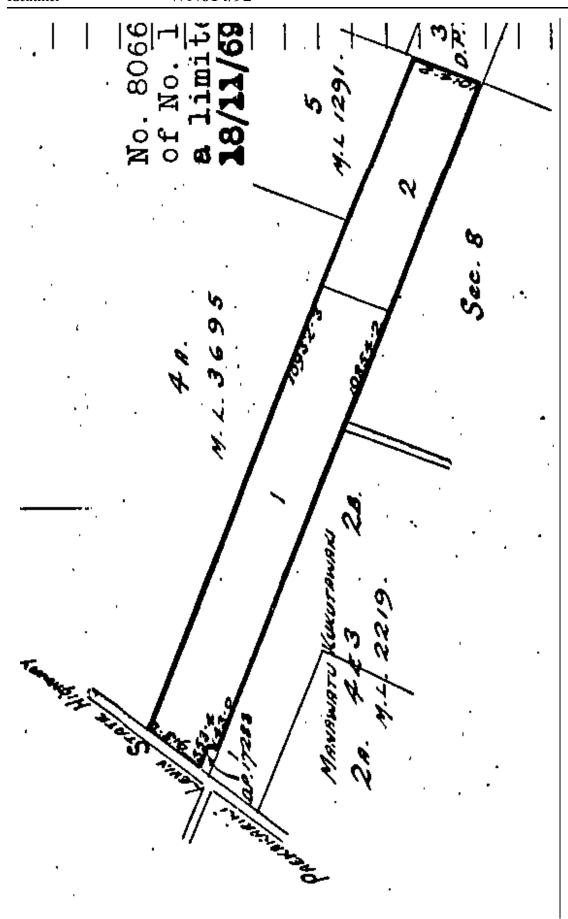
Grace Kathleen Ann Lander as to a 1/2 share

Grace Kathleen Ann Lander and Daryl Hamish McLaren as to a 1/2 share as Executors

#### **Interests**

806665 Gazette Notice declaring the adjoining No. 1 State Highway ( Awapuni-Bluff) to be a limited access road - 18.11.1969 at 1.31 pm

B534378.1 Forestry Right pursuant to the Forestry Rights Registration Act 1983 over part herein for a term commencing on 1.5.1996 and expiring on 1.6.2026 to Lander Farm Forestry Limited - 16.8.1996 at 9.09 am









WN675/93 **Identifier** Land Registration District Wellington 13 October 1955

**Prior References** WN295/112

**Date Issued** 

**Estate** Fee Simple

Area 7.7902 hectares more or less Ohau 3A Sec 2 Sub. 4A 1A Block **Legal Description** 

**Registered Owners** 

Dennis Hines as to 56.0 shares

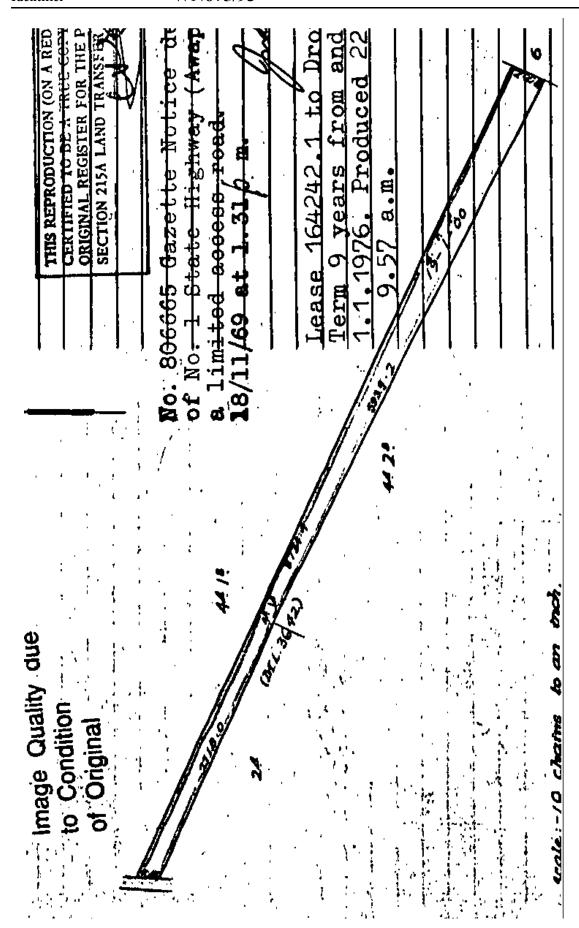
Evelyn Paekau (also known as Evelyn Takotorau Paekau) and Ollivier Robin Hera Connelly as to 3024.0 shares as Trustees jointly

#### **Interests**

The proprietors listed above hold the shares out of a total of 3,080.0000 shares.

806665 Gazette Notice declaring the adjoining State Highway No. 1 (Awapuni-Bluff) to be a limited access road -18.11.1969 at 1.31 pm

7761183.2 Status Order determining the status of the within land to be Maori Freehold Land - 27.3.2008 at 9:00 am





## Report on Maori Land details for the following Record(s) of Title



Record(s) of Title WN675/93

Identified as potentially Maori Freehold Land

\*\*\* End of Report \*\*\*







Identifier WN955/93

Land Registration District Wellington
Date Issued 30 May 1961

**Prior References** 

WN808/52

**Estate** Fee Simple

Area 2.1246 hectares more or less
Legal Description Lot 2 Deposited Plan 21965

**Registered Owners** 

Cindy Susan Pender and David Lawson James Elder

#### **Interests**

Appurtenant hereto are water rights created by Transfer 426476

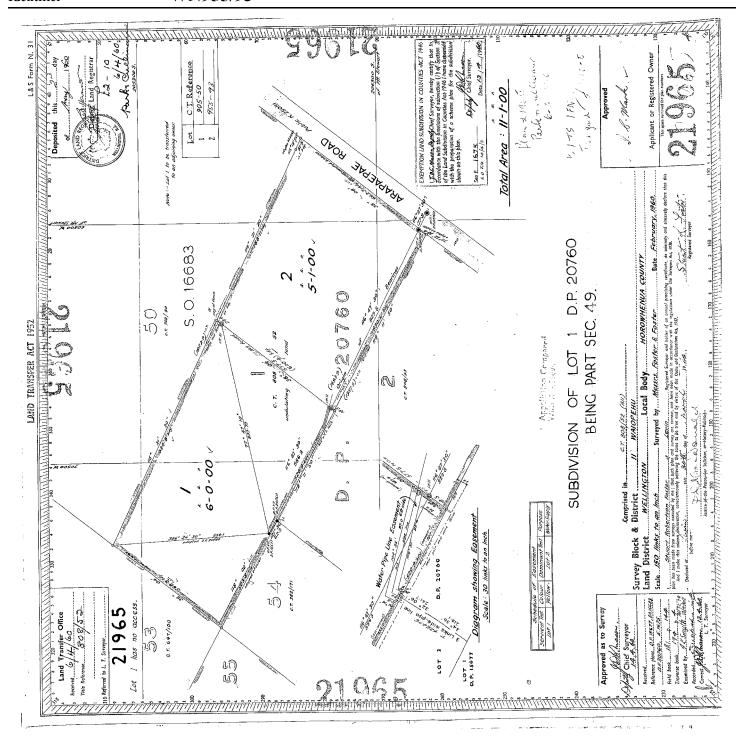
Appurtenant hereto are water rights created by Transfer 466727

Subject to Section 206 Land Act 1924

Subject to Section 8 Coal Mines Amendment Act 1950

A043840 Gazette Notice declaring portion of No.57 State Highway to be a limited access road - 24.6.1974 at 9.30 am

12467092.3 Mortgage to Bank of New Zealand - 7.6.2022 at 3:47 pm









Identifier WN985/25

Land Registration District Wellington

**Date Issued** 17 November 1961

**Prior References** 

WN744/46

**Estate** Fee Simple

Area 5.9792 hectares more or less
Legal Description Lot 2 Deposited Plan 23429

**Registered Owners** 

Harry Young, Kathleen Young and Ken Young

#### **Interests**

Subject to a right of way over part created by Transfer 404377

Subject to Section 59 Land Act 1948 (affects the part formerly Section 67 Horowhenua East Settlement)

Subject to Section 8 Coal Mines Amendment Act 1950 (affects the part formerly Section 66 Horowhenua East Settlement)









Identifier WNA1/17
Land Registration District Wellington

Date Issued 04 December 1961

**Prior References** 

WN69/109

**Estate** Fee Simple

Area 37.5902 hectares more or less

Legal Description Lot 2 Deposited Plan 415

Purpose For use in connection of a Road

**Registered Owners** Her Majesty The Queen

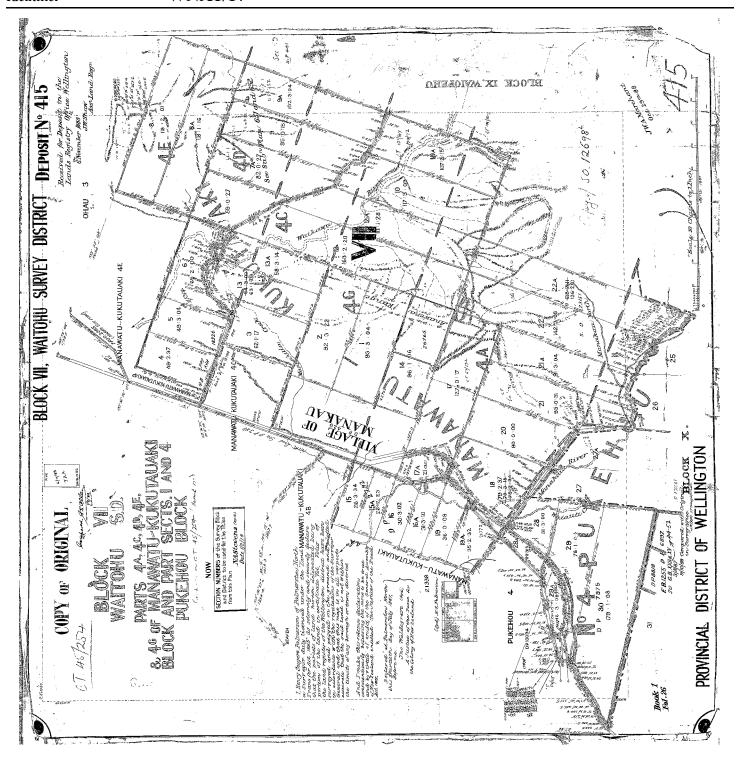
#### Interests

Subject to the reservation as to coal, gold and silver set out in No.516880

6198919.1 Open Space Covenant pursuant to Section 22 Queen Elizabeth The Second National Trust Act 1977 - 1.11.2004 at 9:00 am. (affects part)

Subject to a right of way, right to convey electricity, telecommunication and computer media over part marked D on DP 407447 created by Easement Instrument 8027521.5 - 20.2.2009 at 1:01 pm

The easements created by Easement Instrument 8027521.5 are subject to Section 243 (a) Resource Management Act 1991









Identifier WNA2/963

Land Registration District Wellington

Date Issued 21 June 1962

**Prior References** 

WN311/194 WN454/74 WN980/32

**Estate** Fee Simple

**Area** 8.3540 hectares more or less

**Legal Description** Part Lot 5-6 Deposited Plan 4291 and

Section 8 Block XIII Mt Robinson Survey

District

**Registered Owners** 

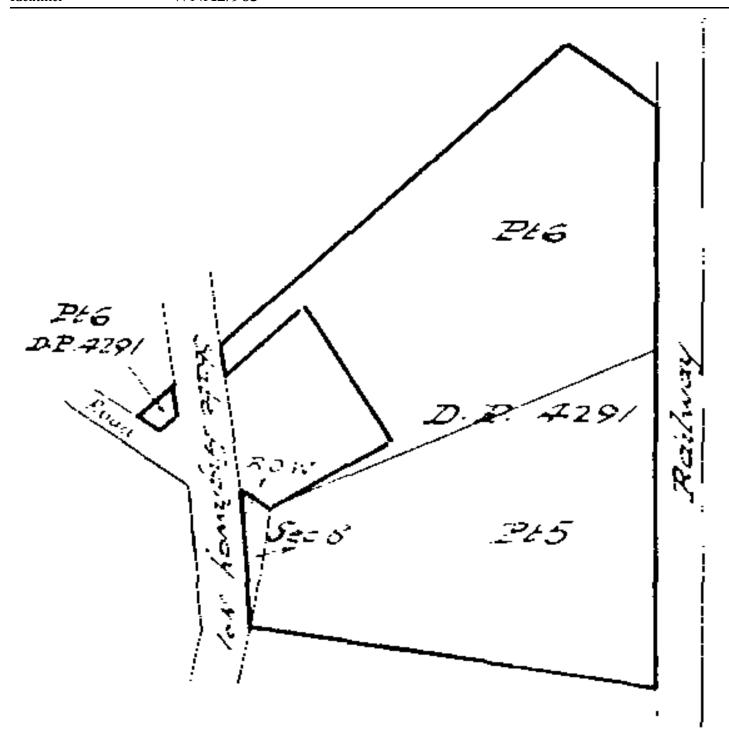
Hok Yin Young and Pui Wa Young

#### **Interests**

Subject to Section 8 Coal Mines Amendment Act 1950(affects Section 8 Block XIII)

Subject to a right of way over part created by Transfer 527694 (affects Secction 8 Block XIII)

A043839 Gazette Notice declaring portion of No 1 State Highway to be a limited access road - 24.6.1974 at 9.05 am





**Search Copy** 



Identifier WNA4/1323

Land Registration District Wellington

Date Issued 18 February 1963

**Prior References** WN326/107

**Estate** Fee Simple

Area 27.2278 hectares more or less
Legal Description Part Lot 3 Deposited Plan 6490

**Registered Owners** 

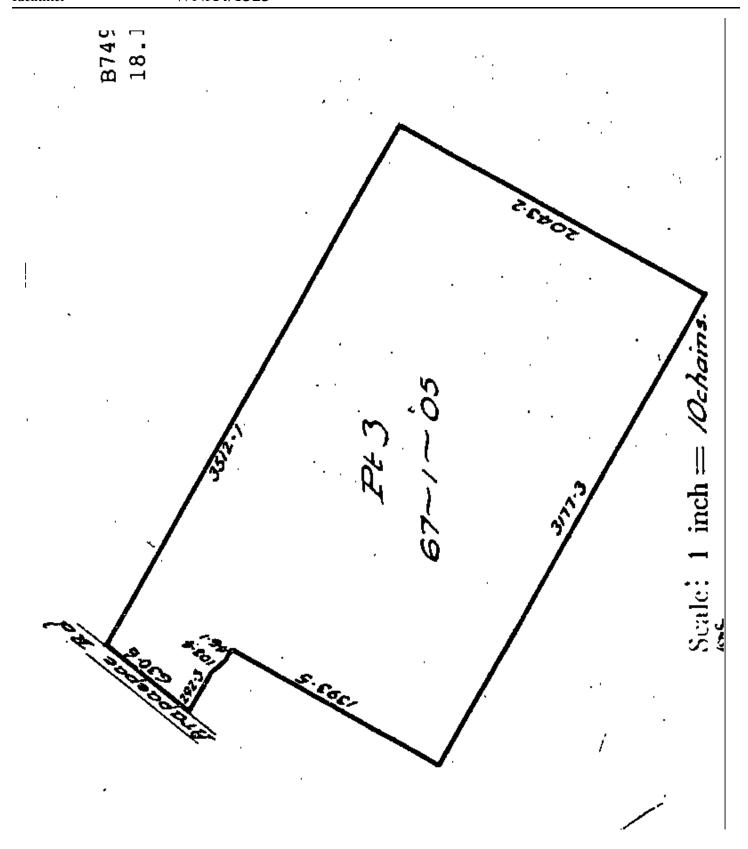
James McDonnell Limited

#### **Interests**

B250753.1 Gazette Notice (Gaz 1991 page 3670) declaring State Highway No 57 to be a limited access road - 26.8.1992 at 9.26 am

8570168.2 Mortgage to Rabobank New Zealand Limited - 1.9.2010 at 2:24 pm

11773788.1 Compensation Certificate pursuant to Section 19 Public Works Act 1981 by Her Majesty The Queen - 15.6.2020 at 2:55 pm





**Search Copy** 



Identifier

WNE1/1404

Land Registration District Wellington

**Date Issued** 

04 March 1966

**Prior References** 

WN295/112

**Estate** Fee Simple

Area 7.7042 hectares more or less

Legal Description Ohau 3A Sec 2 Sub 4A1C2 Block

**Registered Owners** 

Allen Charles Wyllie as to a 48.849 share Beverley Te Hiwi as to a 18.996 share

Bridget Barbara Winiata as to a 405.314 share

Eileen May Wyllie as to a 48.849 share Erica Irene Wyllie as to a 48.848 share Haana Ann Lawton as to a 405.315 share

Iona Lee Wyllie as to a 48.848 share

John Manuriki Te Hiwi as to a 341.938 share

Judith Te Hiwi as to a 18.996 share

Lesley Rameka as to a 48.848 share

Martin Grant Wyllie as to a 48.848 share

Mary Barrett as to a 270.21 share

Moira Joe as to a 270.21 share

Nanu She Cheong as to a 270.209 share

Reuben Hohipua Te Hiwi as to a 18.997 share

Vernon James Wyllie as to a 48.848 share

Gordon Gregory as to a 42.743 share

Samel Gregory as to a 42.743 share

Suzanne Gregory as to a 42.742 share

Jeanette Gregory as to a 42.742 share

Tracey Maria Gregory as to a 42.742 share

Paul John Gregory as to a 42.742 share

Leslie Karanama Gregory as to a 42.742 share

Mathew Carey Gregory as to a 42.742 share

Hineheru Phyllis Lewis for a life interest with remainder to Vernon James Wyllie (1/28 share), Martin Grant Wyllie (1/28 share), Lesley Rameka (1/28 share), Iona Lee Wyllie (1/28 share), Erica Irene Wyllie (1/28 share), Eileen May Wyllie (1/28 share), Allen Charles Wyllie (1/28 share), Reuben Hohipua Te Hiwi (1/12 share), Beverley Te Hiwi (1/12 share), Judith Te Hiwi (1/12 share), John Manuriki Te Hiwi (1/4 share), Gordon Gregory (1/32 share), Samel Gregory (1/32 share), Suzanne Gregory (1/32 share), Jeanette Gregory (1/32 share), Tracey Maria Gregory (1/32 share), Paul John Gregory (1/32 share), Leslie Karanama Gregory (1/32 share) and Mathew Carey Gregory (1/32 share) as to a 113.98 share

Shane Murray Dysart for a life interest with remainder to Vernon James Wyllie (1/28 share), Martin Grant Wyllie (1/28 share), Iona Lee Wyllie (1/28 share), Lesley Rameka (1/28 share), Erica Irene Wyllie (1/28 share), Allen Charles Wyllie (1/28 share), Eileen May Wyllie (1/28 share), Reuben Hohipua Te Hiwi (1/12 share), Beverley Te Hiwi (1/12 share), Judith Te Hiwi (1/12 share), John Manuriki Te Hiwi (1/4 share), Gordon Gregory (1/32 share), Samel Gregory (1/32 share), Suzanne Gregory (1/32 share), Jeanette Gregory (1/32 share), Tracey Maria Gregory (1/32 share), Paul John Gregory (1/32 share), Leslie Karanama Gregory (1/32 share) and Mathew Carey Gregory (1/32 share) as to a 113.979 share

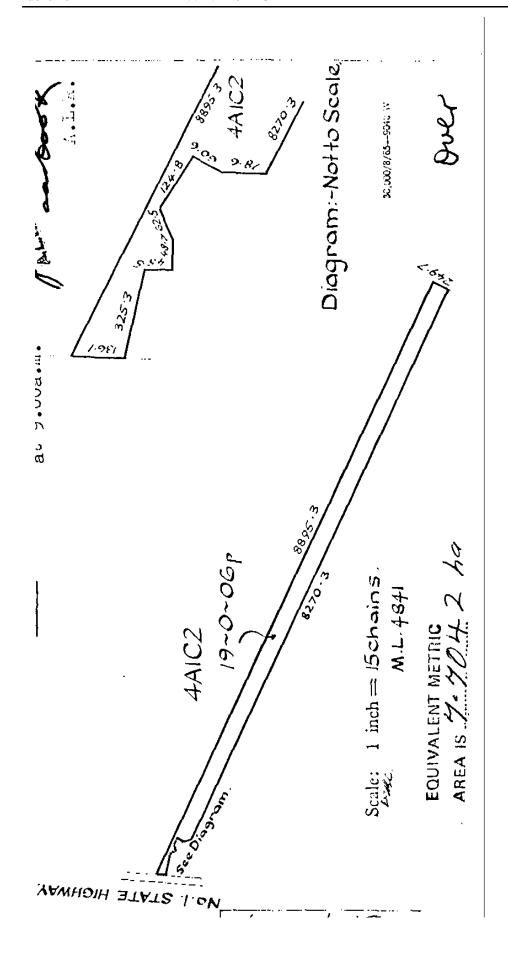
Whaaki Quinton Francis Lewis for a life interest with remainder to Vernon James Wyllie (1/28 share), Martin Grant Wyllie (1/28 share), Lesley Rameka (1/28 share), Iona Lee Wyllie (1/28 share), Erica Irene Wyllie (1/28 share), Eileen May Wyllie (1/28 share), Allen Charles Wyllie (1/28 share), Reuben Hohipua Te Hiwi (1/12 share), Beverley Te Hiwi (1/12 share), Judith Te Hiwi (1/12 share), John Manuriki Te Hiwi (1/4 share), Gordon Gregory (1/32 share), Samel Gregory (1/32 share), Suzanne Gregory (1/32 share), Jeanette Gregory (1/32 share), Tracey Maria Gregory (1/32 share), Paul John Gregory (1/32 share), Leslie Karanama Gregory (1/32 share) and Mathew Carey Gregory (1/32 share) as to a 113.98 share

#### **Interests**

The proprietors listed above hold the shares out of a total of 3046.000 shares.

806665 Gazette Notice declaring the adjoining No. 1 State Highway (Awapuni-Bluff) to be a limited access road - 18.11.1969 at 1.31 pm

7862431.1 Status Order determining the status of the within land to be Maori Freehold Land - 30.6.2008 at 9:00 am





## Report on Maori Land details for the following Record(s) of Title



Record(s) of Title WNE1/1404

Identified as potentially Maori Freehold Land

\*\*\* End of Report \*\*\*



**Search Copy** 



Identifier WNE3/182

Land Registration District Wellington

**Date Issued** 31 May 1966

**Prior References** WN295/111

**Estate** Fee Simple

**Area** 9814 square metres more or less

Legal Description Ohau 3A2 4B3 Block

**Registered Owners** 

Frederick Paul Van Iddekinge, Kileva Alauta Van Iddekinge and Hartham Trustees Limited

#### **Interests**

806665 Gazette Notice declaring portion of No 1 State Highway (Awanui-Bluff) to be a limited access road - 18.11.1969 at 1.31 pm

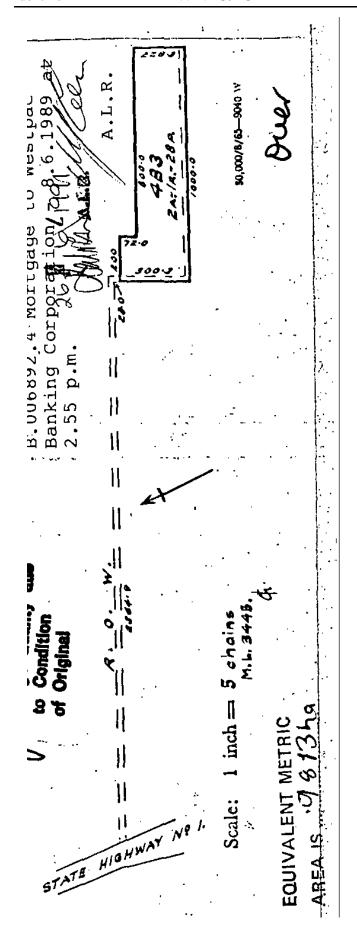
Appurtenant hereto is a private right of way created by Partition Order 714030.2

B707178.2 Notice pursuant to Section 93 Transit New Zealand Act 1989 - 15.2.1999 at 9.05 am

Subject to rights of way, a right to convey electricity, telecommunications and computer media over parts marked A, B and C all on DP 80504 created by Easement Instrument 7681524.6 - 17.1.2008 at 9:00 am

Appurtenant hereto are rights of way created by Easement Instrument 7681524.6 - 17.1.2008 at 9:00 am

9841798.2 Mortgage to ANZ Bank New Zealand Limited - 17.9.2014 at 3:48 pm





**Search Copy** 



Identifier WNE4/997

Land Registration District Wellington

**Date Issued** 01 September 1966

**Prior References** 

WNB3/792

**Estate** Fee Simple

Area 2.0361 hectares more or less

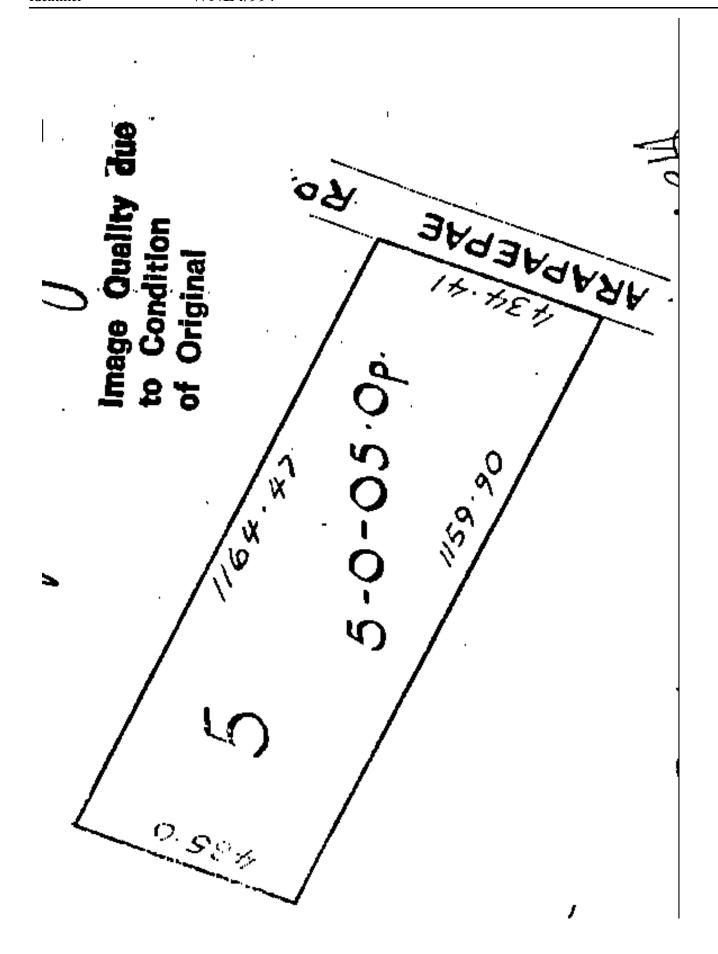
Legal Description Lot 5 Deposited Plan 25093

Purpose For use in connection with a road

**Registered Owners** Her Majesty the Queen

#### Interests

Subject to Section 206 Land Act 1924





**Search Copy** 



Identifier WNF2/142

Land Registration District Wellington

Date Issued 15 December 1966

**Prior References** 

WN305/61

**Estate** Fee Simple

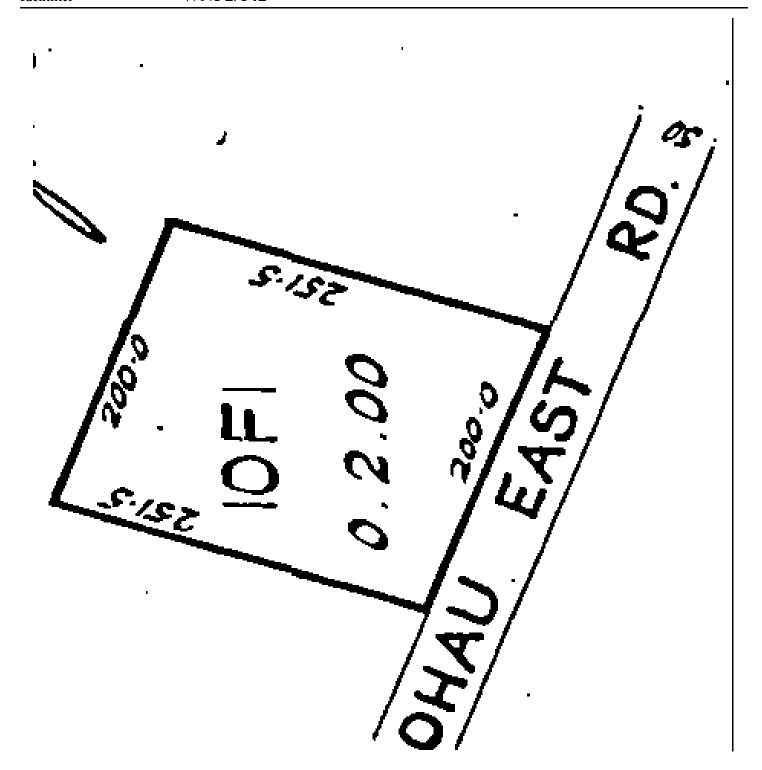
**Area** 2023 square metres more or less

Legal Description Ohau 3 10F1 Block

**Registered Owners**Joanne Kay Williams

#### **Interests**

11244667.4 Mortgage to Westpac New Zealand Limited - 12.10.2018 at 1:09 pm





**Search Copy** 



Identifier WNF2/764

Land Registration District Wellington

Date Issued 01 March 1967

**Prior References** 

WN280/79

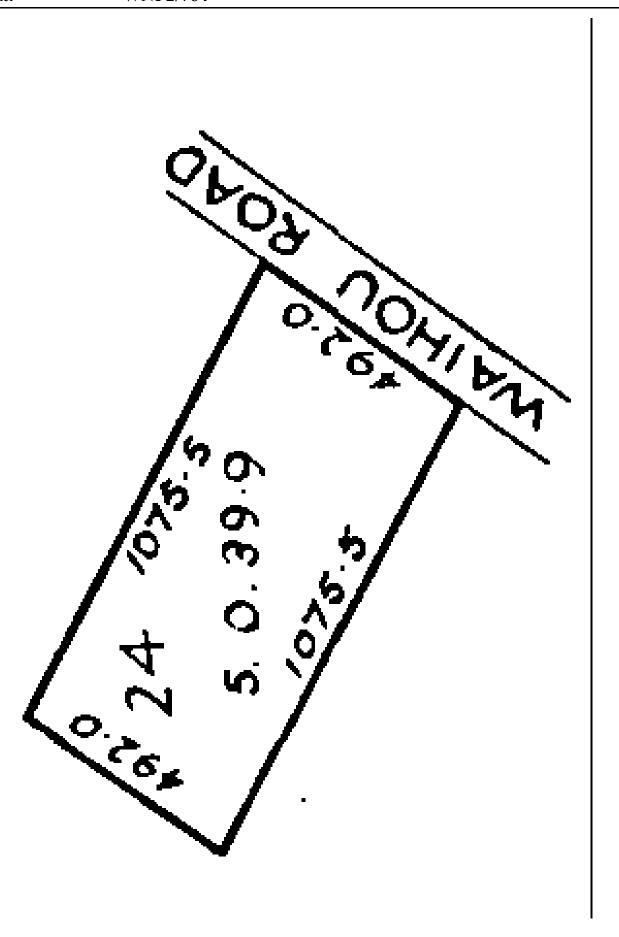
**Estate** Fee Simple

Area 2.1243 hectares more or less
Legal Description Lot 24 Deposited Plan 2291

**Registered Owners**Jeanette Heather Wilson

#### **Interests**

12526343.1 Compensation Certificate pursuant to Section 19 Public Works Act 1981 by Her Majesty the Queen - 4.8.2022 at 7:00 am









Identifier WNF2/1350

Land Registration District Wellington

Date Issued 01 March 1967

**Prior References** WN280/79

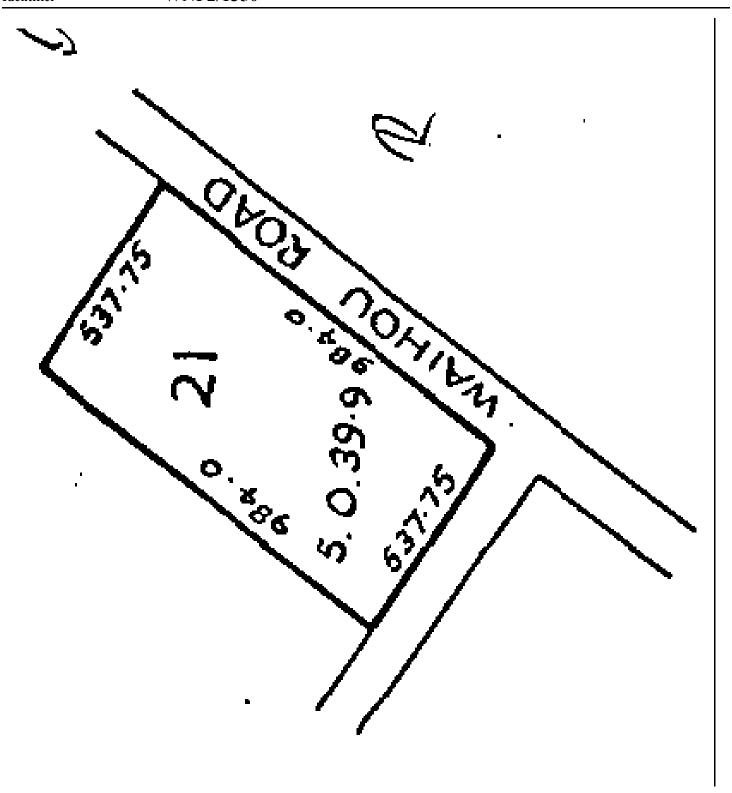
**Estate** Fee Simple

Area 2.1243 hectares more or less
Legal Description Lot 21 Deposited Plan 2291

**Registered Owners** 

Ewen Malcolm Vile as to a 1/2 share Faye Lexia Vautier as to a 1/2 share

**Interests** 





**Search Copy** 



Identifier WNF2/1351

Land Registration District Wellington

Date Issued 01 March 1967

**Prior References** WN280/79

**Estate** Fee Simple

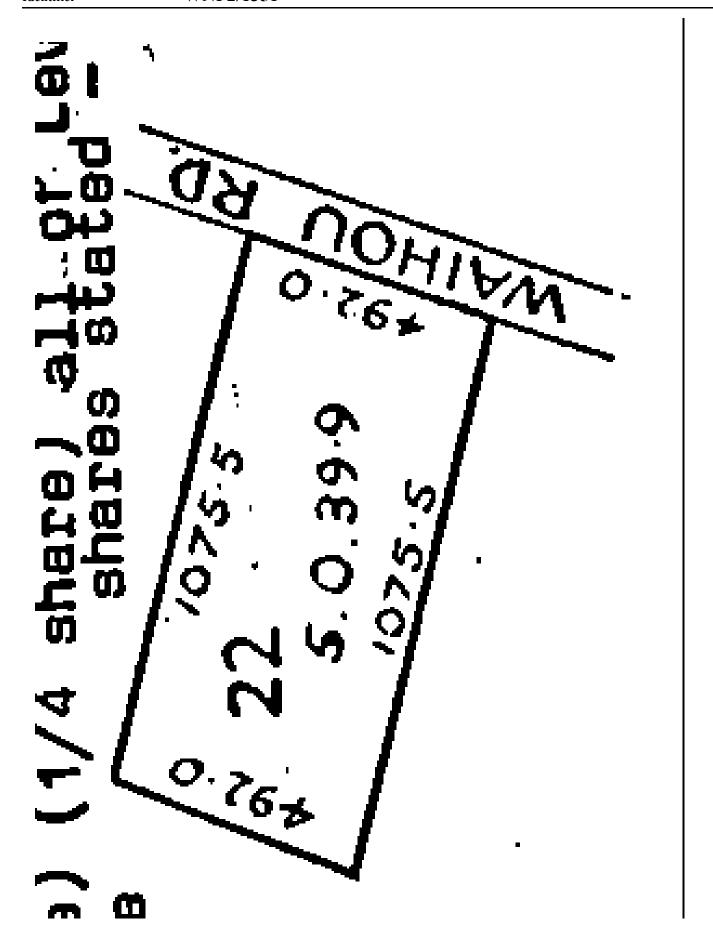
Area 2.1243 hectares more or less

Legal Description Lot 22 Deposited Plan 2291

Purpose For use in connection with a road

**Registered Owners** Her Majesty The Queen

Interests





**Search Copy** 



Identifier WNF2/1352

Land Registration District Wellington

Date Issued 01 March 1967

**Prior References** 

WN280/79

**Estate** Fee Simple

Area 2.1243 hectares more or less
Legal Description Lot 23 Deposited Plan 2291

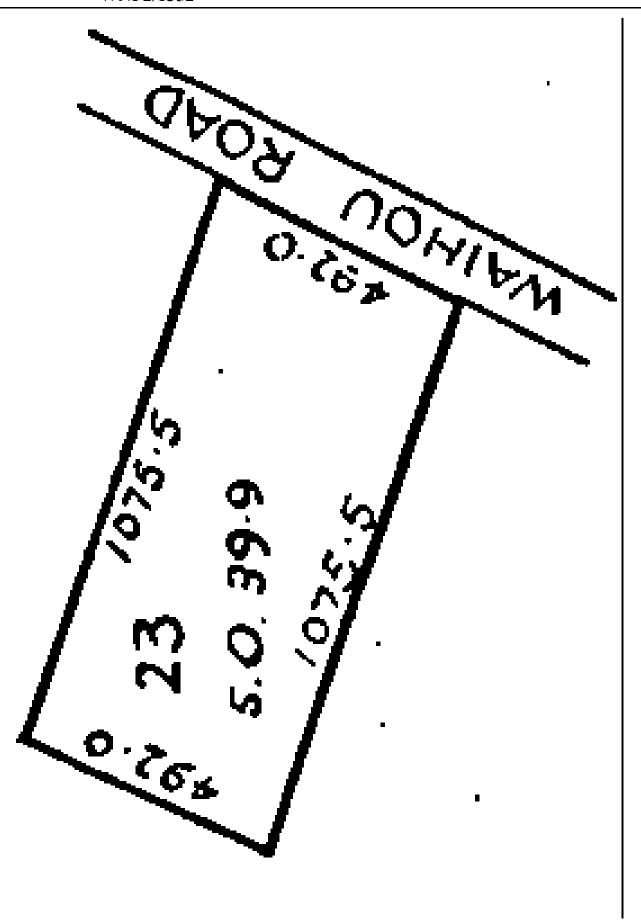
**Registered Owners** 

Heather Joy Drummond, Murray Robert Drummond and Todd Whitehouse Trustees (2017) Limited

#### **Interests**

9717484.2 Mortgage to ANZ Bank New Zealand Limited - 16.5.2014 at 12:55 pm

12465044.1 Compensation Certificate pursuant to Section 19 Public Works Act 1981 by Her Majesty the Queen - 23.5.2022 at 10:35 am





**Search Copy** 



Identifier WNF3/275

Land Registration District Wellington

Date Issued 23 March 1967

**Prior References** 

WN229/54

**Estate** Fee Simple

Area 2.2890 hectares more or less
Legal Description Lot 26 Deposited Plan 2291
Purpose Connection with a road

**Registered Owners** Her Majesty the Queen

Interests

