

Proposed Designation

Noise contours

50-55 dB

55-60 dB

60-65 dB

65-70 dB

PPF

Category A (New Road)

Category B (New Road)

Category A (Altered Road)

Category B (Altered Road)

Category C (Altered Road)

* Crown owned

PPFs removed

Road surface

SMA

— Chipse

- Proposed highway

Comments

Imagery (C) Nearmap 2022 Building outlines Copyright LINZ

Scale 1:5000

Project

Ōtaki to North of Levin

Client

Stantec (for Waka Kotahi)

Title

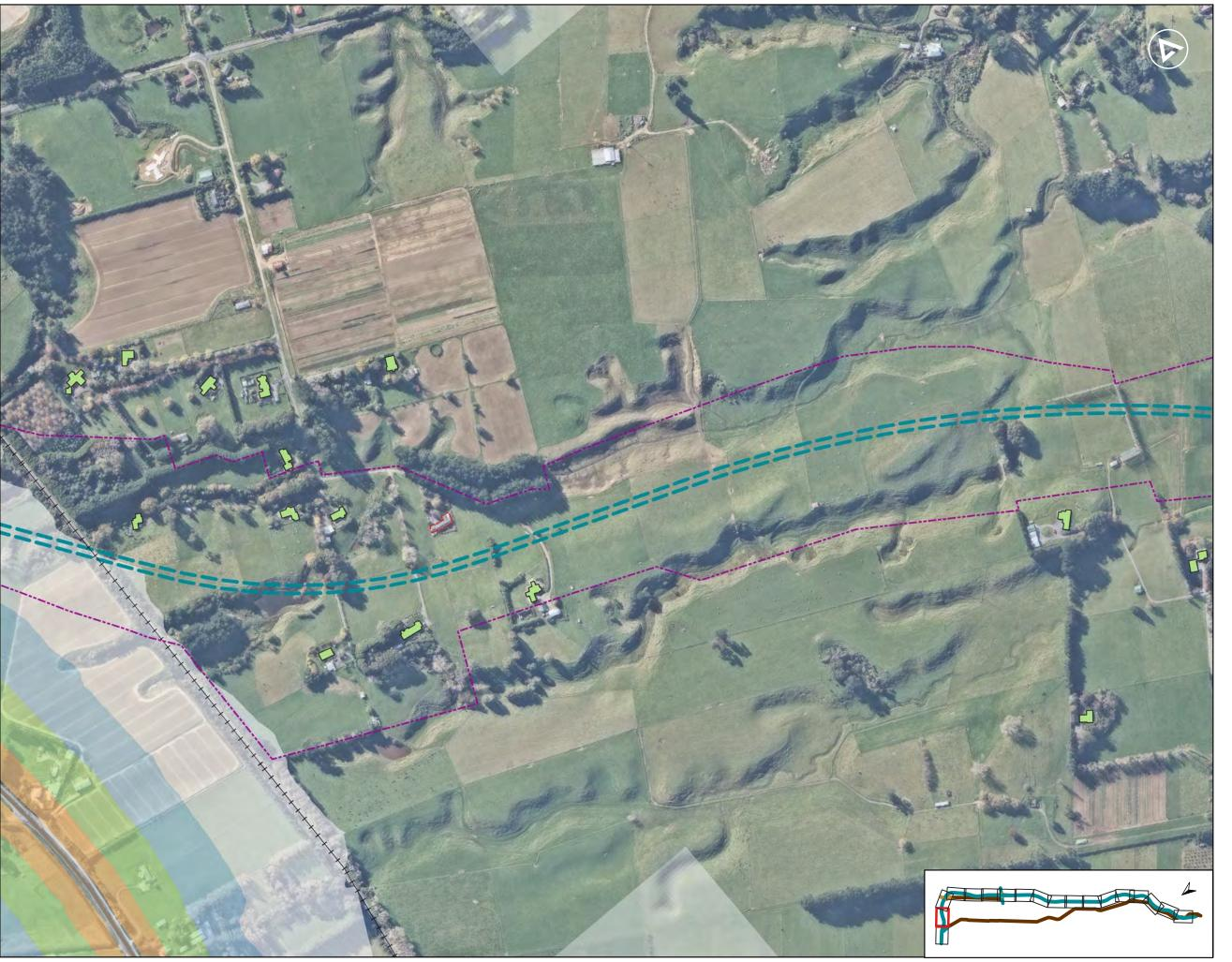
Predicted sound levels (2039) Without Project Figure NV101

Drawn

MS

Date





Proposed Designation

Noise contours

50-55 dB

55-60 dB

33-00

60-65 dB

65-70 dB

PPF

Category A (New Road)

Category B (New Road)

Category A (Altered Road)

Category B (Altered Road)

Category B (Altered Roa

Category C (Altered Road)

* Crown owned

PPFs removed

Road surface

SMA

— Chipse

- Proposed highway

Comments

Imagery (C) Nearmap 2022 Building outlines Copyright LINZ

Scale 1:5000

Project

Ōtaki to North of Levin

Client

Stantec (for Waka Kotahi)

Title

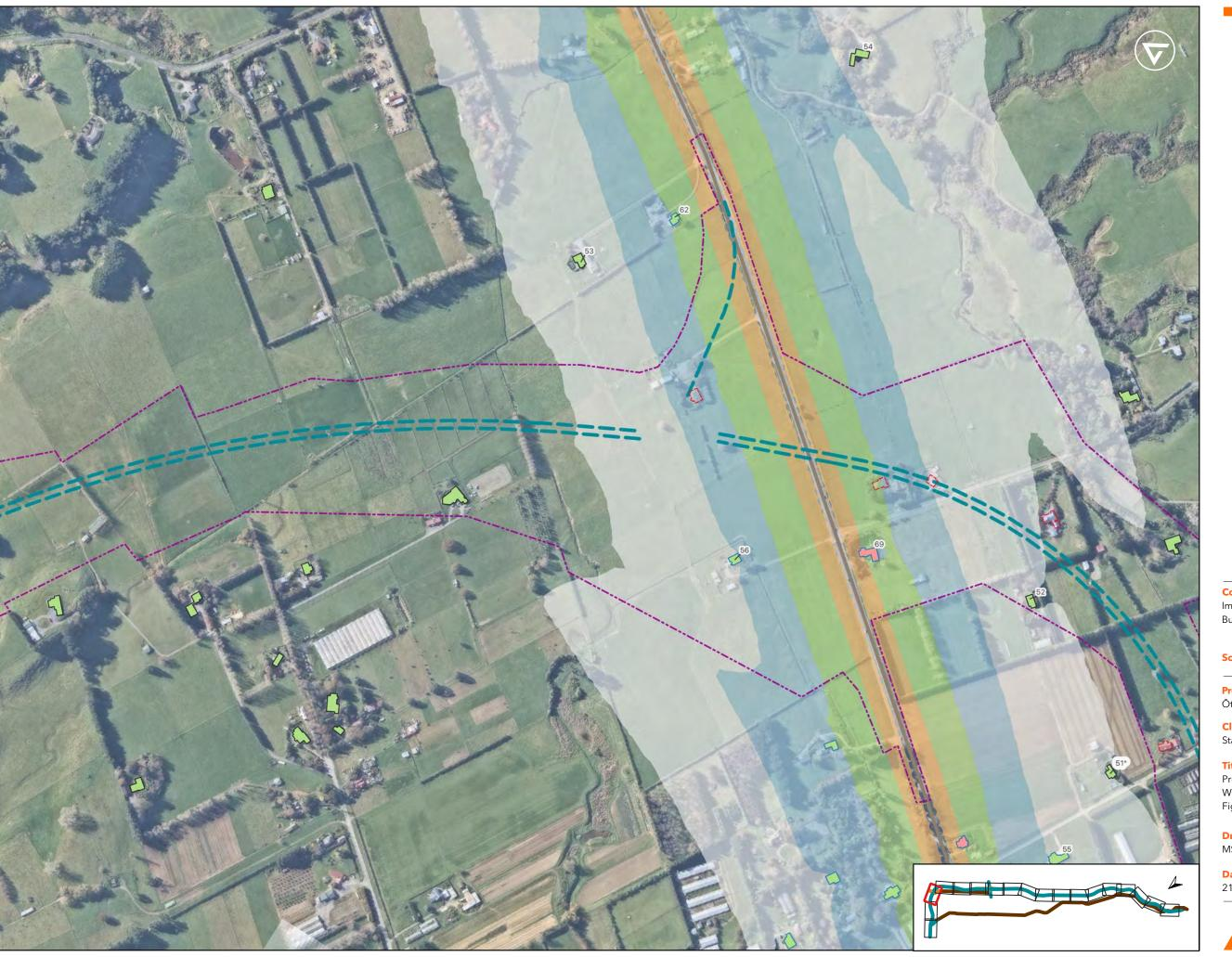
Predicted sound levels (2039) Without Project Figure NV102

Drawn

MS

Date





Proposed Designation

Noise contours

50-55 dB

55-60 dB

60-65 dB

65-70 dB

Category A (New Road)

Category B (New Road) Category A (Altered Road)

Category B (Altered Road)

Category C (Altered Road)

* Crown owned

PPFs removed

Road surface

Proposed highway

Comments

Imagery (C) Nearmap 2022 Building outlines Copyright LINZ

Scale 1:5000

Project

Ōtaki to North of Levin

Client

Stantec (for Waka Kotahi)

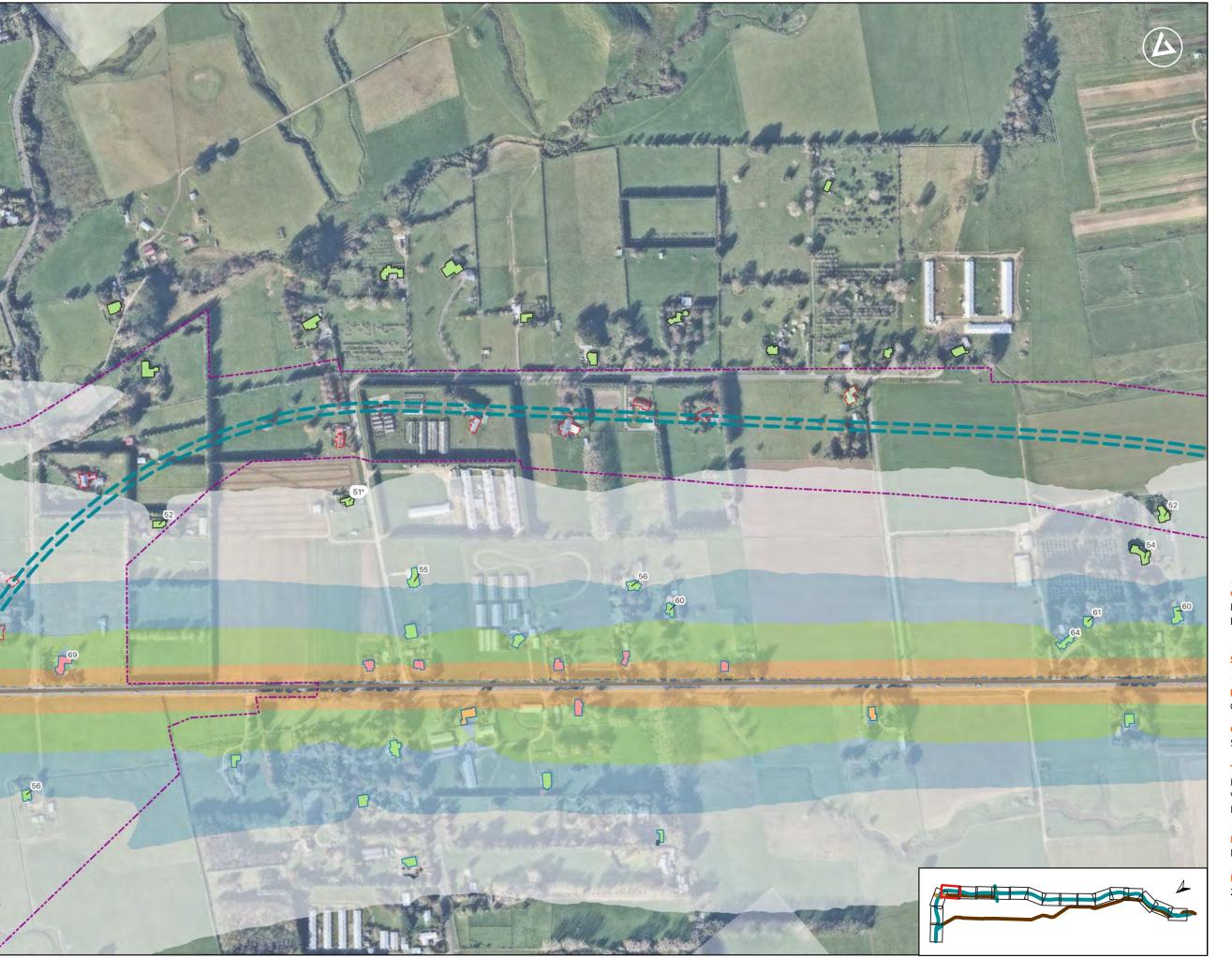
Predicted sound levels (2039) Without Project Figure NV103

Drawn

MS

Date





Proposed Designation

Noise contours

50-55 dB

55-60 dB

60-65 dB

65-70 dB

Category A (New Road)

Category B (New Road)

Category A (Altered Road)

Category B (Altered Road)

Category C (Altered Road)

* Crown owned

PPFs removed

Road surface

Proposed highway

Comments

Imagery (C) Nearmap 2022 Building outlines Copyright LINZ

Scale 1:5000

Project

Ōtaki to North of Levin

Client

Stantec (for Waka Kotahi)

Title

Predicted sound levels (2039) Without Project Figure NV104

Drawn

MS

Date





Proposed Designation

Noise contours

50-55 dB

55-60 dB

60-65 dB

65-70 dB

PPFs

Category A (New Road)

Category B (New Road)

Category A (Altered Road)

Category B (Altered Road)

Category C (Altered Road)

Category C (Altered Road)

* Crown owned

PPFs removed

Road surface

SMA

— Chipse

Proposed highway

Comments

Imagery (C) Nearmap 2022 Building outlines Copyright LINZ

Scale 1:5000

Project

Ōtaki to North of Levin

Client

Stantec (for Waka Kotahi)

Title

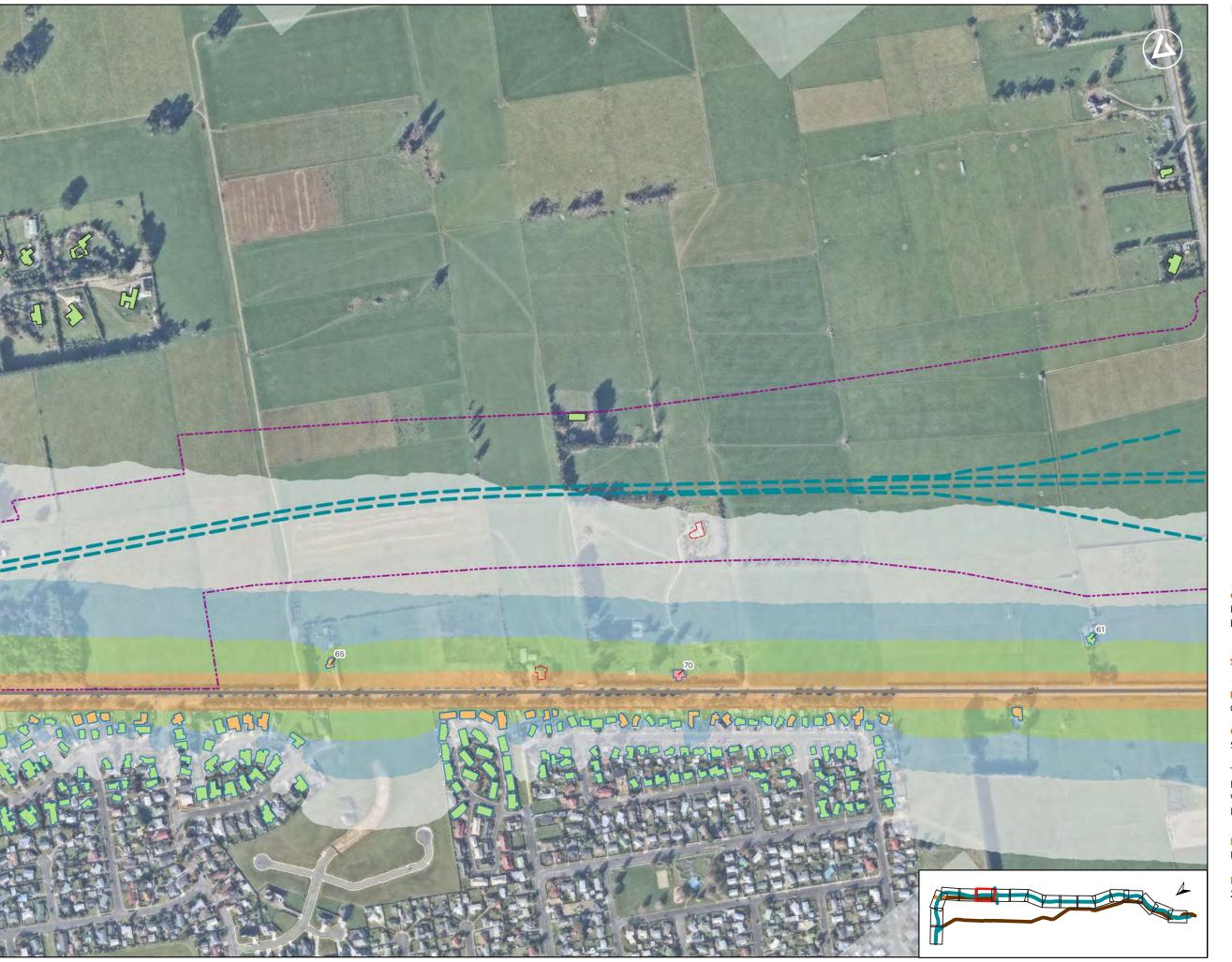
Predicted sound levels (2039) Without Project Figure NV105

Drawn

MS

Date





Proposed Designation

Noise contours

50-55 dB

55-60 dB

60-65 dB

65-70 dB

PPF

Category A (New Road)

Category B (New Road)

Category A (Altered Road)

Category B (Altered Road)

Category C (Altered Road)

* Crown owned

PPFs removed

Road surface

- SMA

— Chipse

- Proposed highway

Comments

Imagery (C) Nearmap 2022 Building outlines Copyright LINZ

Scale 1:5000

Project

Ōtaki to North of Levin

Client

Stantec (for Waka Kotahi)

Title

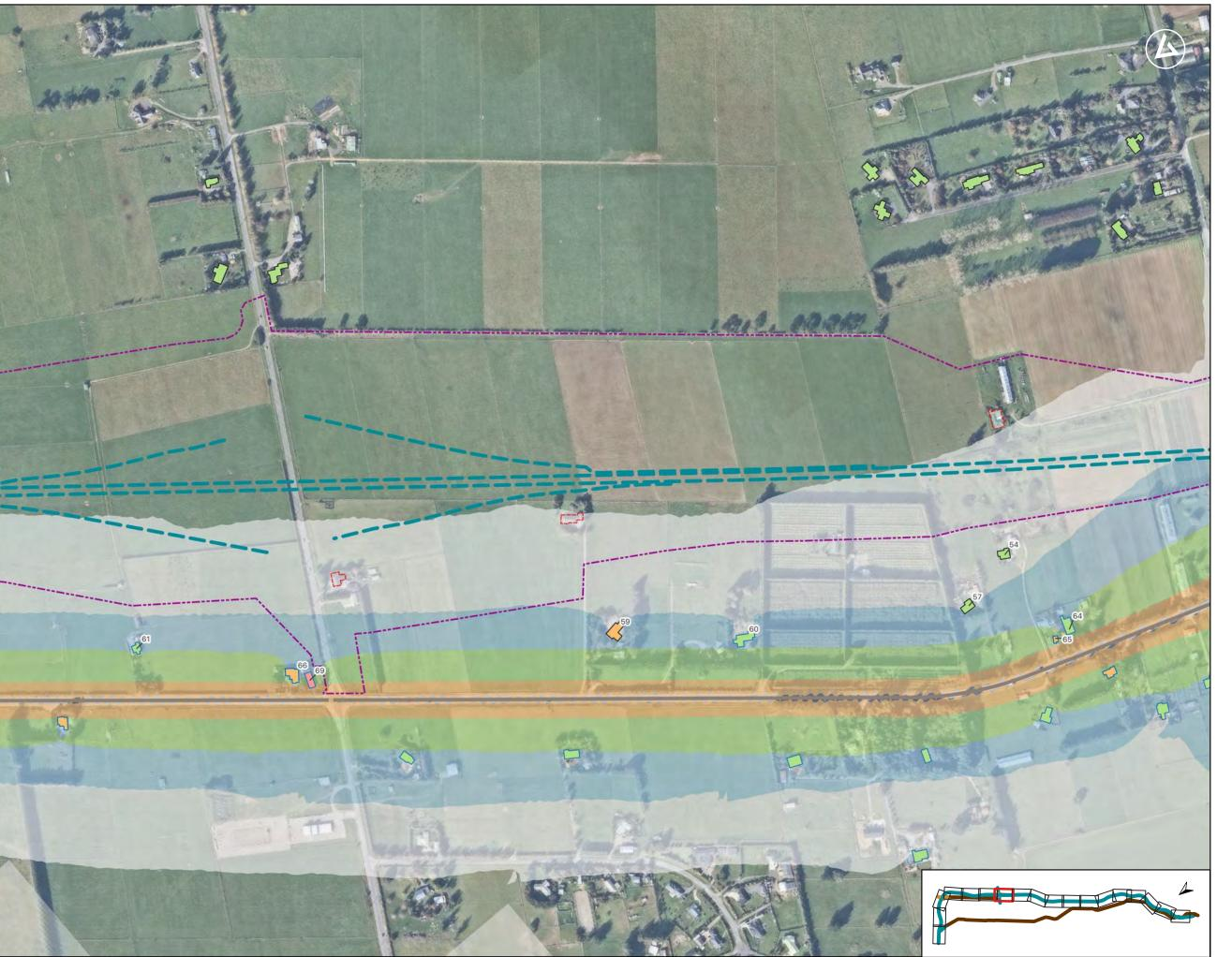
Predicted sound levels (2039) Without Project Figure NV106

Drawn

MS

Date





Proposed Designation

Noise contours

50-55 dB

55-60 dB

60-65 dB

65-70 dB

PPF

Category A (New Road)

Category B (New Road)

Category A (Altered Road)

Category A (Altered Roa

Category B (Altered Road)

Category C (Altered Road)

* Crown owned

PPFs removed

Road surface

- SMA

— Chinse

- Proposed highway

Comments

Imagery (C) Nearmap 2022 Building outlines Copyright LINZ

Scale 1:5000

Project

Ōtaki to North of Levin

Client

Stantec (for Waka Kotahi)

Title

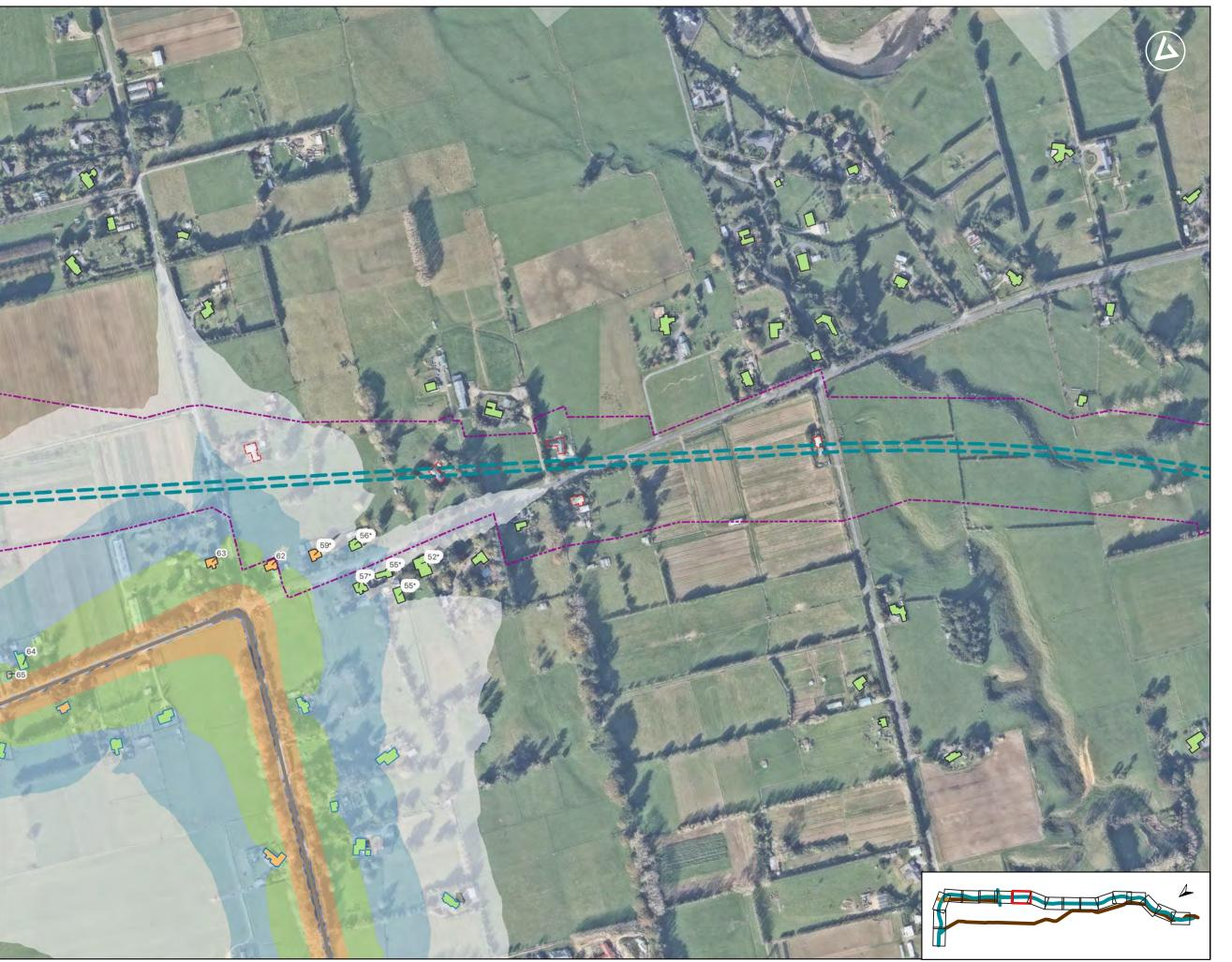
Predicted sound levels (2039) Without Project Figure NV107

Drawn

MS

Date





Proposed Designation

Noise contours

50-55 dB

55-60 dB

60-65 dB

65-70 dB

PPF

Category A (New Road)

Category B (New Road)

Category A (Altered Road)

Category B (Altered Road)

Category B (Altered Roa

Category C (Altered Road)

* Crown owned

PPFs removed

Road surface

SMA

— Chipse

- Proposed highway

Comments

Imagery (C) Nearmap 2022 Building outlines Copyright LINZ

Scale 1:5000

Project

Ōtaki to North of Levin

Client

Stantec (for Waka Kotahi)

Title

Predicted sound levels (2039) Without Project Figure NV108

Drawn

MS

Date





Proposed Designation

Noise contours

50-55 dB

55-60 dB

60-65 dB

65-70 dB

PPFs

Category A (New Road)

Category B (New Road)

Category A (Altered Road)

Category B (Altered Road)

Category C (Altered Road)

* Crown owned

PPFs removed

Road surface

SMA

— Chips

- Proposed highway

Comments

Imagery (C) Nearmap 2022 Building outlines Copyright LINZ

Scale 1:5000

Project

Ōtaki to North of Levin

Client

Stantec (for Waka Kotahi)

Title

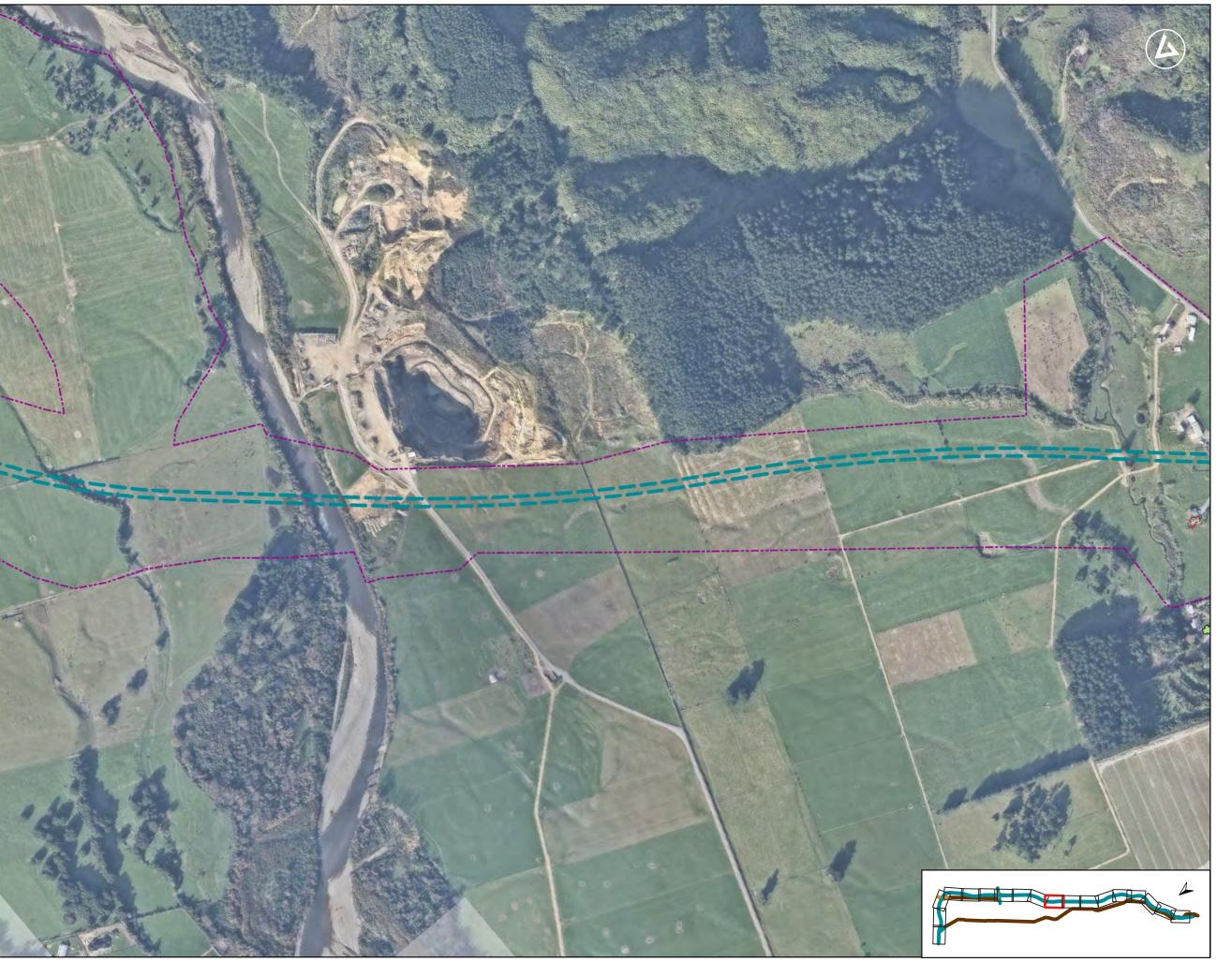
Predicted sound levels (2039) Without Project Figure NV109

Drawn

MS

Date





Proposed Designation

Noise contours

50-55 dB

55-60 dB

60-65 dB

65-70 dB

PPF

Category A (New Road)

Category B (New Road)

Category A (Altered Road)

Category B (Altered Road)

Category C (Altered Road)

* Crown owned

PPFs removed

Road surface

SMA

— Chipse

- Proposed highway

Comments

Imagery (C) Nearmap 2022 Building outlines Copyright LINZ

Scale 1:5000

Project

Ōtaki to North of Levin

Client

Stantec (for Waka Kotahi)

Title

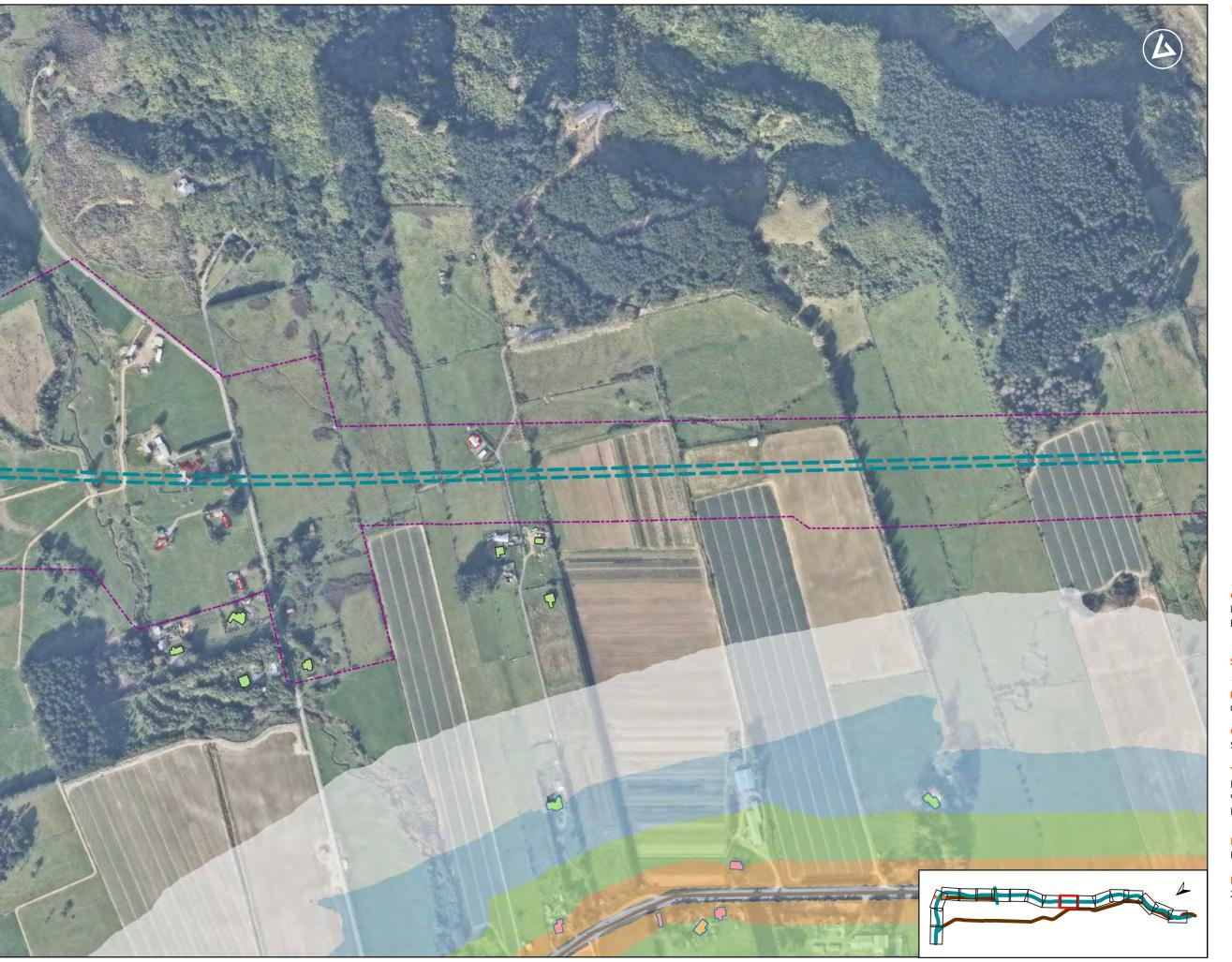
Predicted sound levels (2039) Without Project Figure NV110

Drawn

MS

Date





Proposed Designation

Noise contours

50-55 dB

55-60 dB

60-65 dB

65-70 dB

PPF

Category A (New Road)

Category B (New Road)

Category A (Altered Road)

Category B (Altered Road)

Category C (Altered Road)

* Crown owned

PPFs removed

Road surface

SMA

— Chipse

- Proposed highway

Comments

Imagery (C) Nearmap 2022 Building outlines Copyright LINZ

Scale 1:5000

Project

Ōtaki to North of Levin

Client

Stantec (for Waka Kotahi)

Title

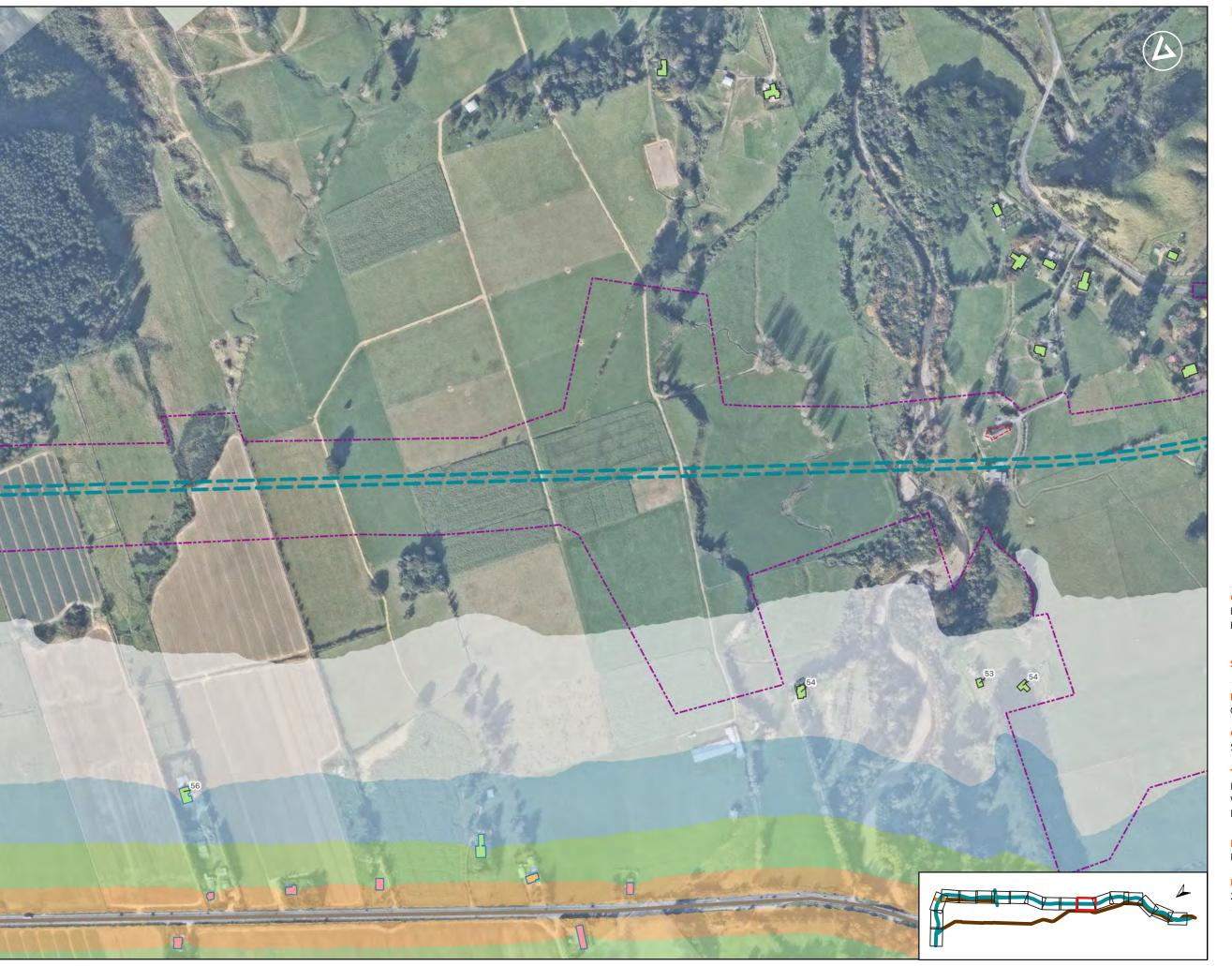
Predicted sound levels (2039) Without Project Figure NV111

Drawn

MS

Date





Proposed Designation

Noise contours

50-55 dB

55-60 dB

60-65 dB

65-70 dB

PPF

Category A (New Road)

Category B (New Road)

Category A (Altered Road)

Category B (Altered Road)

Category C (Altered Road)

* Crown owned

PPFs removed

Road surface

---- SMA

— Chipse

- Proposed highway

Comments

Imagery (C) Nearmap 2022 Building outlines Copyright LINZ

Scale 1:5000

Project

Ōtaki to North of Levin

Client

Stantec (for Waka Kotahi)

Title

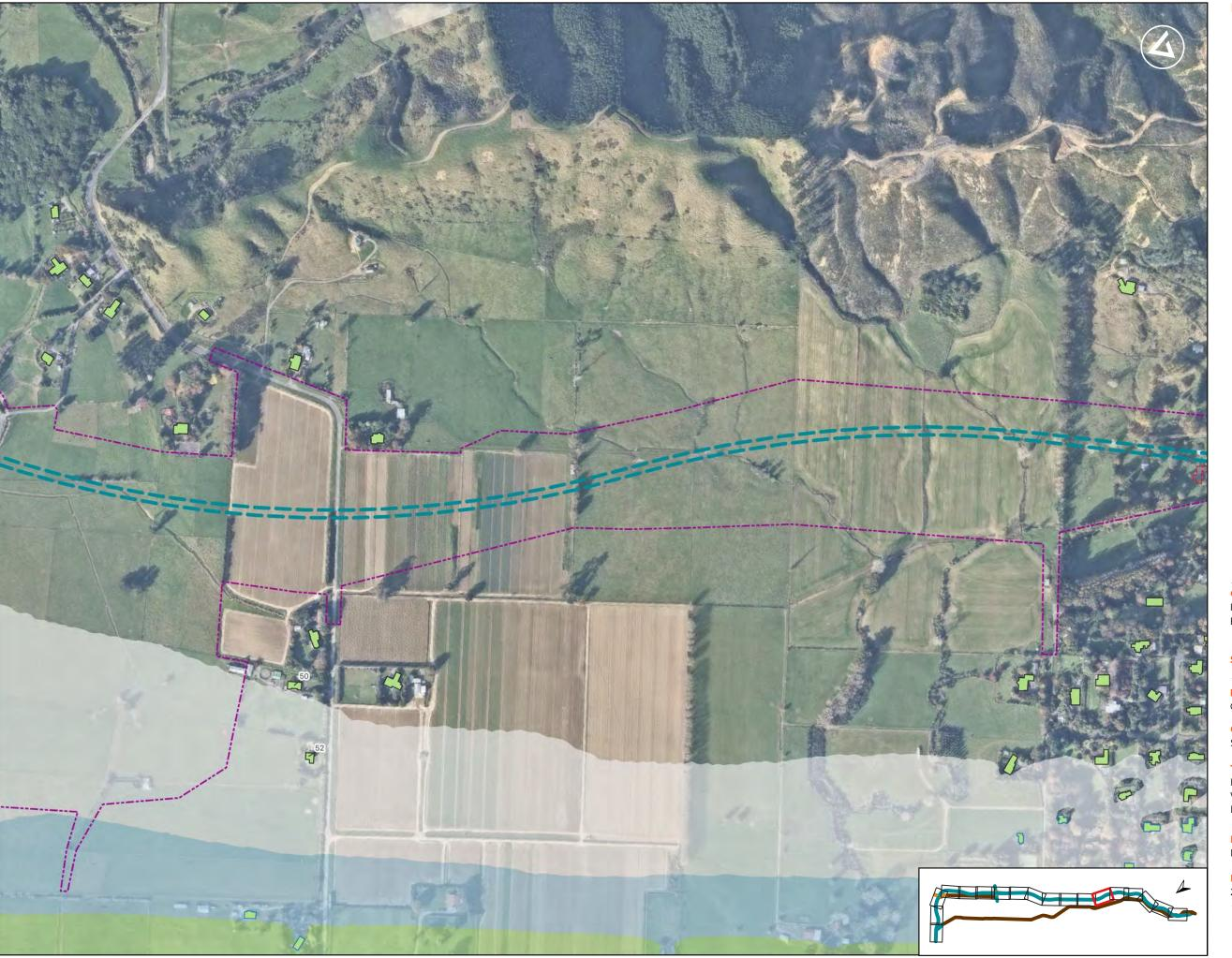
Predicted sound levels (2039) Without Project Figure NV112

Drawn

MS

Date





Proposed Designation

Noise contours

50-55 dB

55-60 dB

60-65 dB

65-70 dB

PPF

Category A (New Road)

Category B (New Road)

Category A (Altered Road)

Category B (Altered Road)

Category C (Altered Road)

* Crown owned

PPFs removed

Road surface

- SMA

— Chipse

- Proposed highway

Comments

Imagery (C) Nearmap 2022 Building outlines Copyright LINZ

Scale 1:5000

Project

Ōtaki to North of Levin

Client

Stantec (for Waka Kotahi)

Title

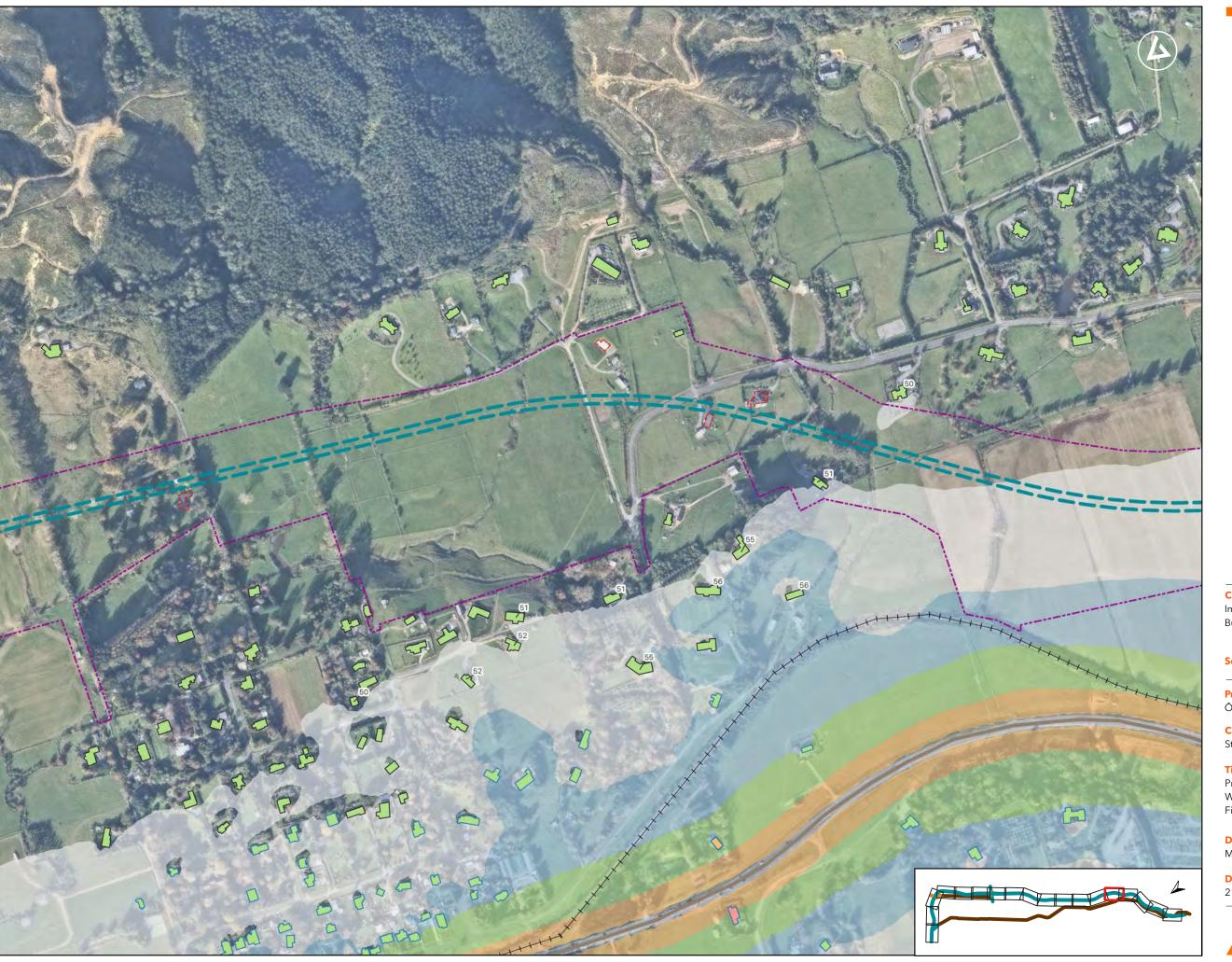
Predicted sound levels (2039) Without Project Figure NV113

Drawn

MS

Date





Proposed Designation

Noise contours

50-55 dB

55-60 dB

60-65 dB

65-70 dB

Category A (New Road)

Category B (New Road)

Category A (Altered Road)

Category B (Altered Road)

Category C (Altered Road)

* Crown owned

PPFs removed

Road surface

Proposed highway

Comments

Imagery (C) Nearmap 2022 Building outlines Copyright LINZ

Scale 1:5000

Project

Ōtaki to North of Levin

Stantec (for Waka Kotahi)

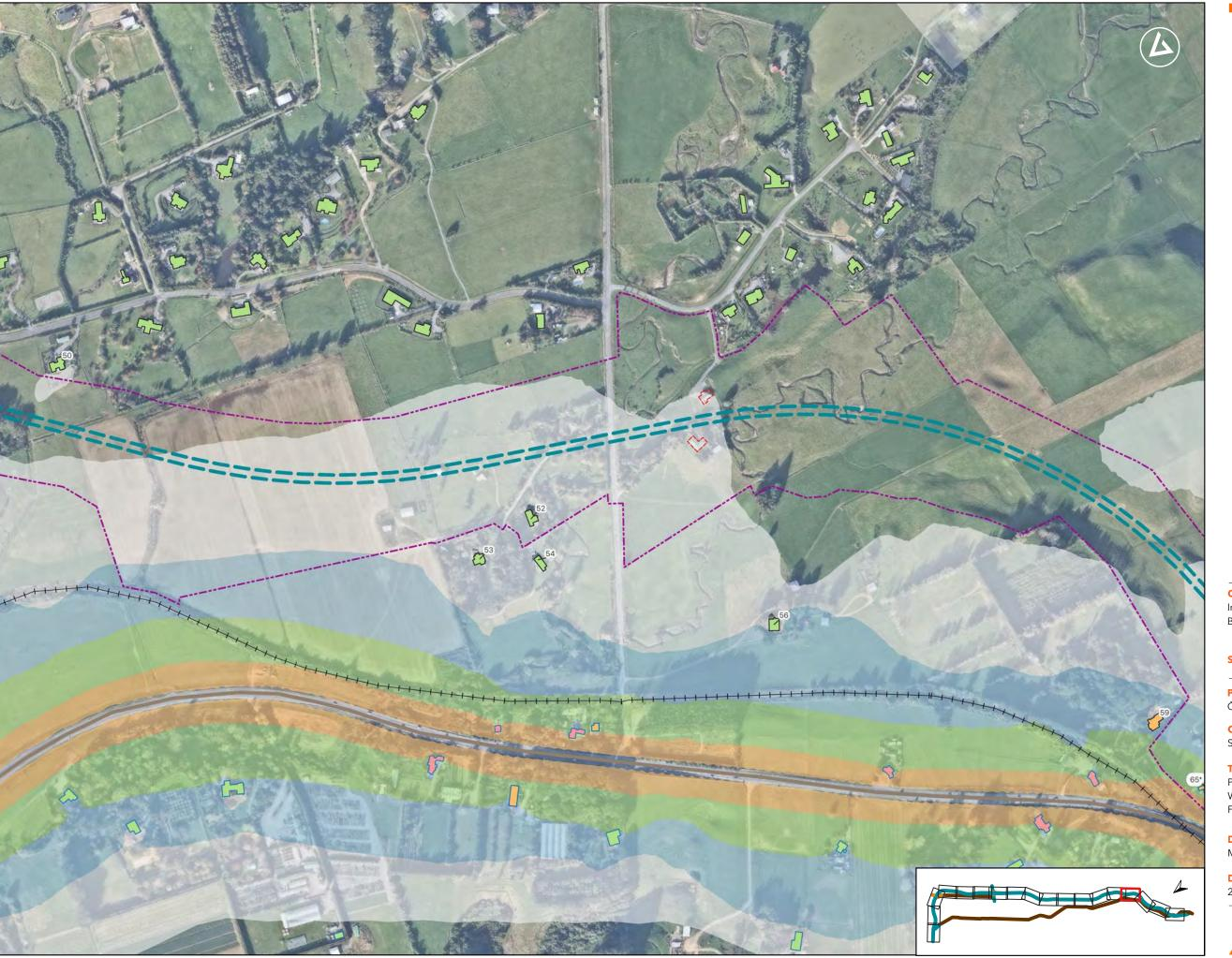
Predicted sound levels (2039) Without Project Figure NV114

Drawn

MS

Date





Proposed Designation

Noise contours

50-55 dB

55-60 dB

60-65 dB

65-70 dB

PPF

Category A (New Road)

Category B (New Road)

Category A (Altered Road)

Category B (Altered Road)

Category C (Altered Road)

* Crown owned

PPFs removed

Road surface

SMA

—— Chips

- Proposed highway

Comments

Imagery (C) Nearmap 2022 Building outlines Copyright LINZ

Scale 1:5000

Project

Ōtaki to North of Levin

Client

Stantec (for Waka Kotahi)

Title

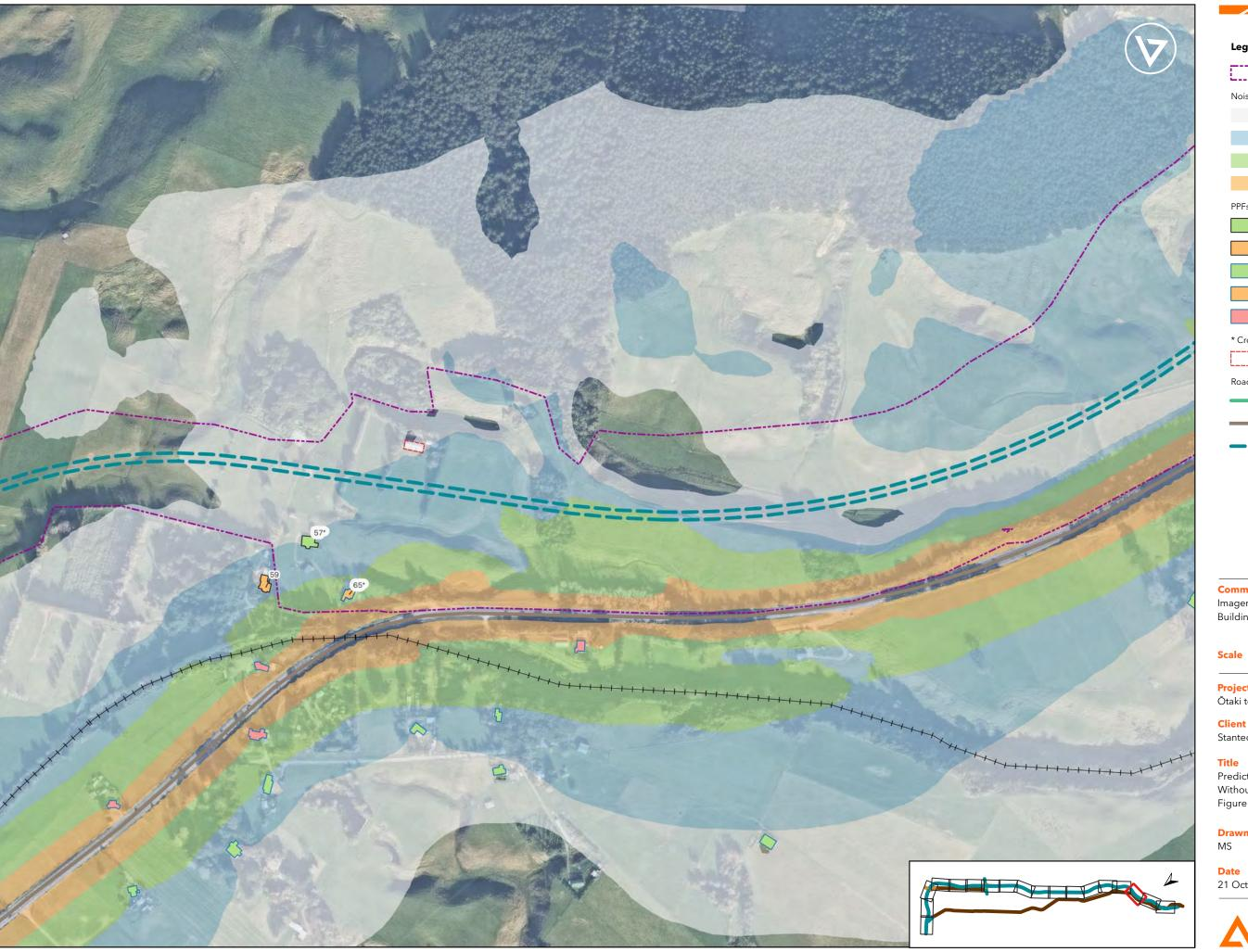
Predicted sound levels (2039) Without Project Figure NV115

Drawn

MS

Date





Proposed Designation

Noise contours

50-55 dB

55-60 dB

60-65 dB

65-70 dB

Category A (New Road)

Category B (New Road)

Category A (Altered Road)

Category B (Altered Road)

Category C (Altered Road)

* Crown owned

PPFs removed

Road surface

— Chipseal

- Proposed highway

Comments

Imagery (C) Nearmap 2022 Building outlines Copyright LINZ

1:5000

Project

Ōtaki to North of Levin

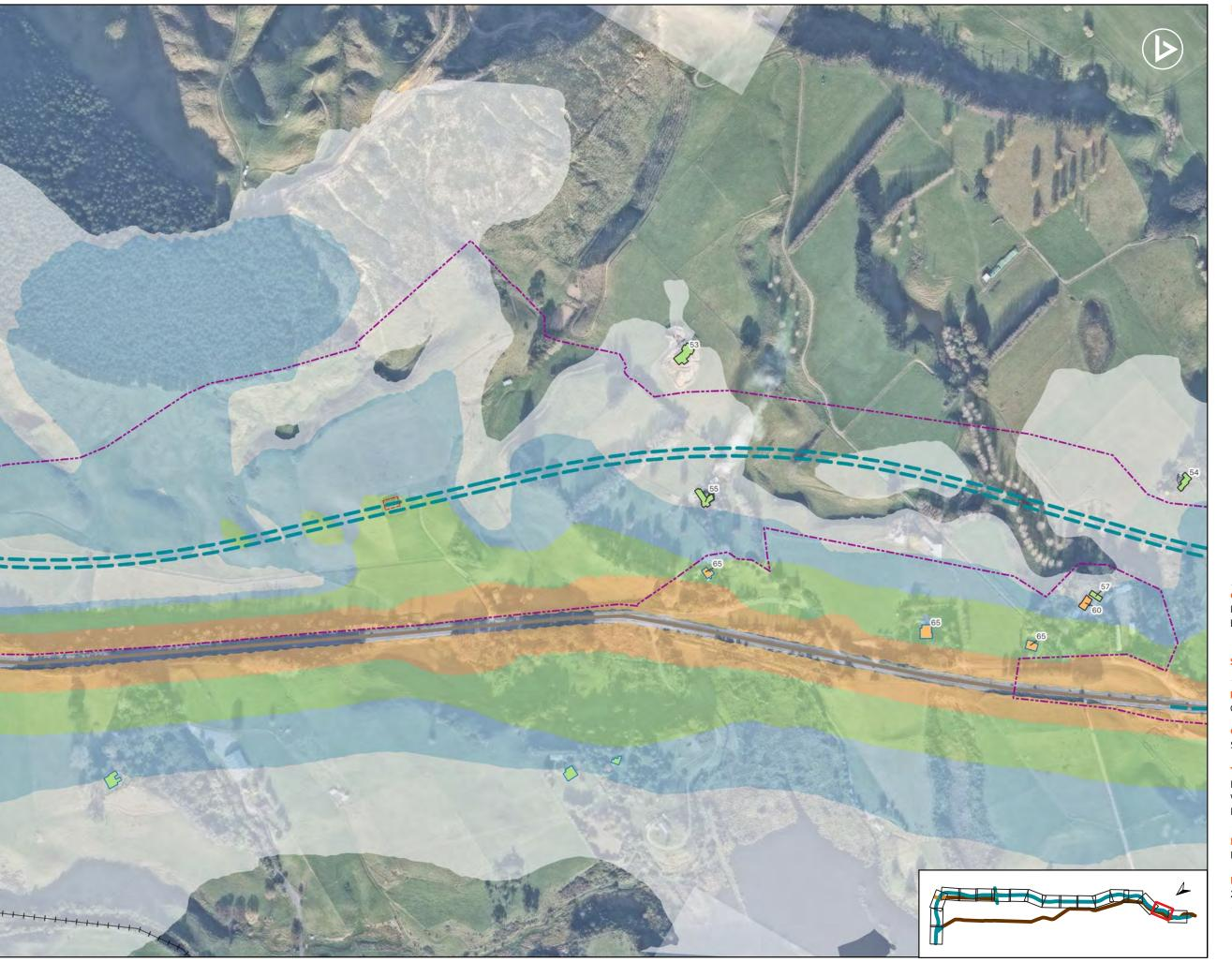
Stantec (for Waka Kotahi)

Predicted sound levels (2039) Without Project Figure NV116

Drawn

Date





Proposed Designation

Noise contours

50-55 dB

55-60 dB

60-65 dB

65-70 dB

PPF

Category A (New Road)

Category B (New Road)

Category A (Altered Road)

Category B (Altered Road)

Category C (Altered Road)

* Crown owned

PPFs removed

Road surface

SMA

— Chipse

- Proposed highway

Comments

Imagery (C) Nearmap 2022 Building outlines Copyright LINZ

Scale 1:5000

Project

Ōtaki to North of Levin

Client

Stantec (for Waka Kotahi)

Title

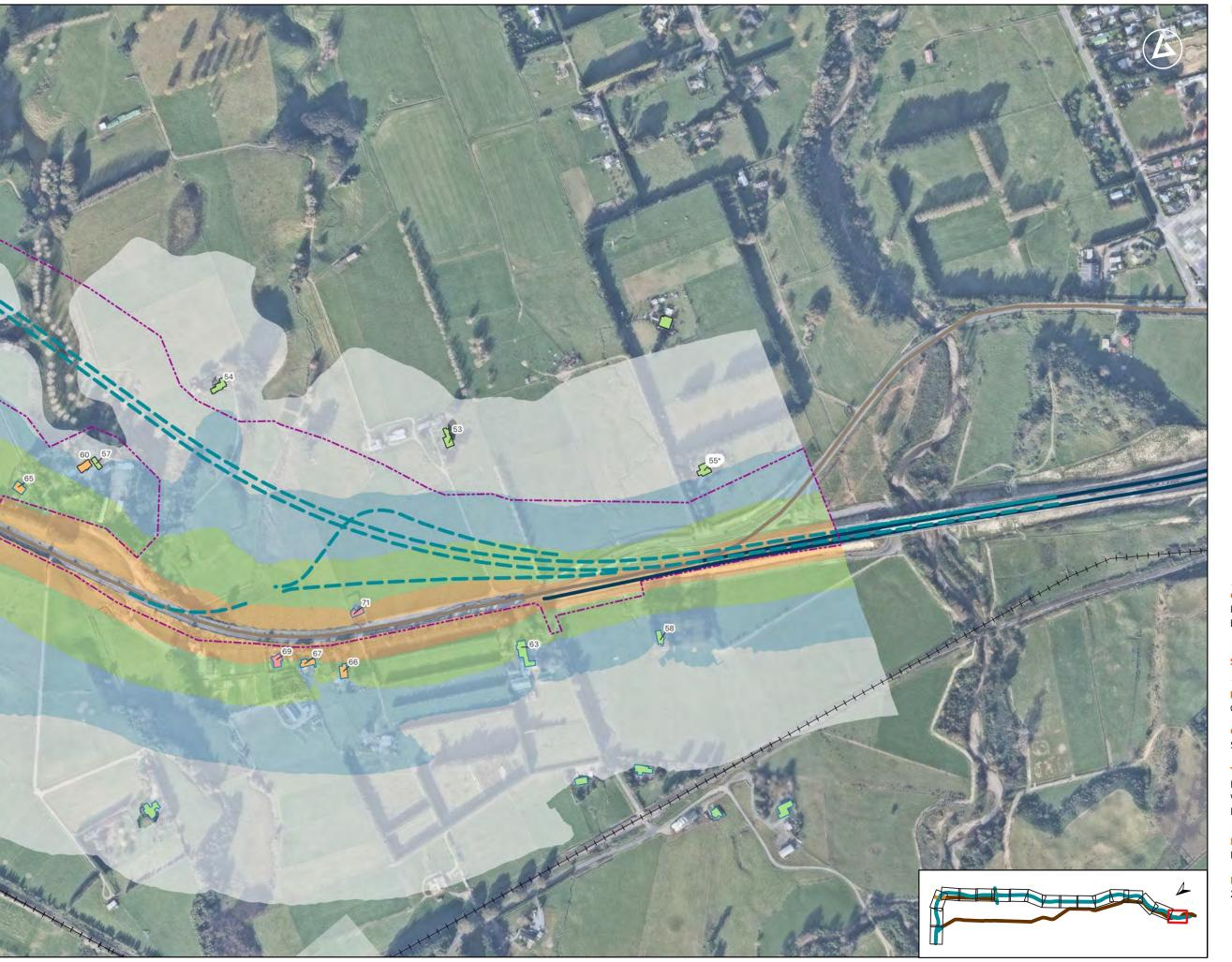
Predicted sound levels (2039) Without Project Figure NV117

Drawn

MS

Date





Proposed Designation

Noise contours

50-55 dB

55-60 dB

60-65 dB

65-70 dB

חחר

Category A (New Road)

Category B (New Road)

Category A (Altered Road)

Category B (Altered Road)

Category B (Altered Road)

Category C (Altered Road)

* Crown owned

PPFs removed

Road surface

SMA

— Chipse

- Proposed highway

Comments

Imagery (C) Nearmap 2022 Building outlines Copyright LINZ

Scale 1:5000

Project

Ōtaki to North of Levin

Client

Stantec (for Waka Kotahi)

Title

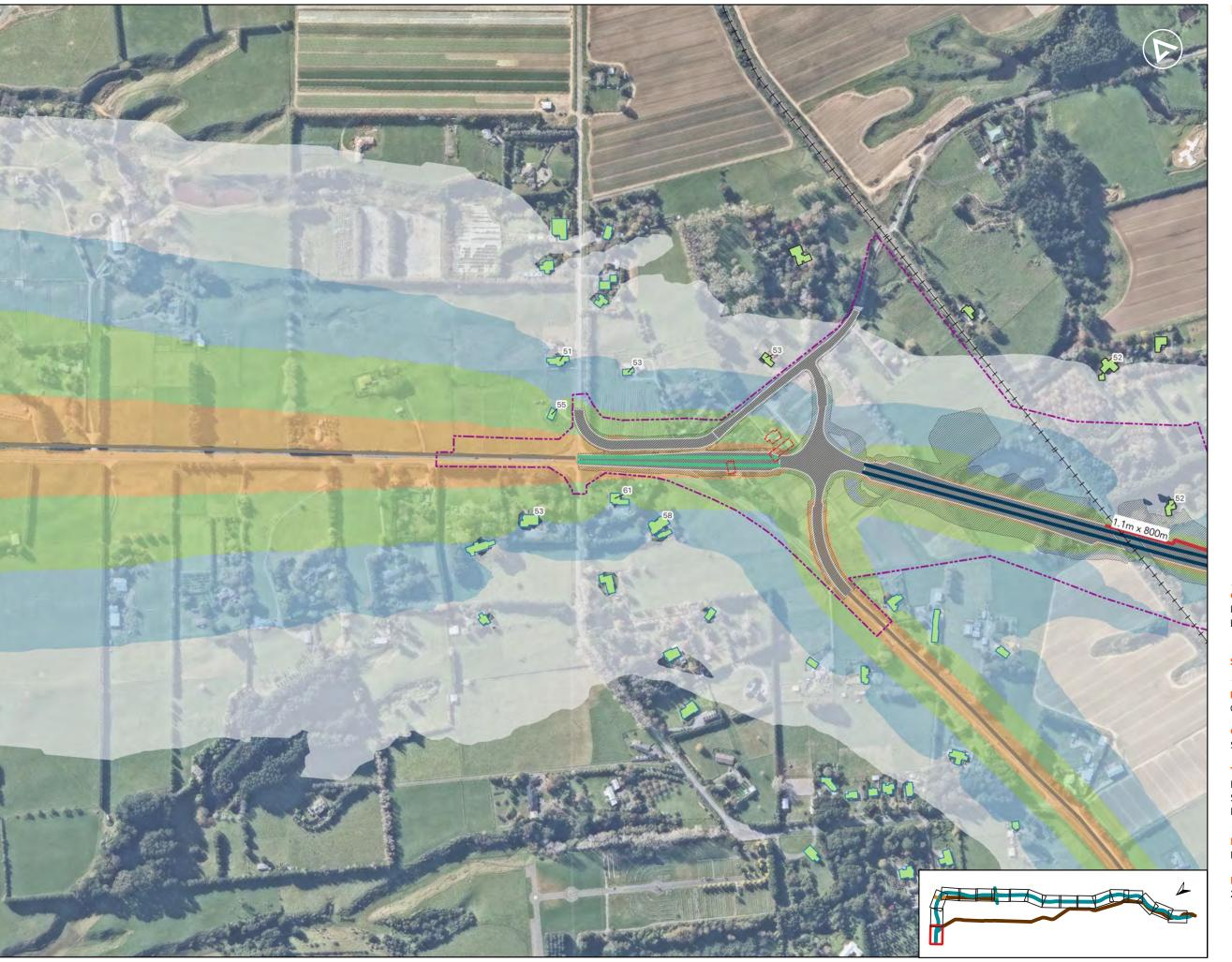
Predicted sound levels (2039) Without Project Figure NV118

Drawn

MS

Date





Proposed Designation

Earthworks

Noise contours

50-55 dB

55-60 dB

60-65 dB

60-65 di

65-70 dB

PPFs

Category A (New Road)

Category B (New Road)

Category A (Altered Road)

Category B (Altered Road)

Category C (Altered Road)

* Crown owned

PPFs removed

Noise wall

Road surface

EPA (30mm)

EPA (50mm)

—— Chipseal

---- SMA

Comments

Imagery (C) Nearmap 2022 Building Outlines (C) LINZ 2022

Scale 1:5000

Project

Ōtaki to North of Levin

Client

Stantec (for Waka Kotahi)

Title

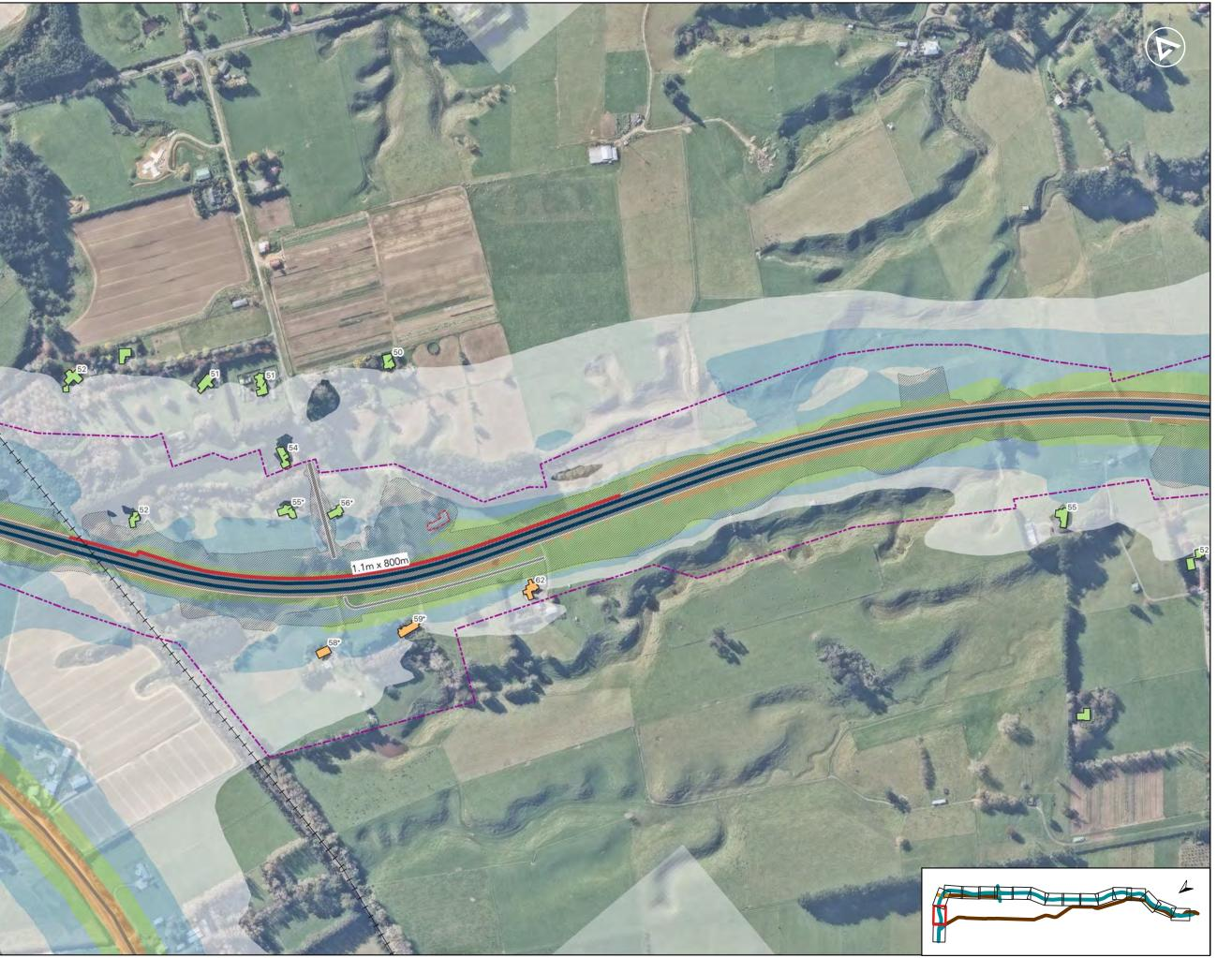
Predicted sound levels (2039) Selected Options (Mitigation) Figure NV201


Drawn

MS

Date







Imagery (C) Nearmap 2022 Building Outlines (C) LINZ 2022

Scale 1:5000

Project

Ōtaki to North of Levin

Client

Stantec (for Waka Kotahi)

Title

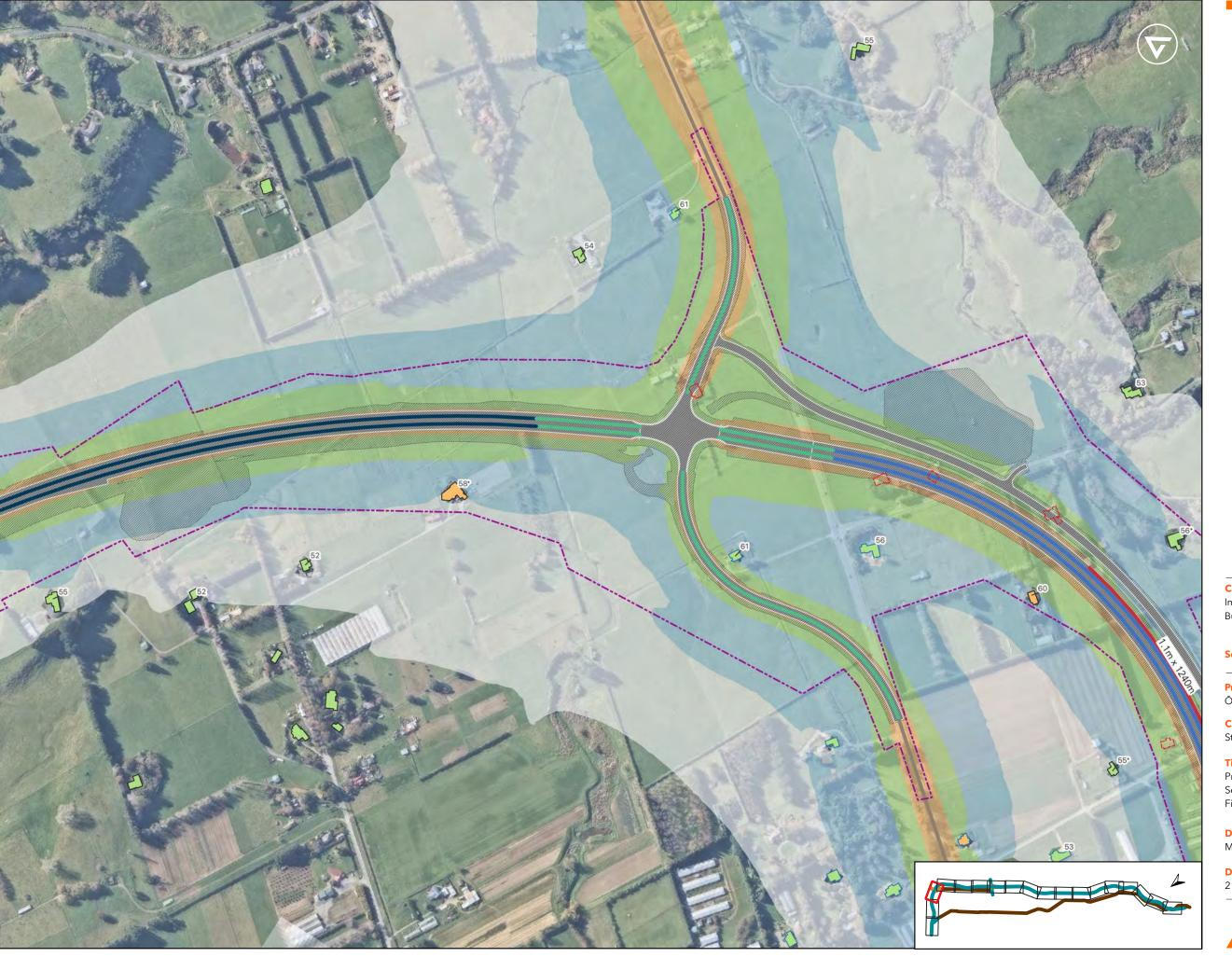
Predicted sound levels (2039) Selected Options (Mitigation) Figure NV202

Drawn

MS

Date







Earthworks

Noise contours

50-55 dB

55-60 dB

60-65 dB

65-70 dB

Category A (New Road)

Category B (New Road)

Category A (Altered Road)

Category B (Altered Road)

Category C (Altered Road)

* Crown owned

PPFs removed

Noise wall

Road surface EPA (30mm)

EPA (50mm) ——— Chipseal

- SMA

Comments

Imagery (C) Nearmap 2022 Building Outlines (C) LINZ 2022

Scale 1:5000

Project

Ōtaki to North of Levin

Stantec (for Waka Kotahi)

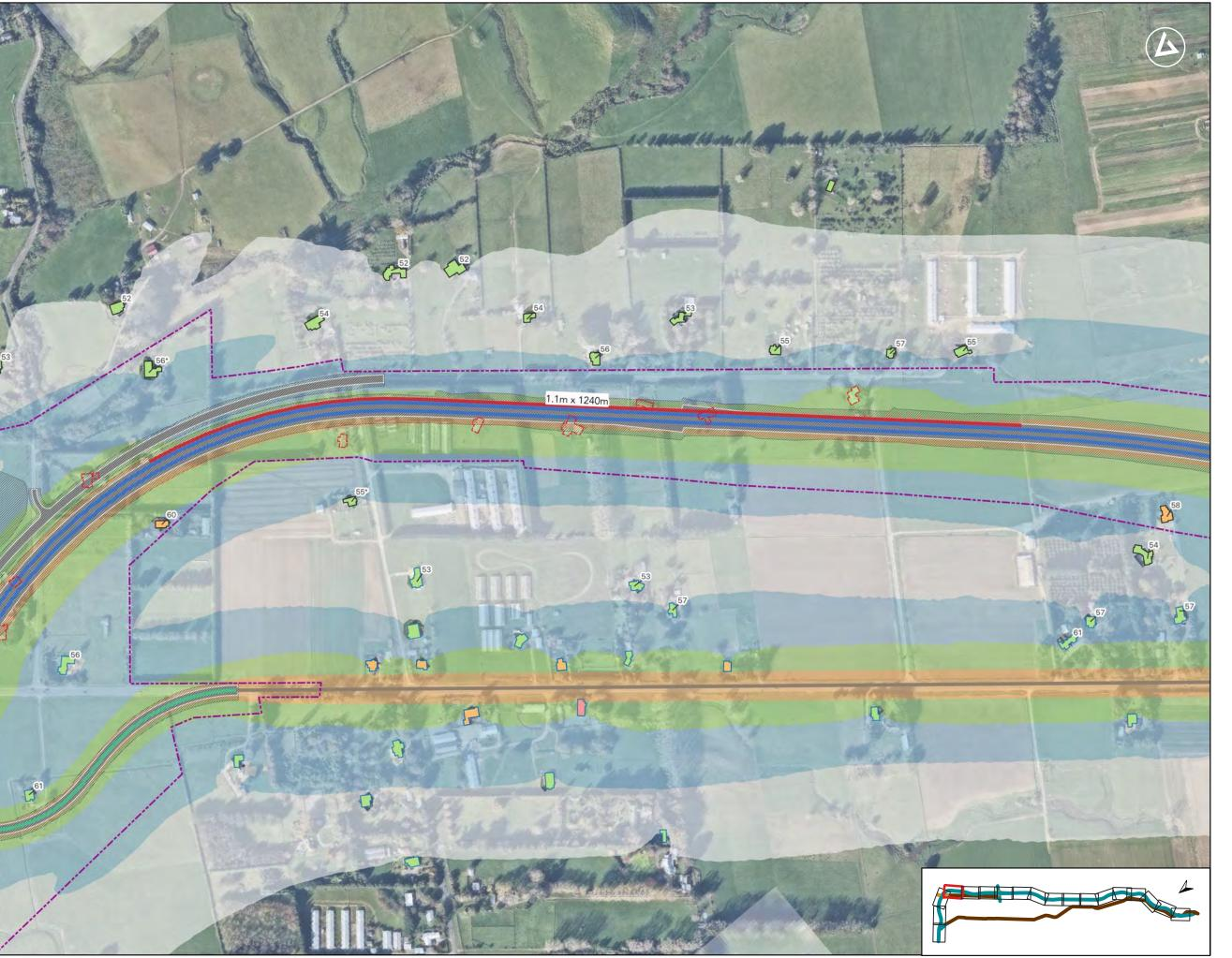
Predicted sound levels (2039) Selected Options (Mitigation) Figure NV203


Drawn

MS

Date







Imagery (C) Nearmap 2022 Building Outlines (C) LINZ 2022

EPA (50mm)

——— Chipseal

Scale 1:5000

Project

Ōtaki to North of Levin

Client

Stantec (for Waka Kotahi)

Title

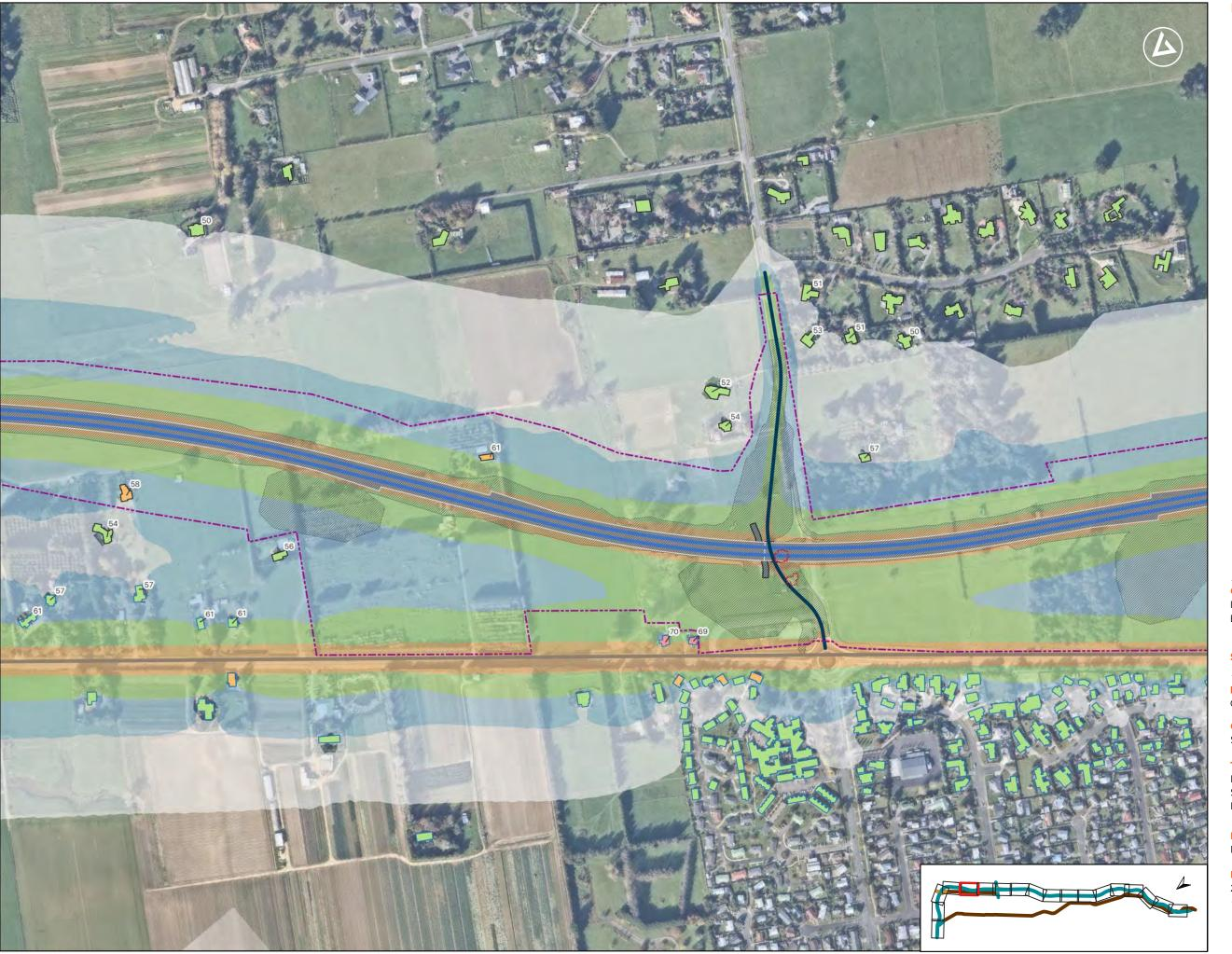
Predicted sound levels (2039) Selected Options (Mitigation) Figure NV204

Drawn

MS

Date





Proposed Designation

Earthworks

Noise contours

50-55 dB

55-60 dB

60-65 dB

00 00 0

65-70 dB

PPF

Category A (New Road)

Category B (New Road)

Category A (Altered Road)

Category B (Altered Road)

Category C (Altered Road)

* Crown owned

PPFs removed

Noise wall

EPA (30mm)

EPA (50mm)

—— Chipseal

- SMA

Comments

Imagery (C) Nearmap 2022 Building Outlines (C) LINZ 2022

Scale 1:5000

Project

Ōtaki to North of Levin

Client

Stantec (for Waka Kotahi)

Title

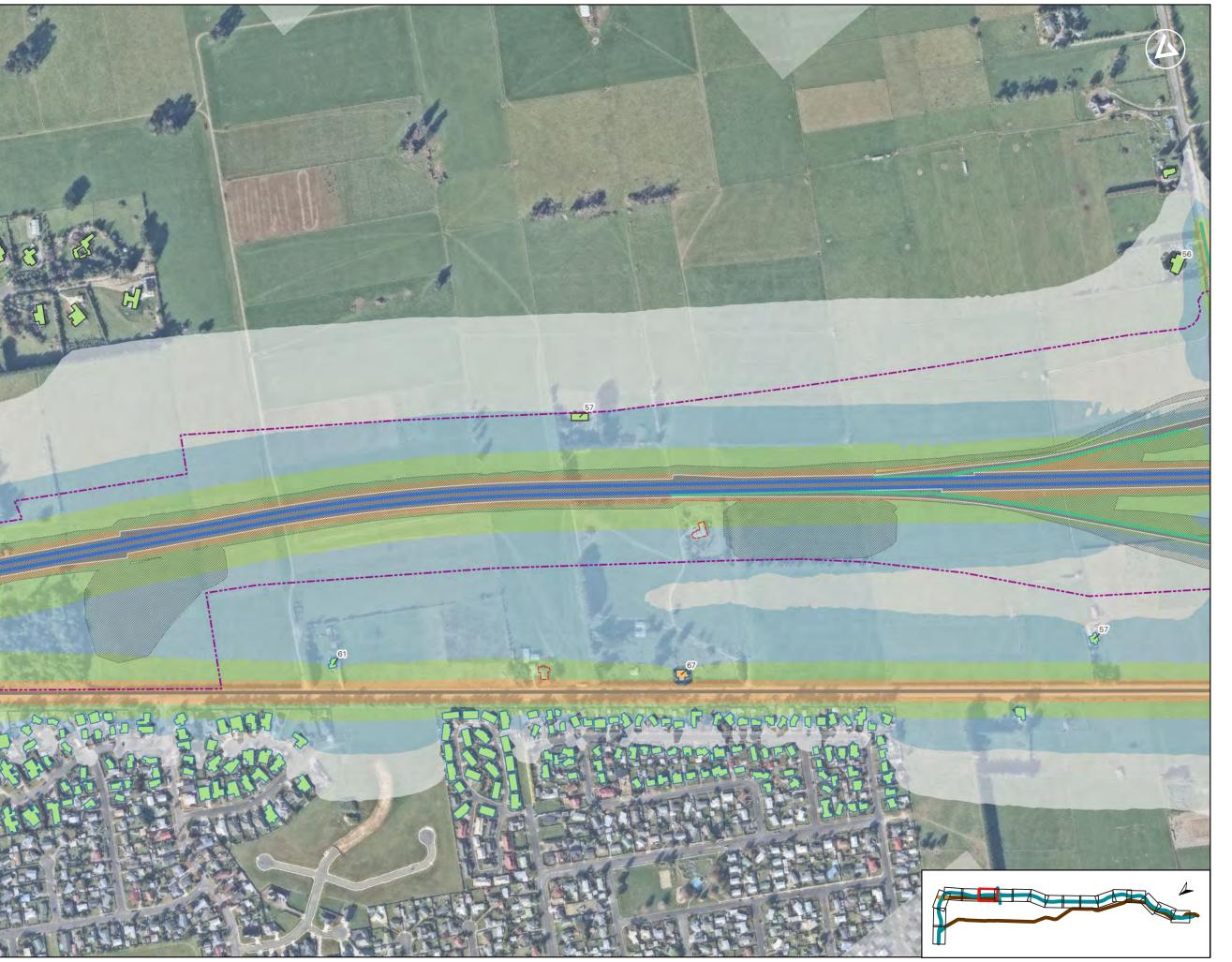
Predicted sound levels (2039) Selected Options (Mitigation) Figure NV205

Drawn

MS

Date







Imagery (C) Nearmap 2022 Building Outlines (C) LINZ 2022

Scale 1:5000

Project

Ōtaki to North of Levin

Client

Stantec (for Waka Kotahi)

Title

Predicted sound levels (2039) Selected Options (Mitigation) Figure NV206

Drawn

MS

Date





Proposed Designation

Earthworks Noise contours

50-55 dB

55-60 dB

60-65 dB

65-70 dB

Category A (New Road)

Category B (New Road)

Category A (Altered Road)

Category B (Altered Road)

Category C (Altered Road)

* Crown owned

PPFs removed

Noise wall Road surface

EPA (30mm)

EPA (50mm)

——— Chipseal

Comments

Imagery (C) Nearmap 2022 Building Outlines (C) LINZ 2022

Scale 1:5000

Project

Ōtaki to North of Levin

Stantec (for Waka Kotahi)

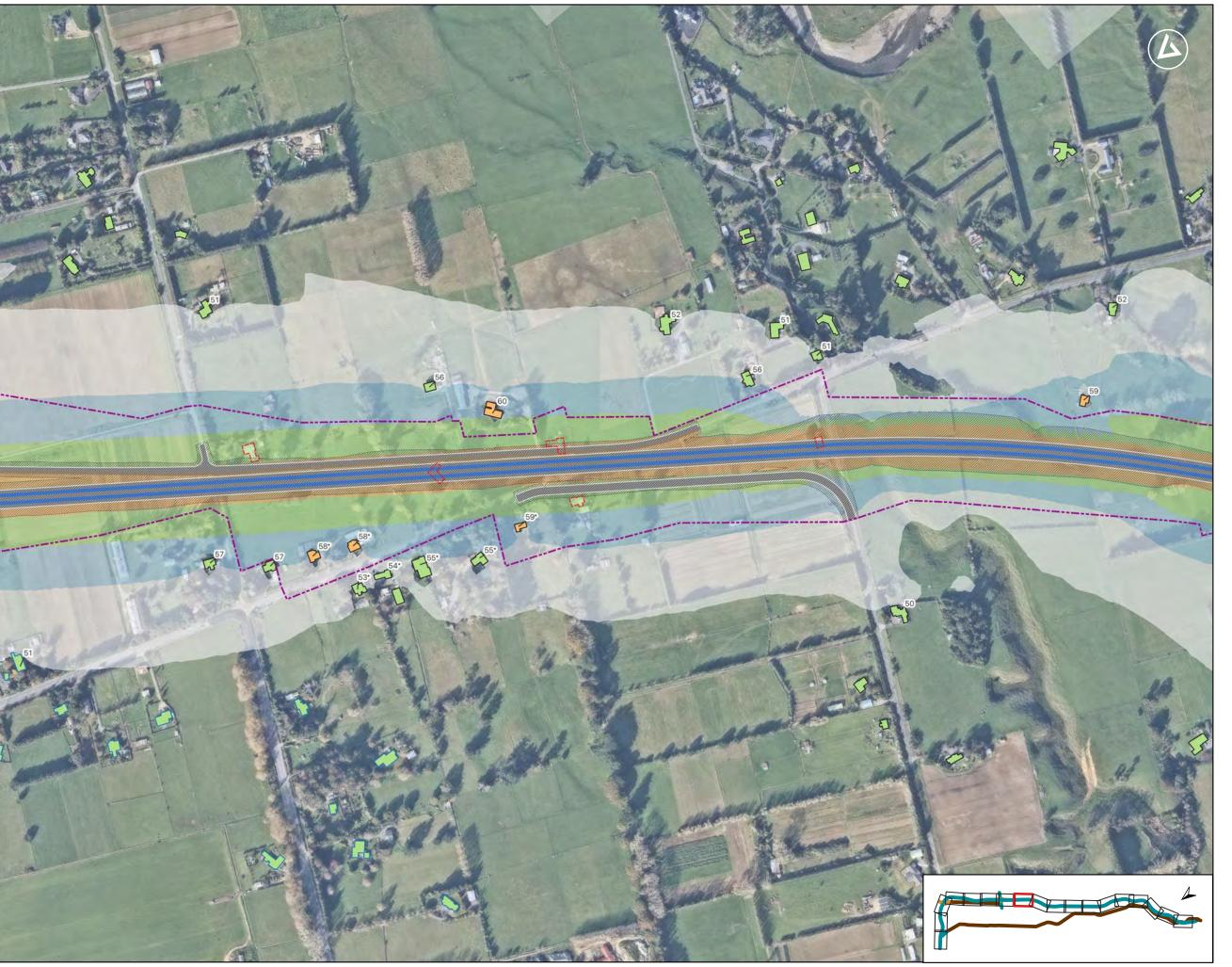
Predicted sound levels (2039) Selected Options (Mitigation) Figure NV207


Drawn

MS

Date







Imagery (C) Nearmap 2022 Building Outlines (C) LINZ 2022

Scale 1:5000

——— Chipseal

Project

Ōtaki to North of Levin

Client

Stantec (for Waka Kotahi)

Title

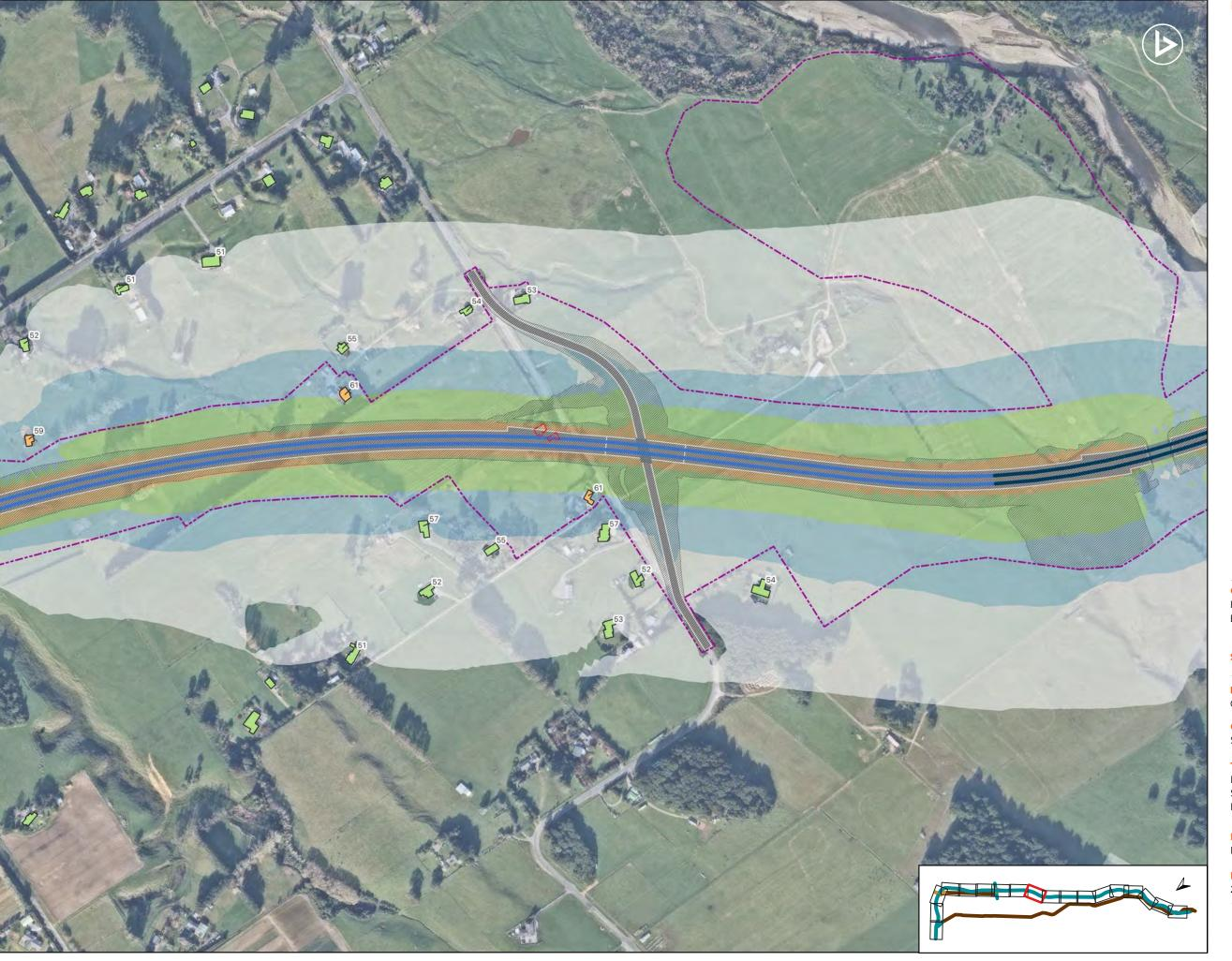
Predicted sound levels (2039) Selected Options (Mitigation) Figure NV208


Drawn

MS

Date







Imagery (C) Nearmap 2022 Building Outlines (C) LINZ 2022

EPA (30mm)

EPA (50mm)

——— Chipseal

Scale 1:5000

Project

Ōtaki to North of Levin

Client

Stantec (for Waka Kotahi)

Title

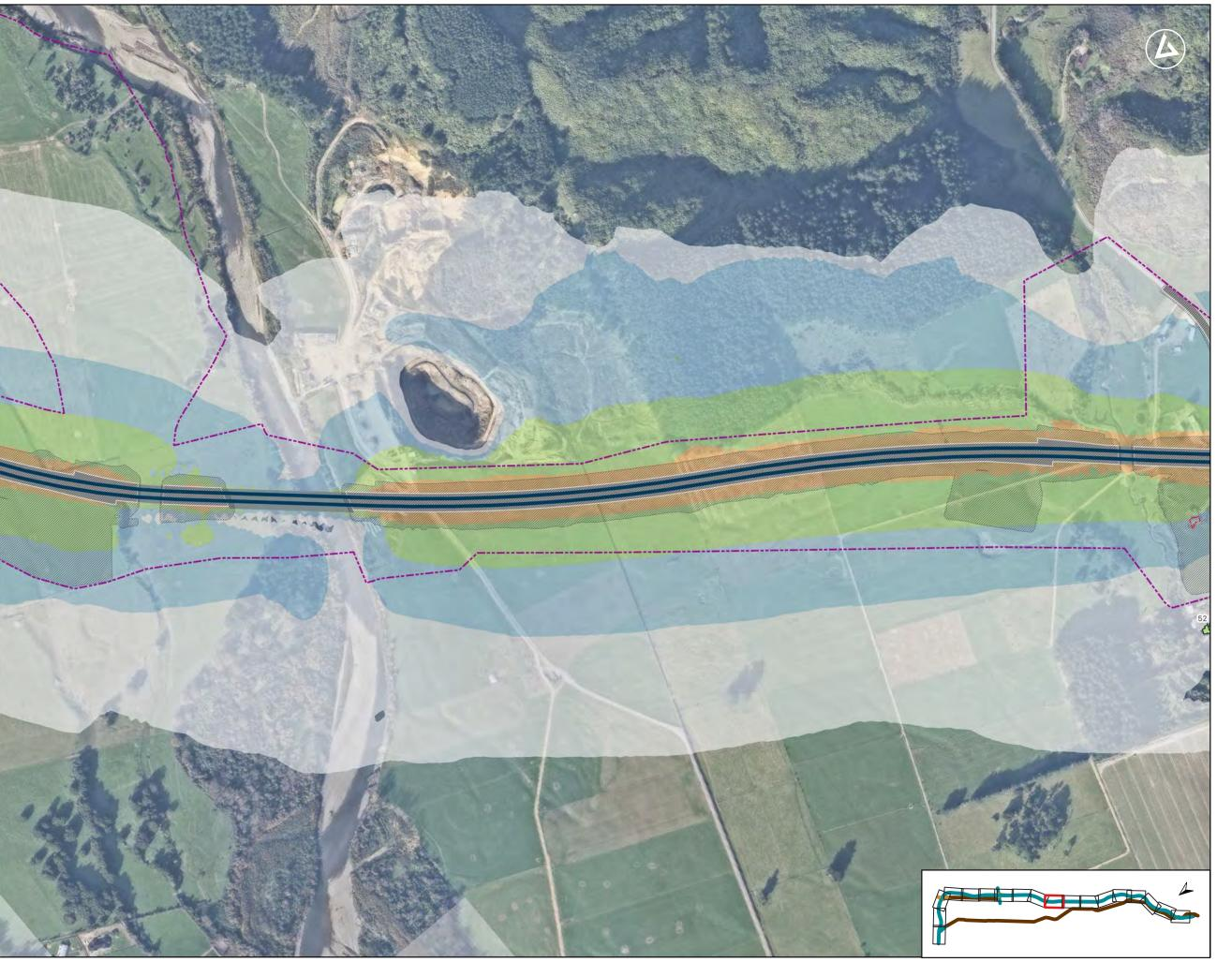
Predicted sound levels (2039) Selected Options (Mitigation) Figure NV209

Drawn

MS

Date







Imagery (C) Nearmap 2022 Building Outlines (C) LINZ 2022

EPA (30mm)

EPA (50mm)

Chipseal

Scale 1:5000

Project

Ōtaki to North of Levin

Client

Stantec (for Waka Kotahi)

Title

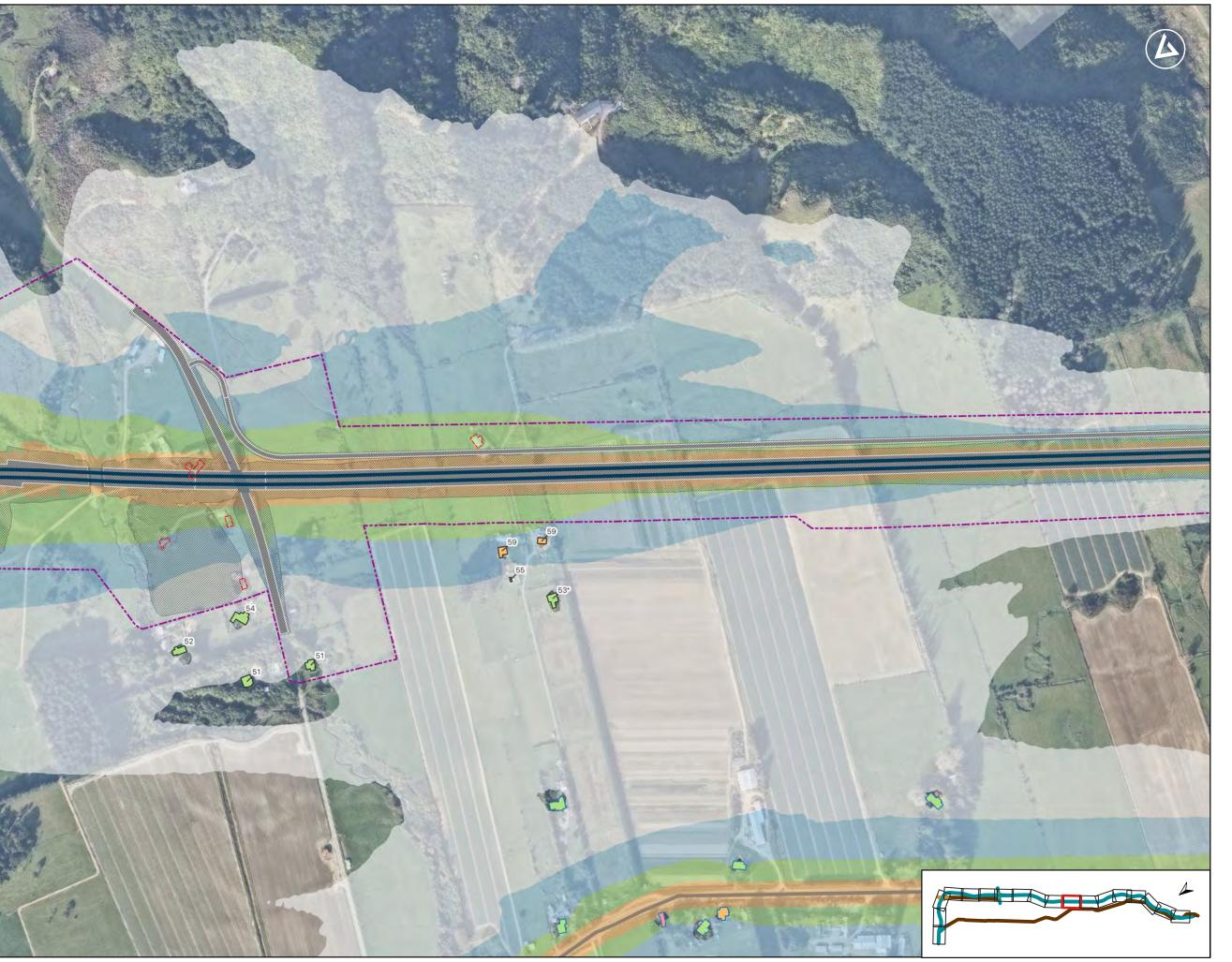
Predicted sound levels (2039) Selected Options (Mitigation) Figure NV210


Drawn

MS

Date







Imagery (C) Nearmap 2022 Building Outlines (C) LINZ 2022

Scale 1:5000

——— Chipseal

Project

Ōtaki to North of Levin

Client

Stantec (for Waka Kotahi)

Title

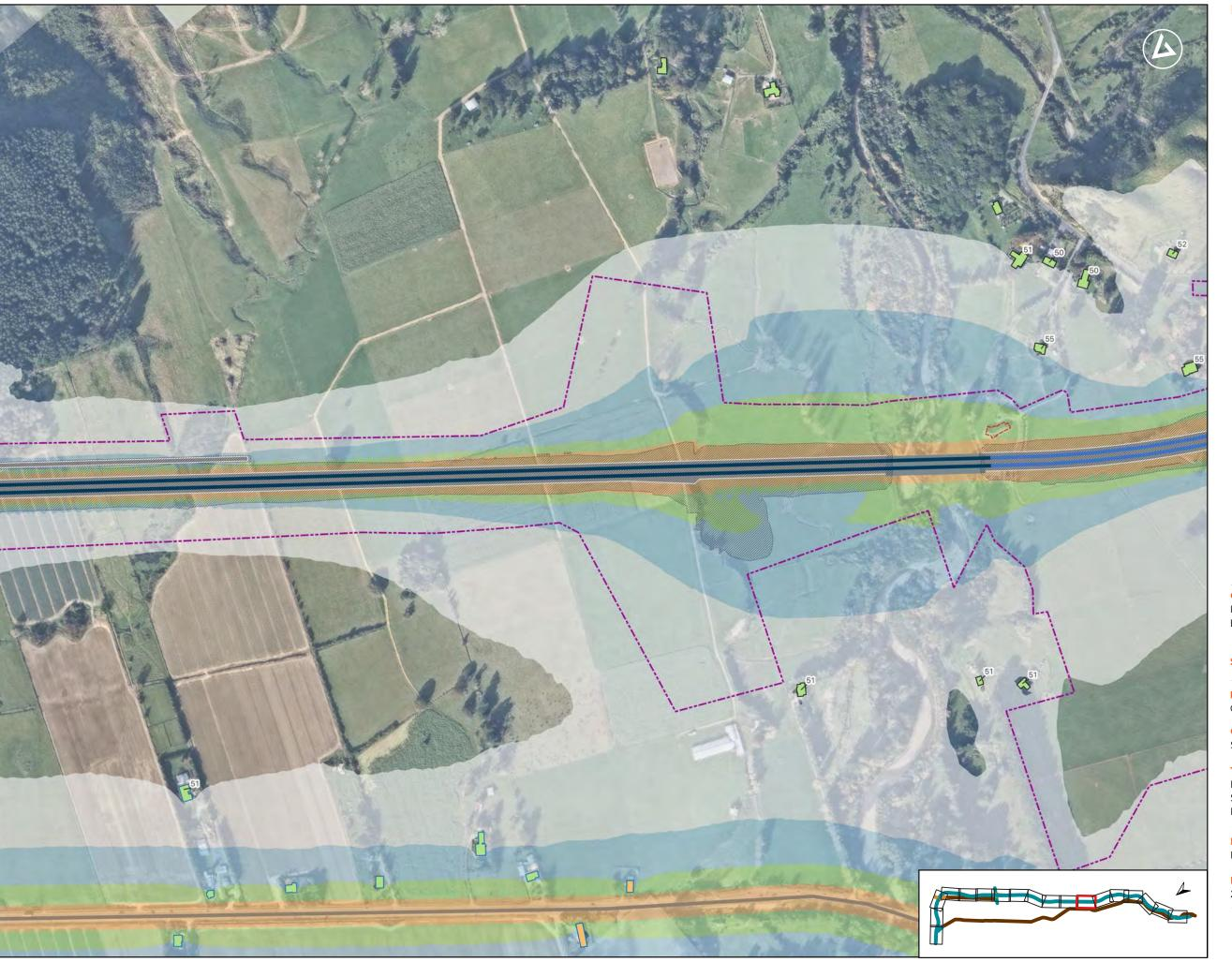
Predicted sound levels (2039) Selected Options (Mitigation) Figure NV211

Drawn

MS

Date







Imagery (C) Nearmap 2022 Building Outlines (C) LINZ 2022

Scale 1:5000

Road surface

EPA (30mm)

EPA (50mm)

Chipseal

Project

Ōtaki to North of Levin

Client

Stantec (for Waka Kotahi)

Title

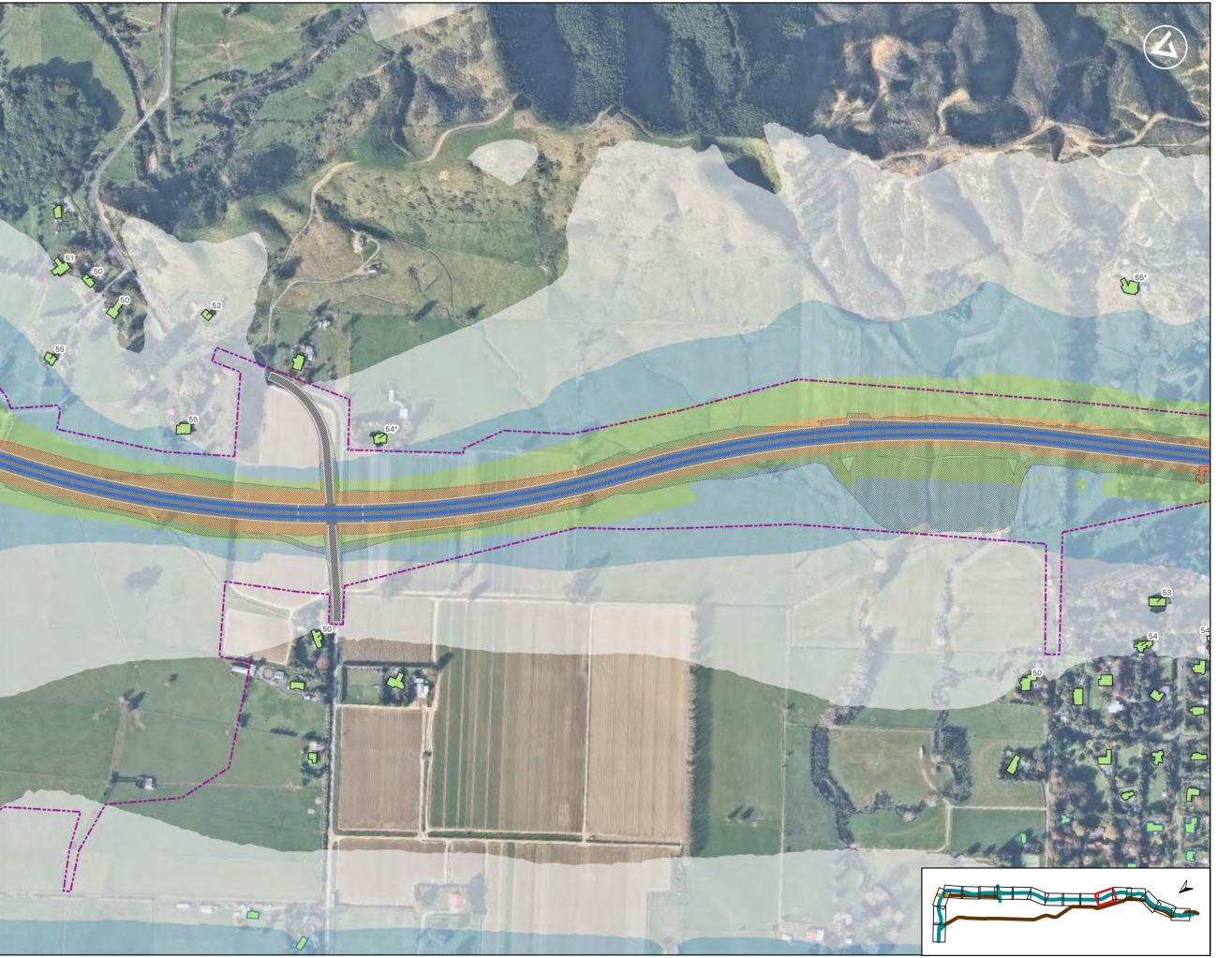
Predicted sound levels (2039) Selected Options (Mitigation) Figure NV212

Drawn

MS

Date







Imagery (C) Nearmap 2022 Building Outlines (C) LINZ 2022

Scale 1:5000

——— Chipseal

Project

Ōtaki to North of Levin

Client

Stantec (for Waka Kotahi)

Title

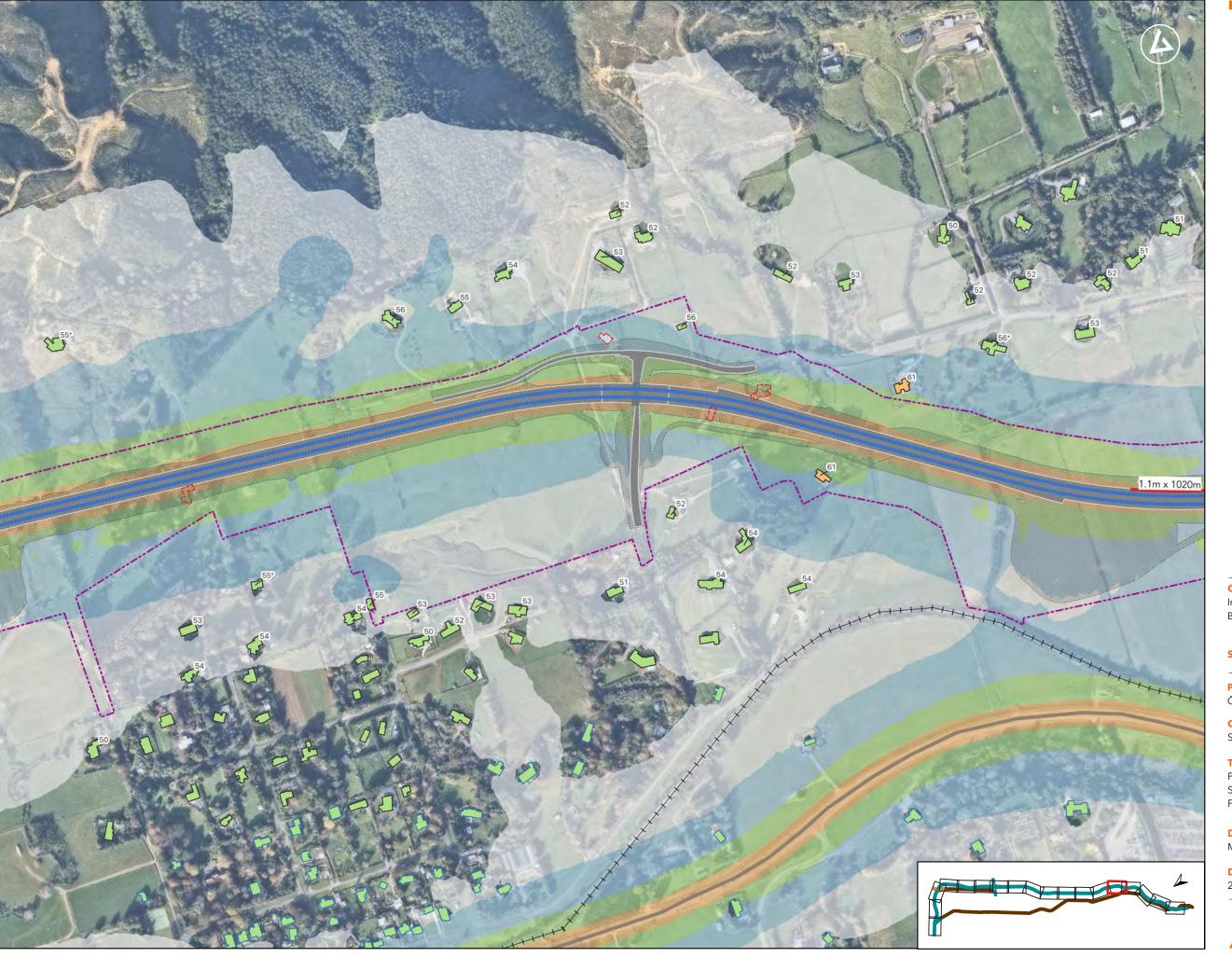
Predicted sound levels (2039) Selected Options (Mitigation) Figure NV213

Drawn

MS

Date







Earthworks

Noise contours

50-55 dB

55-60 dB

60-65 dB

60-65 di

65-70 dB

PPF

Category A (New Road)

Category B (New Road)

Category A (Altered Road)

Category B (Altered Road)

Category C (Altered Road)

* Crown owned

PPFs removed

Noise wall

Road surface

EPA (30mm)

EPA (50mm)

——— Chipseal

SMA

Comments

Imagery (C) Nearmap 2022 Building Outlines (C) LINZ 2022

Scale 1:5000

Project

Ōtaki to North of Levin

Client

Stantec (for Waka Kotahi)

Title

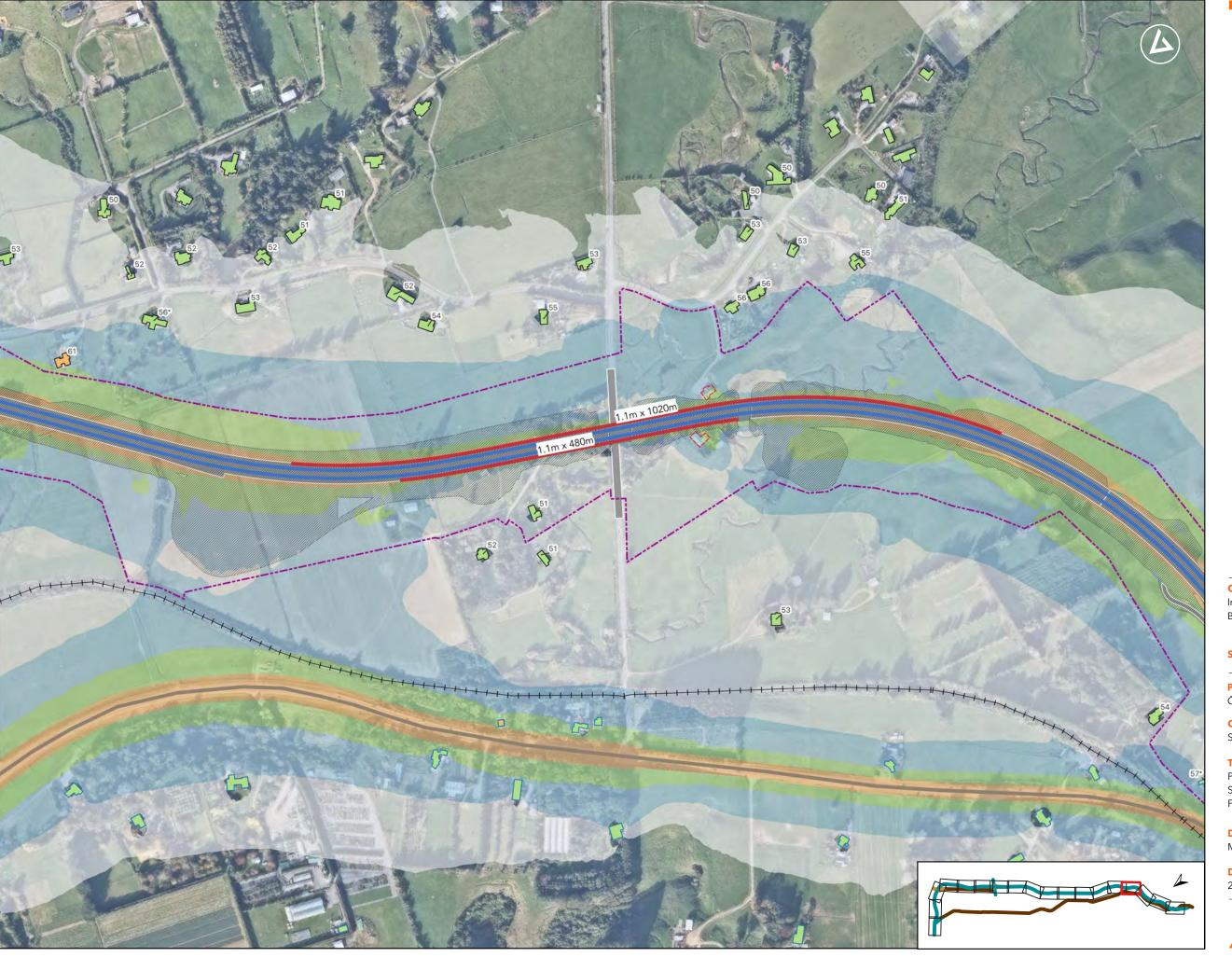
Predicted sound levels (2039) Selected Options (Mitigation) Figure NV214

Drawn

MS

Date







Earthworks

Noise contours

50-55 dB

55-60 dB

60-65 dB

65-70 dB

Category A (New Road)

Category B (New Road)

Category A (Altered Road)

Category B (Altered Road) Category C (Altered Road)

* Crown owned

PPFs removed

Noise wall

Road surface

EPA (30mm)

EPA (50mm)

——— Chipseal

Comments

Imagery (C) Nearmap 2022 Building Outlines (C) LINZ 2022

Scale 1:5000

Project

Ōtaki to North of Levin

Stantec (for Waka Kotahi)

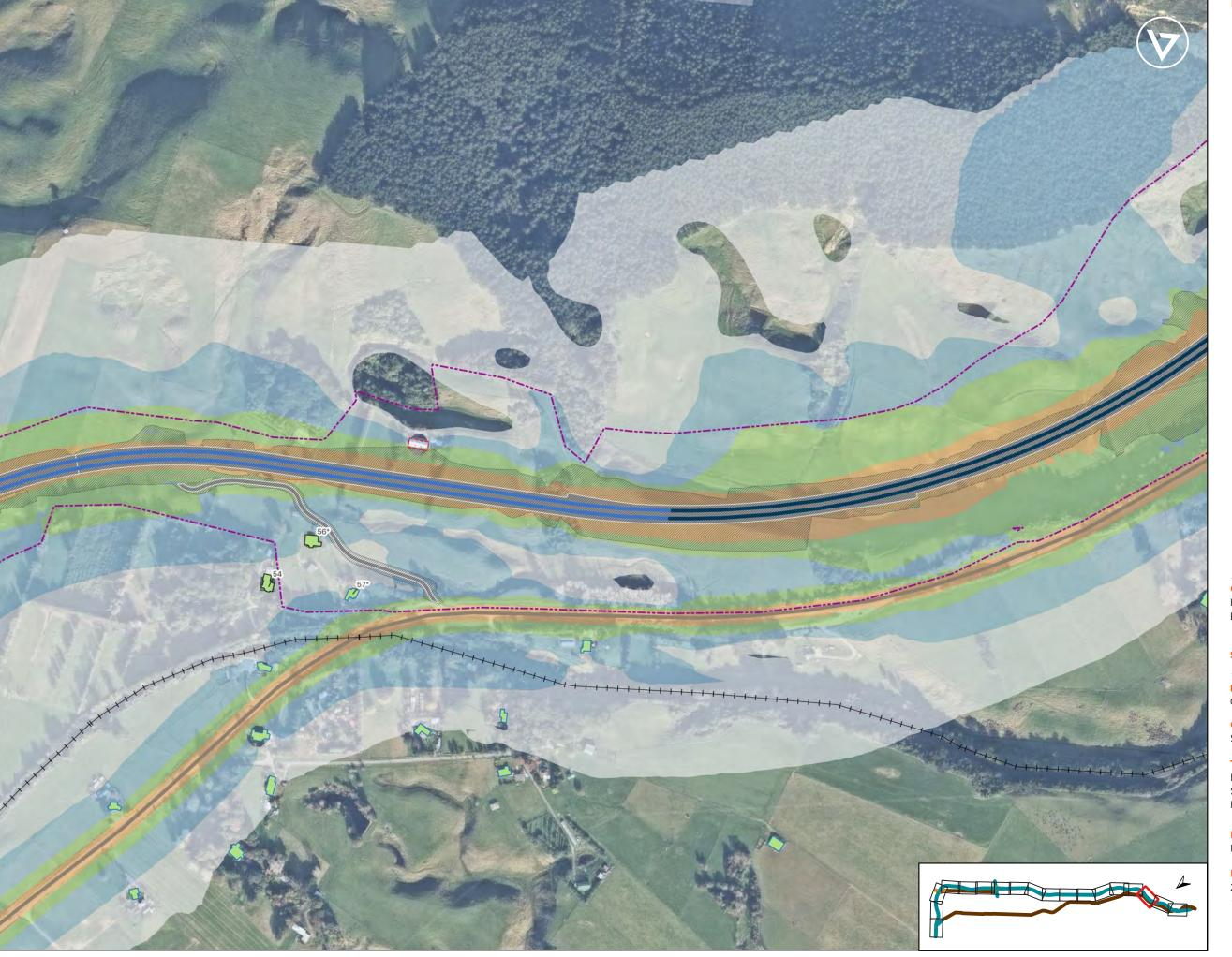
Predicted sound levels (2039) Selected Options (Mitigation) Figure NV215

Drawn

MS

Date







Earthworks

Noise contours

50-55 dB

30-33 u

55-60 dB

60-65 dB

65-70 dB

PPFs

Category A (New Road)

Category B (New Road)

Category A (Altered Road)

Category B (Altered Road)

Category C (Altered Road)

* Crown owned

PPFs removed

Noise wall

Road surface

EPA (30mm)

EPA (50mm)

—— Chipseal

SMA

Comments

Imagery (C) Nearmap 2022 Building Outlines (C) LINZ 2022

Scale 1:5000

Project

Ōtaki to North of Levin

Client

Stantec (for Waka Kotahi)

Title

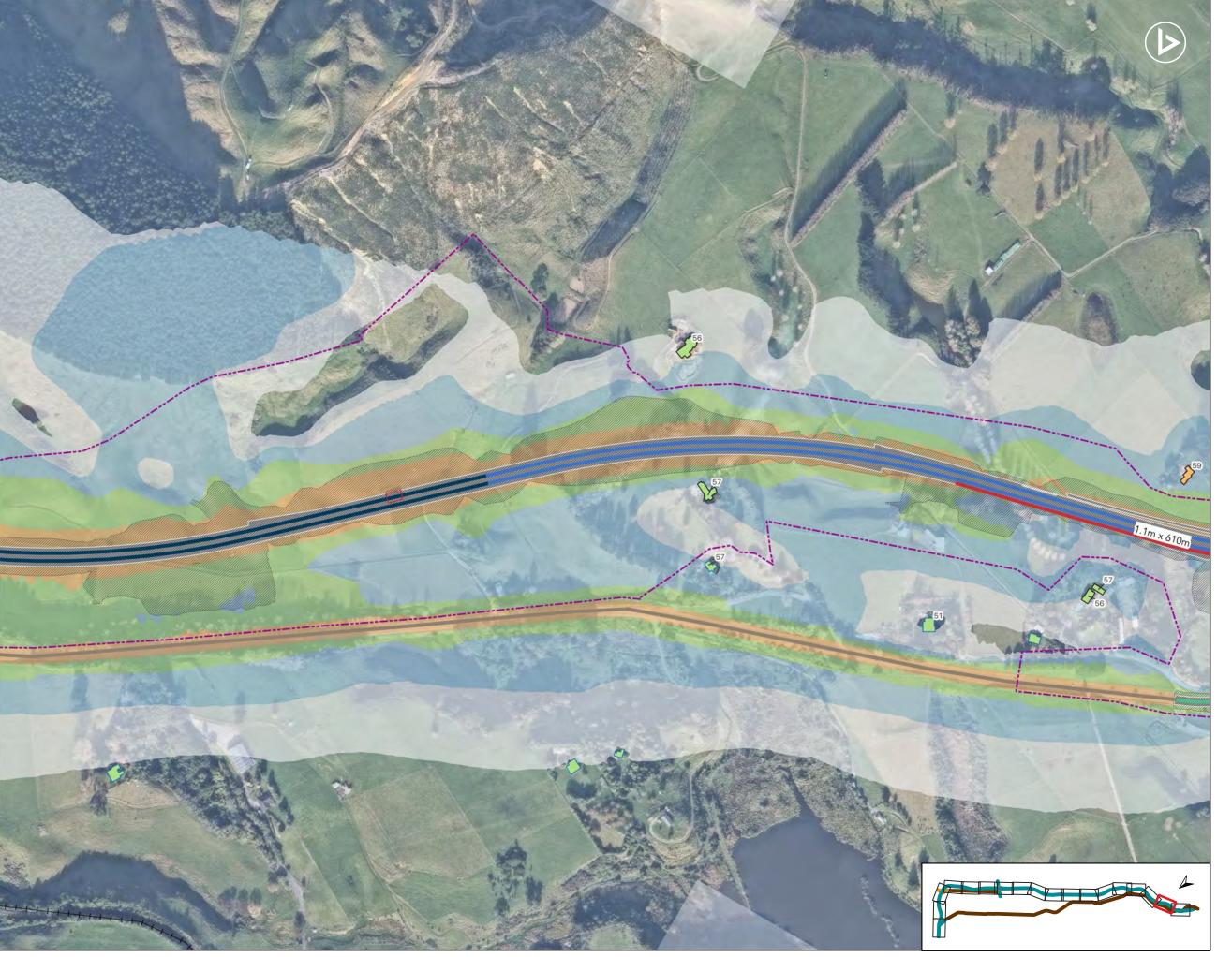
Predicted sound levels (2039) Selected Options (Mitigation) Figure NV216


Drawn

MS

Date







Imagery (C) Nearmap 2022 Building Outlines (C) LINZ 2022

——— Chipseal

Scale 1:5000

Project

Ōtaki to North of Levin

Client

Stantec (for Waka Kotahi)

Title

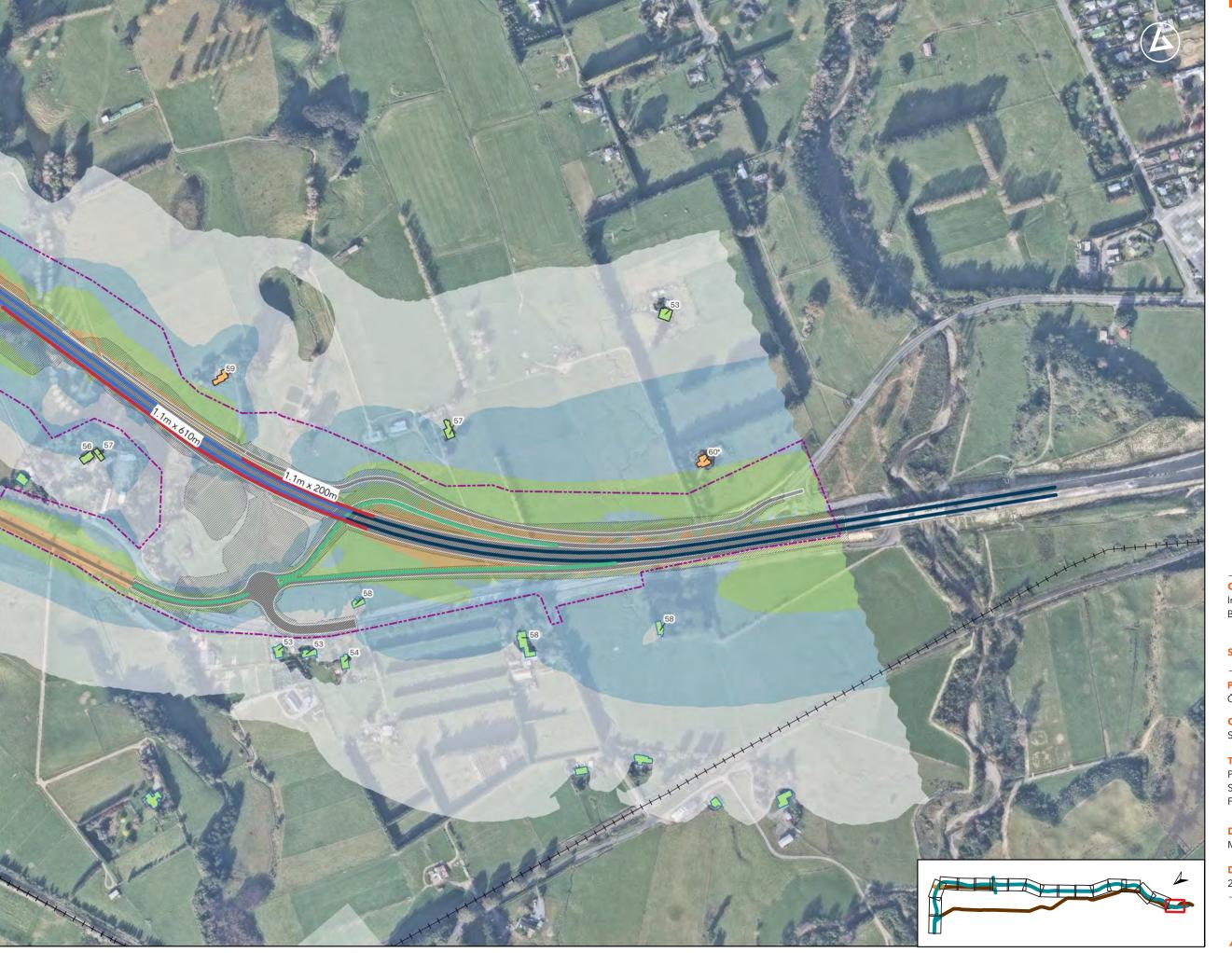
Predicted sound levels (2039) Selected Options (Mitigation) Figure NV217

Drawn

MS

Date





Proposed Designation

Earthworks

Noise contours

50-55 dB

30-33 u

55-60 dB

60-65 dB

65-70 dB

PPFs

Category A (New Road)

Category B (New Road)

Category A (Altered Road)

Category B (Altered Road)

Category C (Altered Road)

* Crown owned

PPFs removed

Noise wall

Road surface

EPA (30mm)

EPA (50mm)

Chipseal

SMA

Comments

Imagery (C) Nearmap 2022 Building Outlines (C) LINZ 2022

Scale 1:5000

Project

Ōtaki to North of Levin

Client

Stantec (for Waka Kotahi)

Title

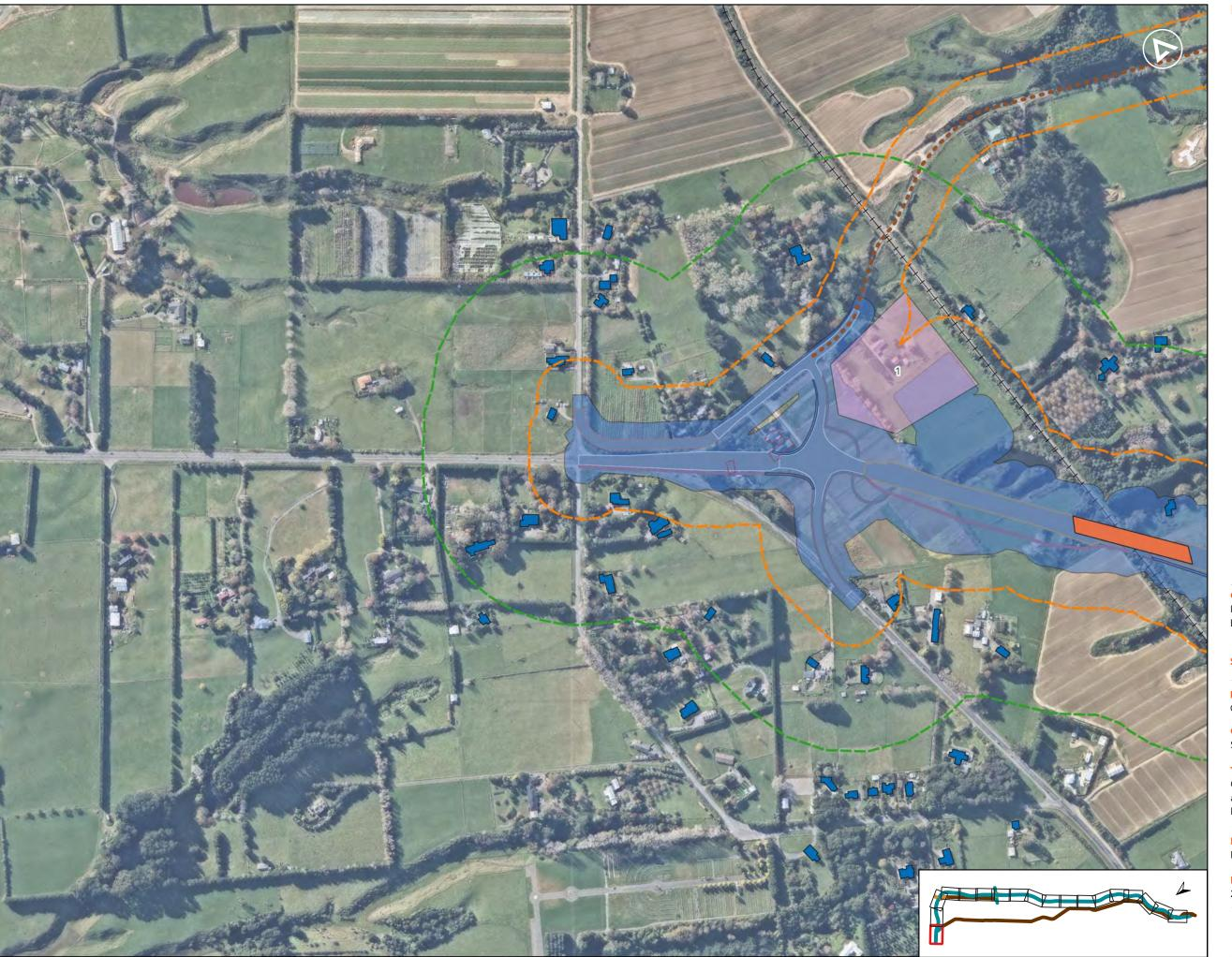
Predicted sound levels (2039) Selected Options (Mitigation) Figure NV218

Drawn

MS

Date





Proposed Designation

Buildings

* Crown owned

PPFs removed

Activities

Earthworks

Local roads used for site access

Bridges

Yards

Effects areas

Construction buffer (50m)

Construction buffer (200m)

Comments

Imagery (C) Nearmap 2022 Building outlines (C) LINZ 2022

Scale 1:5000

Project

Ōtaki to North of Levin

Client

Stantec (for Waka Kotahi)

Title

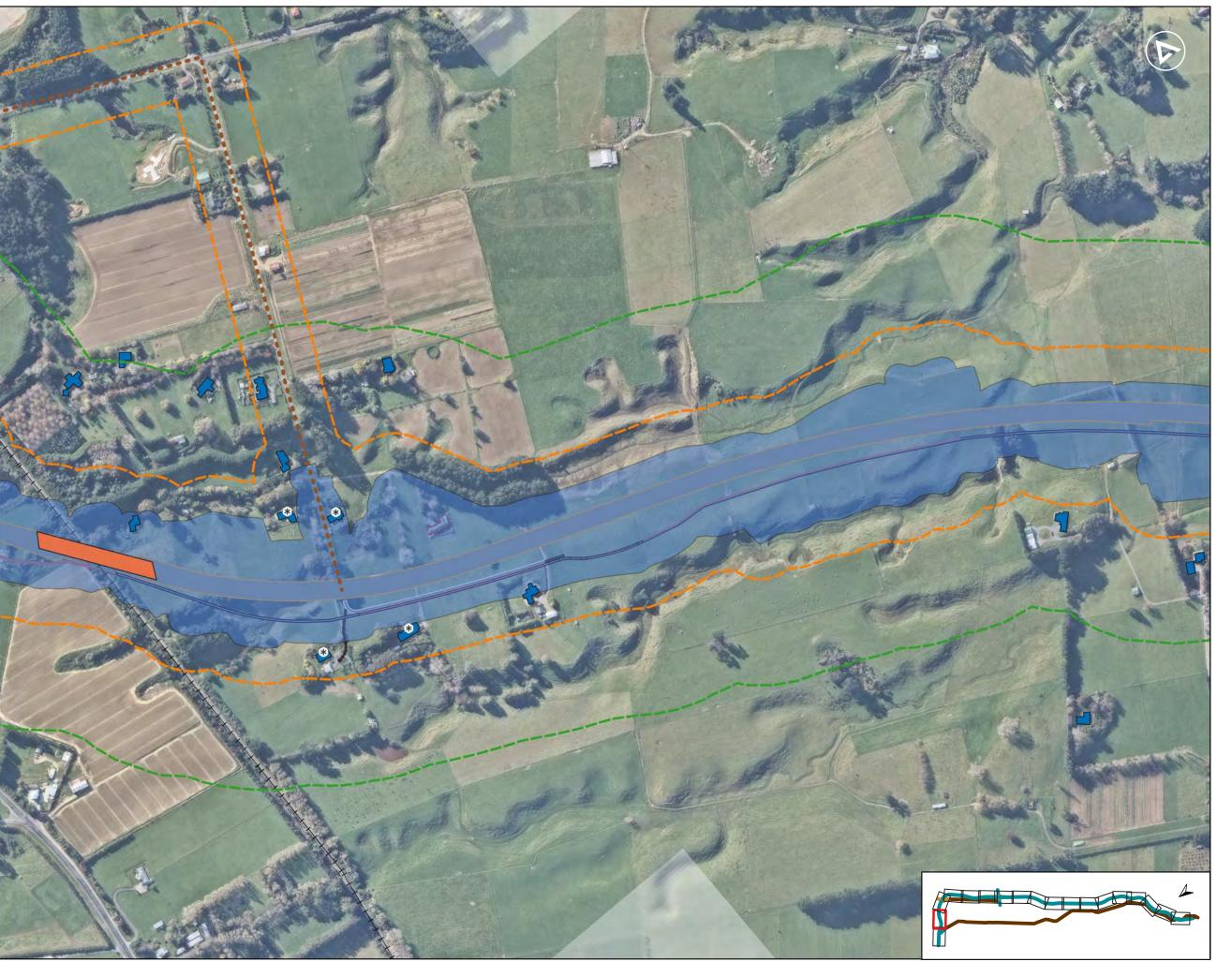
Construction activities and effects areas Figure NV301

Drawn

MS

Date





Proposed Designation

Buildings

* Crown owned

PPFs removed

Activities

Earthworks

Local roads used for site access

Bridges

Yards

Effects areas

Construction buffer (50m)

Construction buffer (200m)

Comments

Imagery (C) Nearmap 2022 Building outlines (C) LINZ 2022

Scale 1:5000

Project

Ōtaki to North of Levin

Client

Stantec (for Waka Kotahi)

Construction activities and effects areas Figure NV302

Drawn

MS

Date





Proposed Designation

Buildings

* Crown owned

PPFs removed

Activities

Earthworks

Local roads used for site access

Bridges

Yards

Effects areas

Construction buffer (50m)

Construction buffer (200m)

Comments

Imagery (C) Nearmap 2022 Building outlines (C) LINZ 2022

Scale 1:5000

Project

Ōtaki to North of Levin

Client

Stantec (for Waka Kotahi)

Title

Construction activities and effects areas Figure NV303

Drawn

MS

Date





Proposed Designation

Buildings

* Crown owned

PPFs removed

Activities

Earthworks

Local roads used for site access

Bridges Yards

Effects areas

Construction buffer (50m)

Construction buffer (200m)

Comments

Imagery (C) Nearmap 2022 Building outlines (C) LINZ 2022

Scale 1:5000

Project

Ōtaki to North of Levin

Client

Stantec (for Waka Kotahi)

Title

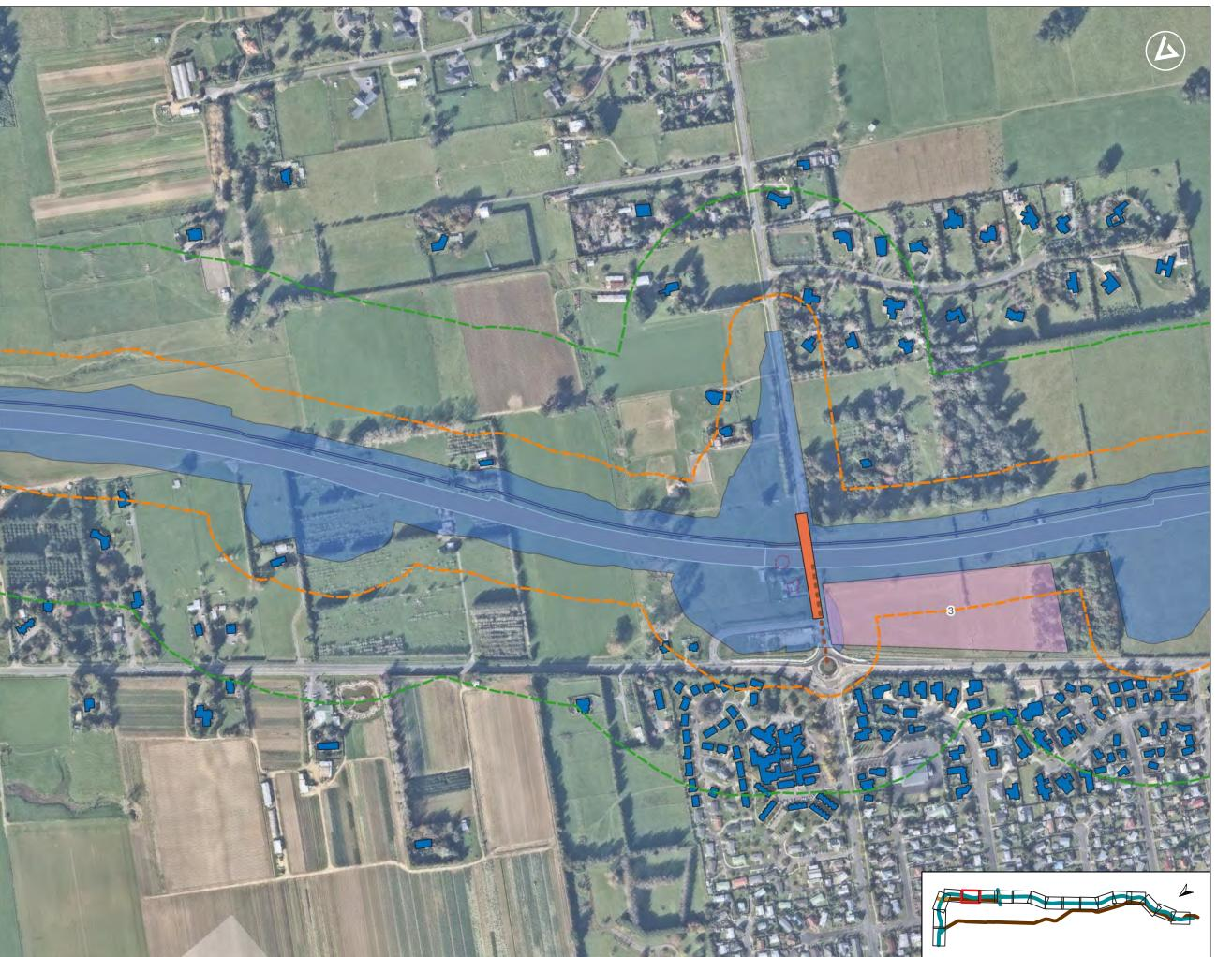
Construction activities and effects areas Figure NV304

Drawn

MS

Date





Proposed Designation

Buildings

* Crown owned

PPFs removed

Activities

Earthworks

Local roads used for site access

Bridges

Yards

Effects areas

Construction buffer (50m)

Construction buffer (200m)

Comments

Imagery (C) Nearmap 2022 Building outlines (C) LINZ 2022

Scale 1:5000

Project

Ōtaki to North of Levin

Client

Stantec (for Waka Kotahi)

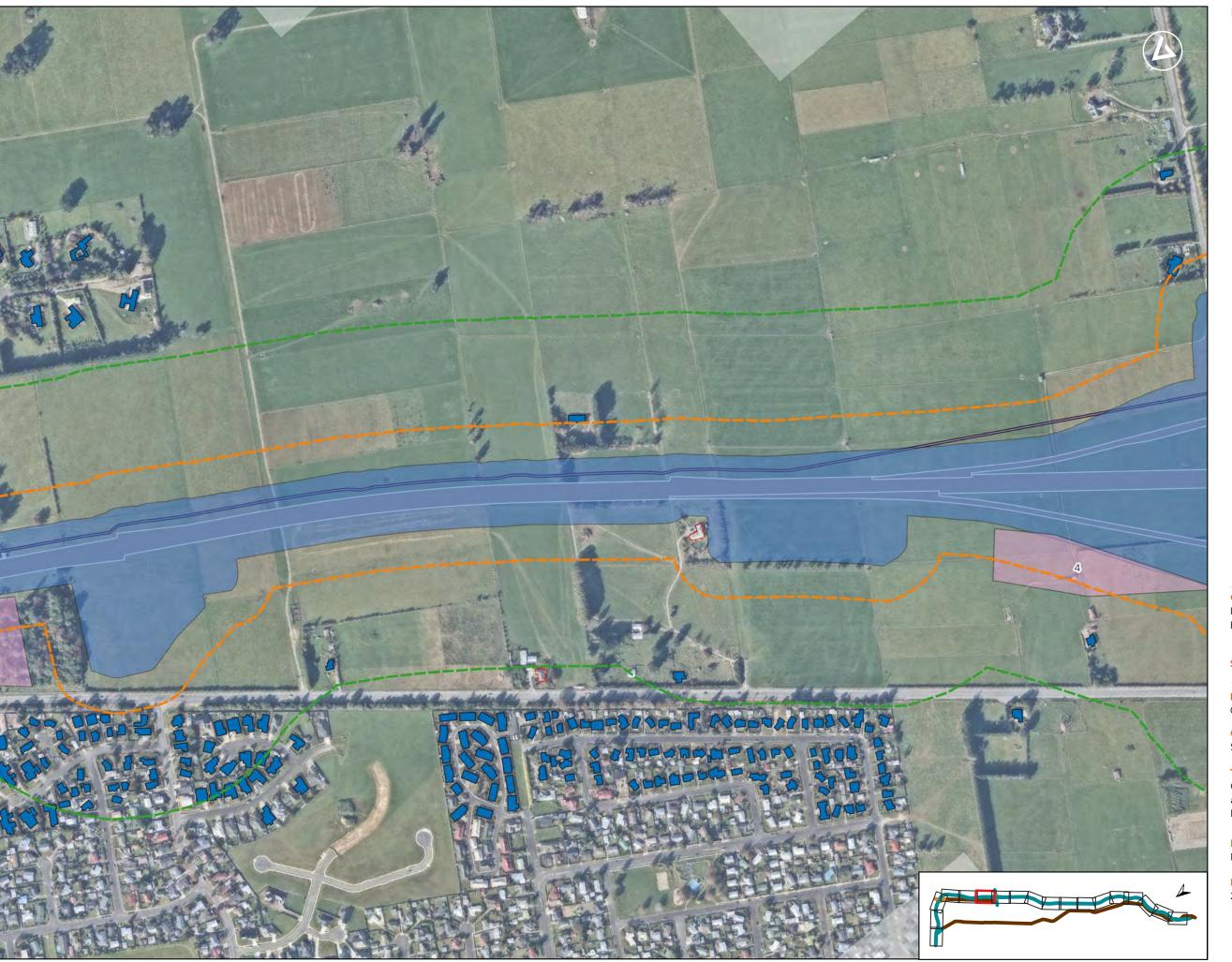
Construction activities and effects areas Figure NV305

Drawn

MS

Date





Proposed Designation

Buildings

* Crown owned

PPFs removed

Activities

Earthworks

Local roads used for site access

Bridges

Yards

Effects areas

Construction buffer (50m)

Construction buffer (200m)

Comments

Imagery (C) Nearmap 2022 Building outlines (C) LINZ 2022

Scale 1:5000

Project

Ōtaki to North of Levin

Stantec (for Waka Kotahi)

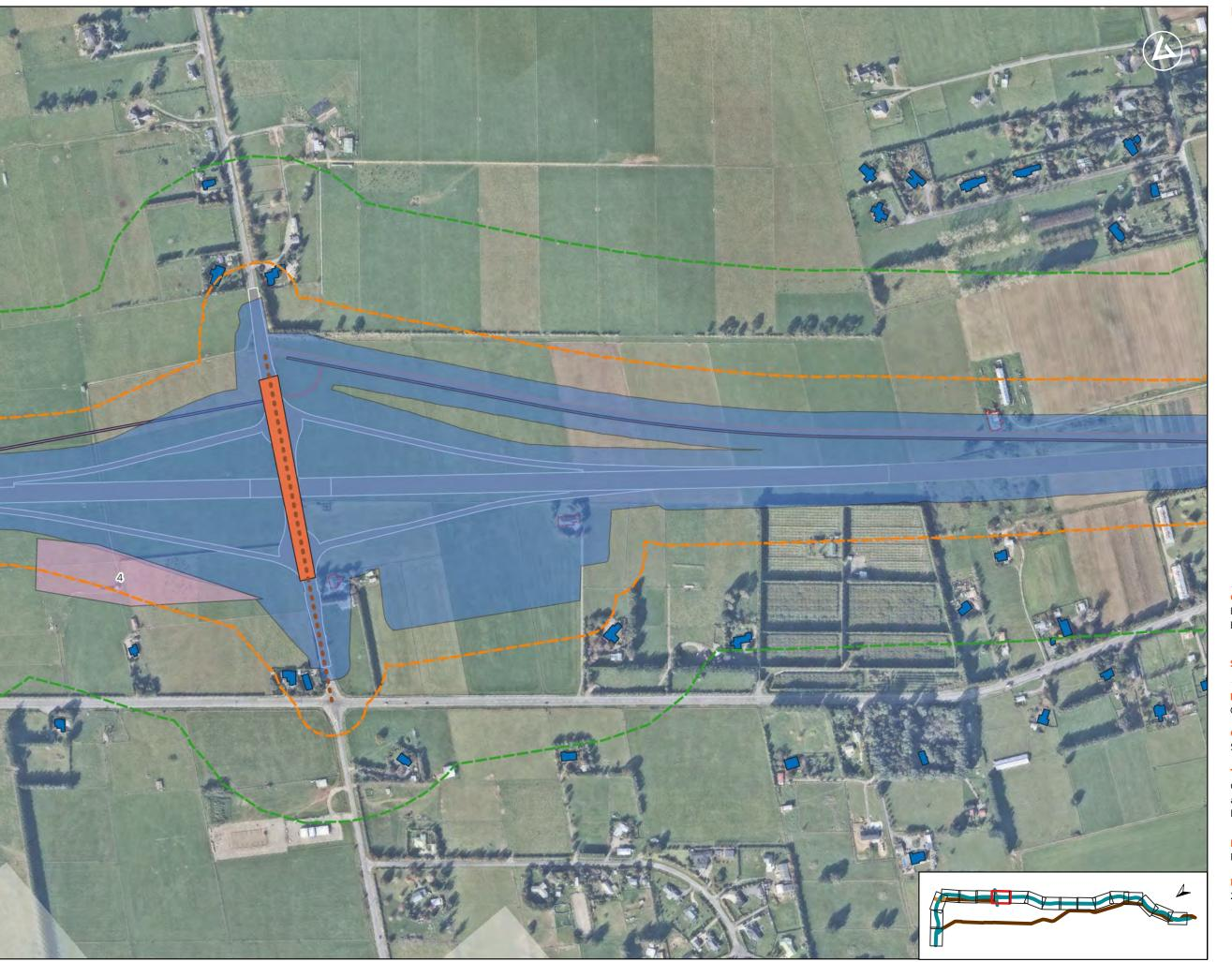
Construction activities and effects areas Figure NV306

Drawn

MS

Date





Proposed Designation

Buildings

* Crown owned

PPFs removed

Activities

Earthworks

Local roads used for site access Bridges

Yards

Effects areas

Construction buffer (50m)

Construction buffer (200m)

Comments

Imagery (C) Nearmap 2022 Building outlines (C) LINZ 2022

Scale 1:5000

Project

Ōtaki to North of Levin

Stantec (for Waka Kotahi)

Title

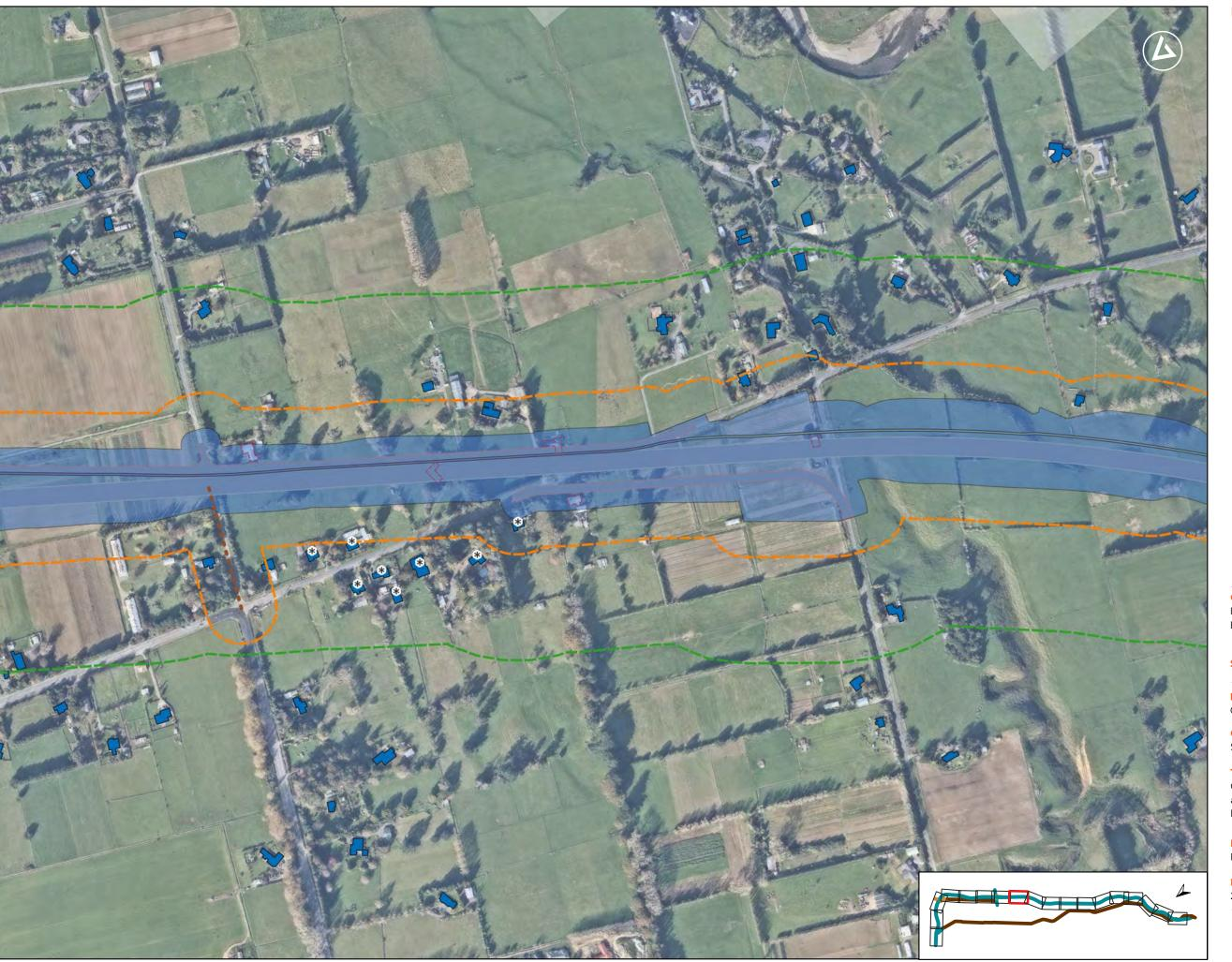
Construction activities and effects areas Figure NV307

Drawn

MS

Date





Proposed Designation

Buildings

* Crown owned

PPFs removed

Activities

Earthworks

Local roads used for site access

Bridges Yards

Effects areas

Construction buffer (50m)

Construction buffer (200m)

Comments

Imagery (C) Nearmap 2022 Building outlines (C) LINZ 2022

Scale 1:5000

Project

Ōtaki to North of Levin

Stantec (for Waka Kotahi)

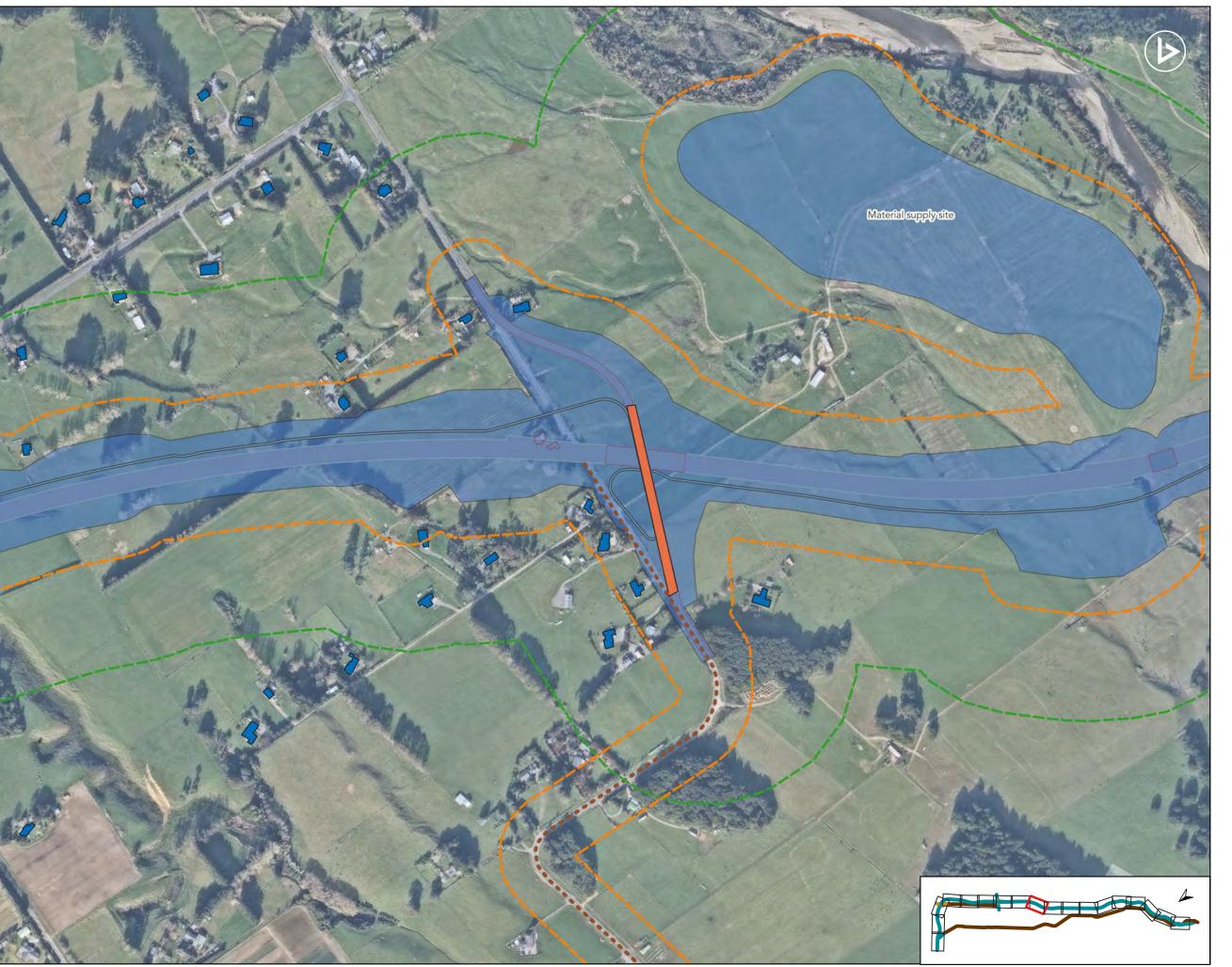
Construction activities and effects areas Figure NV308

Drawn

MS

Date







Buildings

* Crown owned

PPFs removed

Activities

Earthworks

Local roads used for site access

Bridges

Yards

Effects areas

Construction buffer (50m)



Construction buffer (200m)

Comments

Imagery (C) Nearmap 2022 Building outlines (C) LINZ 2022

Scale 1:5000

Project

Ōtaki to North of Levin

Stantec (for Waka Kotahi)

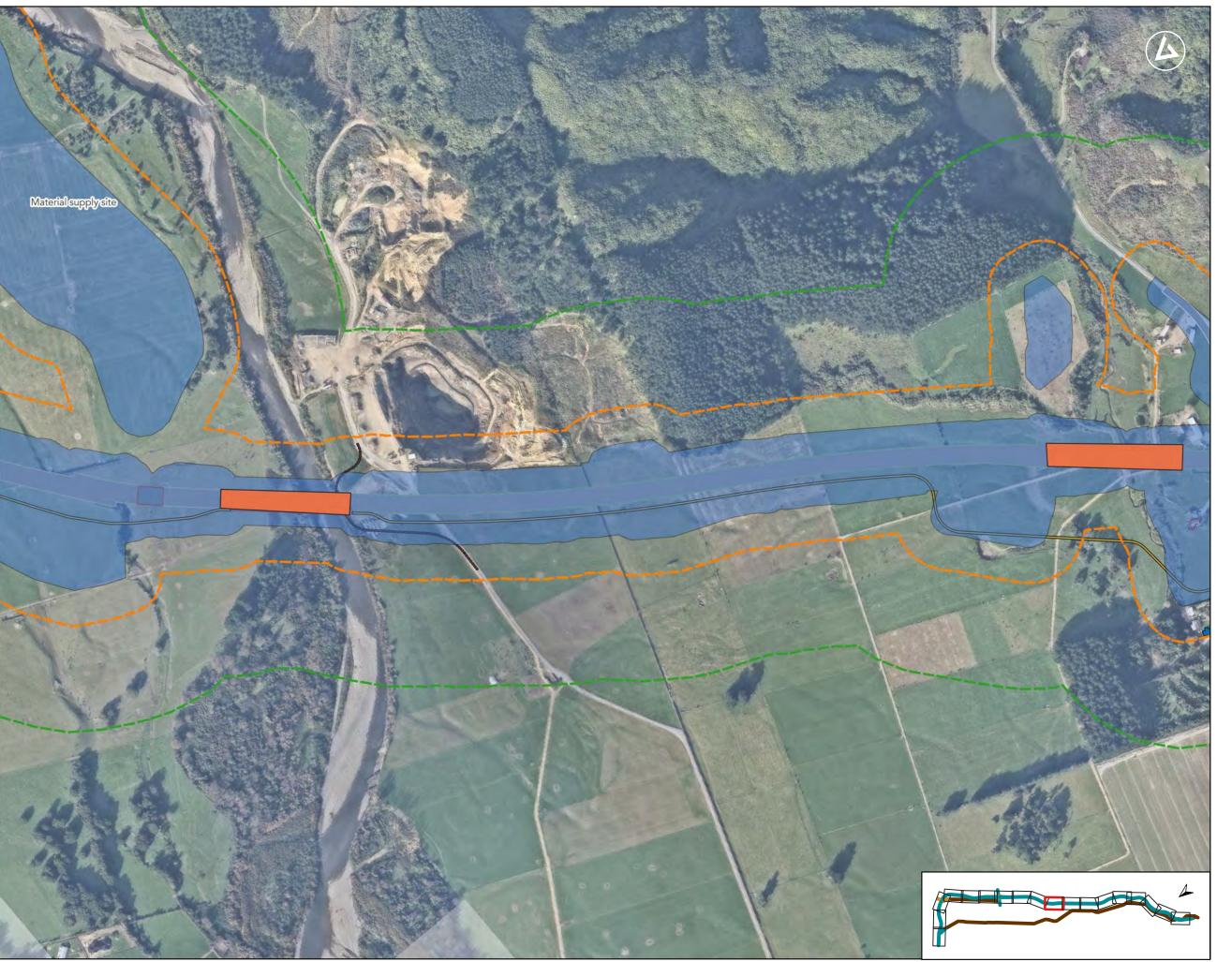
Construction activities and effects areas Figure NV309

Drawn

MS

Date





Proposed Designation

Buildings

* Crown owned

PPFs removed

Activities

Earthworks

Local roads used for site access

Bridges

Yards

Effects areas

Construction buffer (50m)

Construction buffer (200m)

Comments

Imagery (C) Nearmap 2022 Building outlines (C) LINZ 2022

Scale 1:5000

Project

Ōtaki to North of Levin

Client

Stantec (for Waka Kotahi)

Title

Construction activities and effects areas Figure NV310

Drawn

MS

Date







Buildings

* Crown owned

Activities

Earthworks

PPFs removed

Local roads used for site access Bridges

Yards

Effects areas

Construction buffer (50m)



Construction buffer (200m)

Comments

Imagery (C) Nearmap 2022 Building outlines (C) LINZ 2022

Scale 1:5000

Project

Ōtaki to North of Levin

Stantec (for Waka Kotahi)

Title

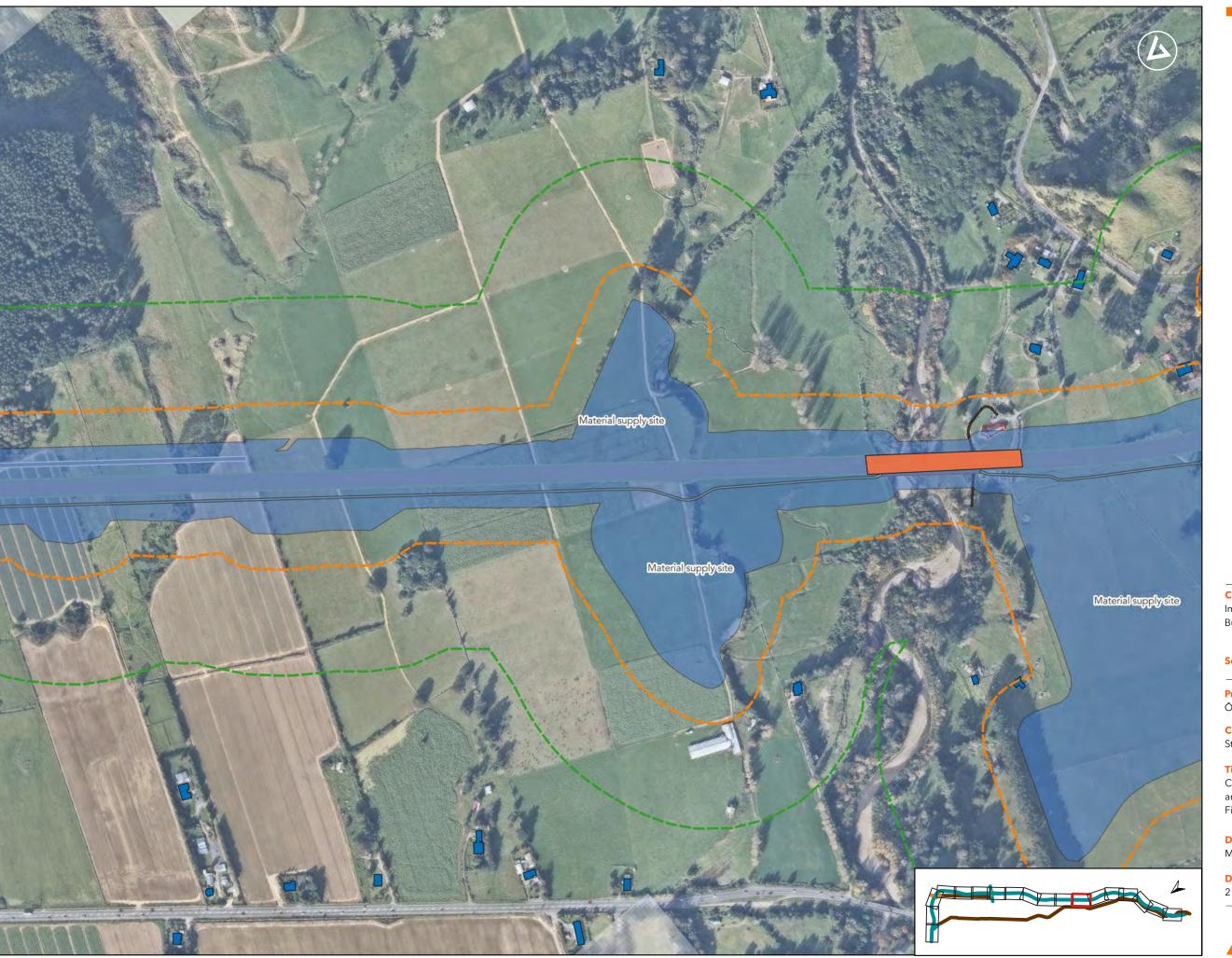
Construction activities and effects areas Figure NV311

Drawn

MS

Date







Buildings

* Crown owned

PPFs removed

Activities

Earthworks

Local roads used for site access

Bridges

Yards

Effects areas

Construction buffer (50m)

Construction buffer (200m)

Comments

Imagery (C) Nearmap 2022 Building outlines (C) LINZ 2022

Scale 1:5000

Project

Ōtaki to North of Levin

Client

Stantec (for Waka Kotahi)

Title

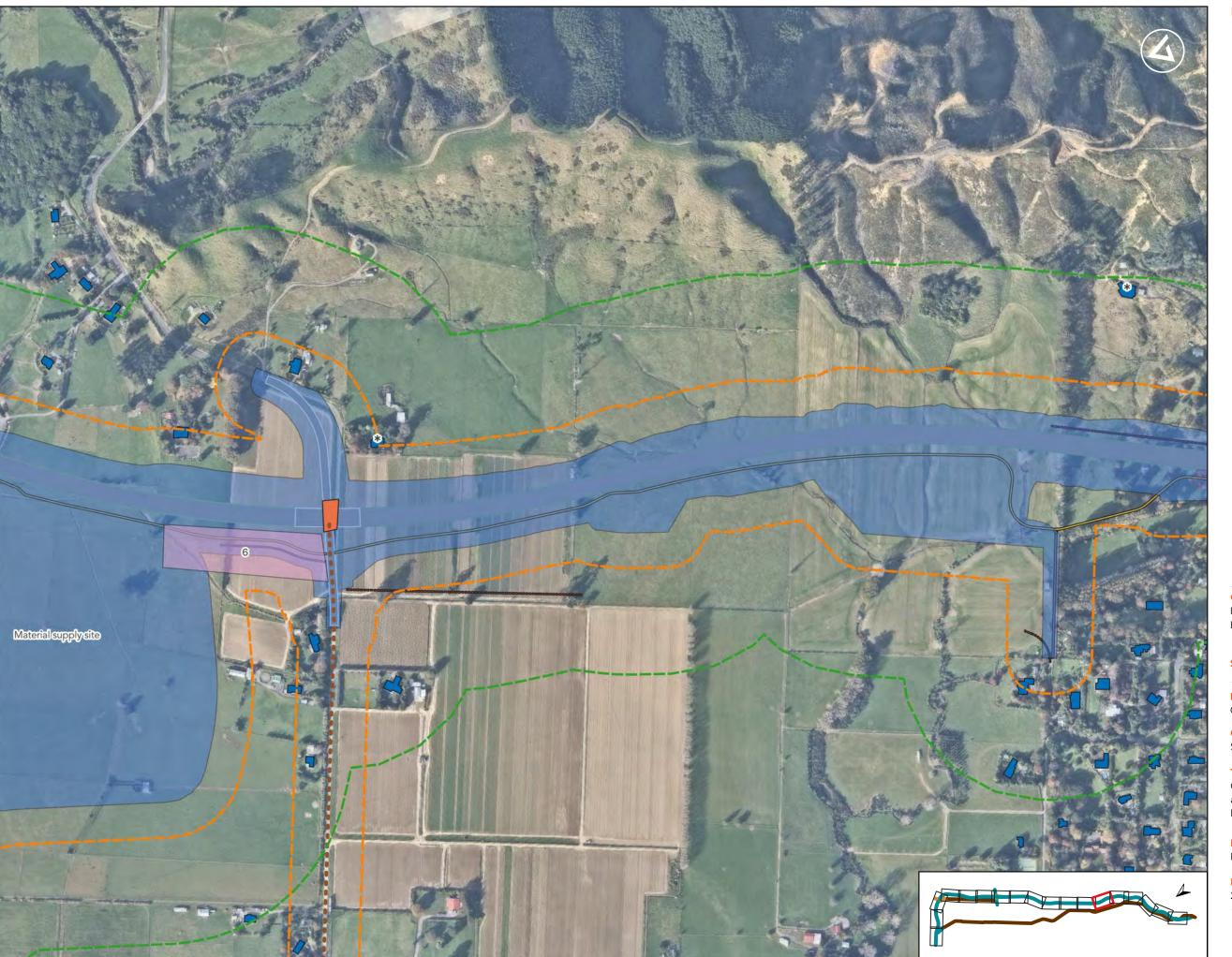
Construction activities and effects areas Figure NV312

Drawn

MS

Date





Proposed Designation

Buildings

* Crown owned

PPFs removed

Activities

Earthworks

Local roads used for site access

Bridges

Yards

Effects areas

Construction buffer (50m)

Construction buffer (200m)

Comments

Imagery (C) Nearmap 2022 Building outlines (C) LINZ 2022

Scale 1:5000

Project

Ōtaki to North of Levin

Stantec (for Waka Kotahi)

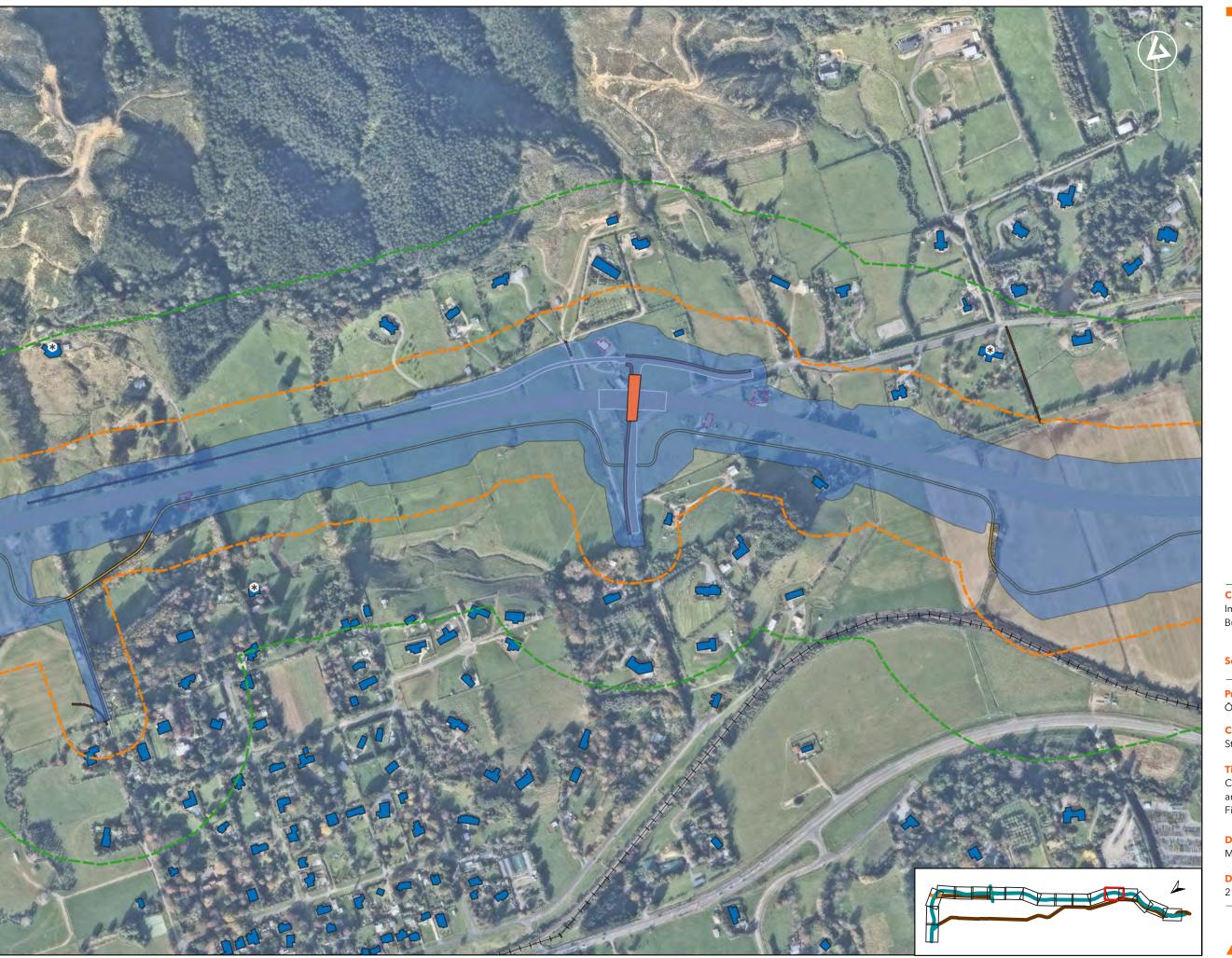
Construction activities and effects areas Figure NV313

Drawn

MS

Date







Buildings

* Crown owned

PPFs removed

Activities

Earthworks

Local roads used for site access

Bridges

Yards

Effects areas

Construction buffer (50m)

Construction buffer (200m)

Comments

Imagery (C) Nearmap 2022 Building outlines (C) LINZ 2022

Scale 1:5000

Project

Ōtaki to North of Levin

Stantec (for Waka Kotahi)

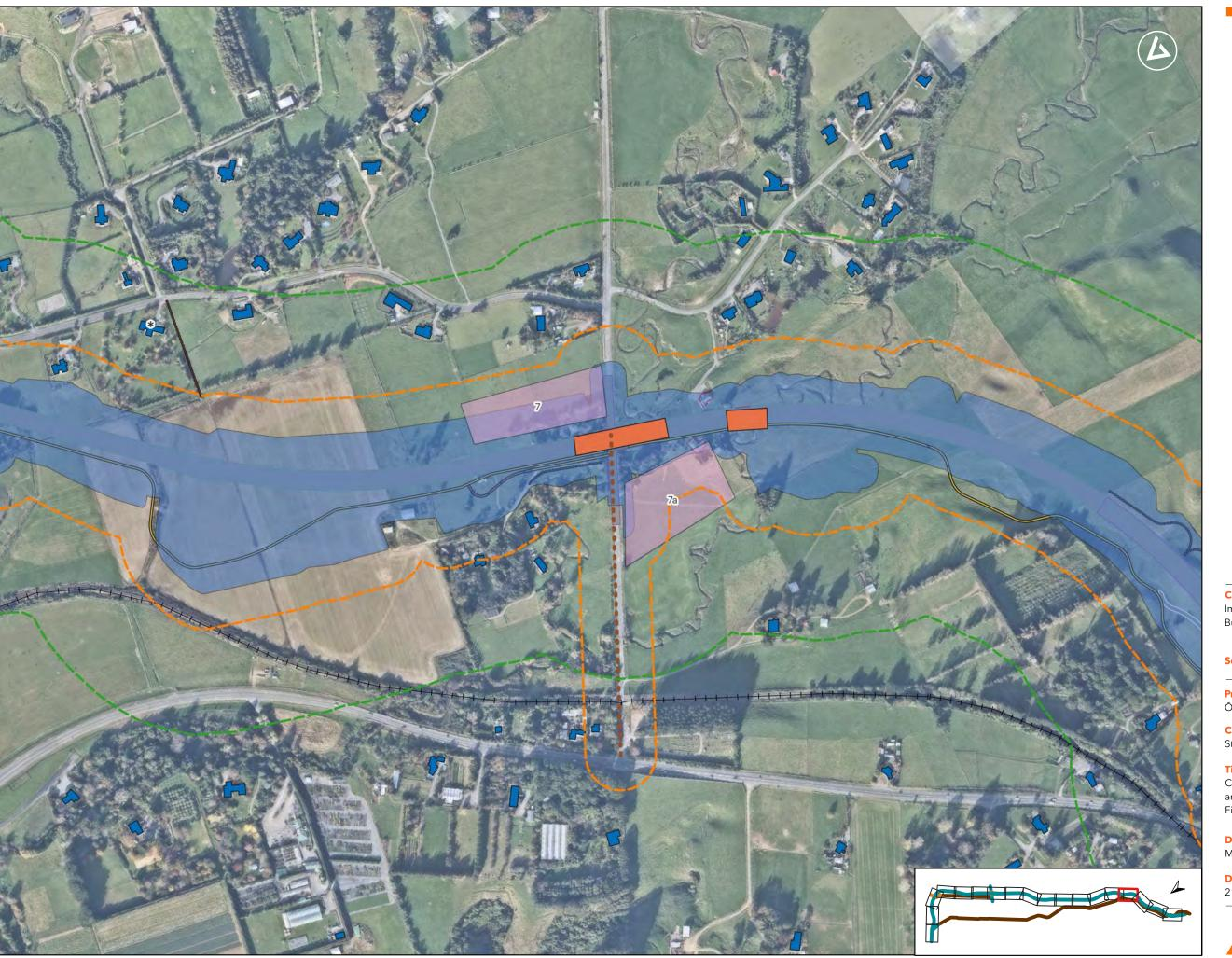
Construction activities and effects areas Figure NV314

Drawn

MS

Date





Proposed Designation

Buildings

* Crown owned

PPFs removed

Activities

Earthworks

Local roads used for site access

Bridges

Effects areas

Construction buffer (50m)

Construction buffer (200m)

Comments

Imagery (C) Nearmap 2022 Building outlines (C) LINZ 2022

Scale 1:5000

Project

Ōtaki to North of Levin

Stantec (for Waka Kotahi)

Title

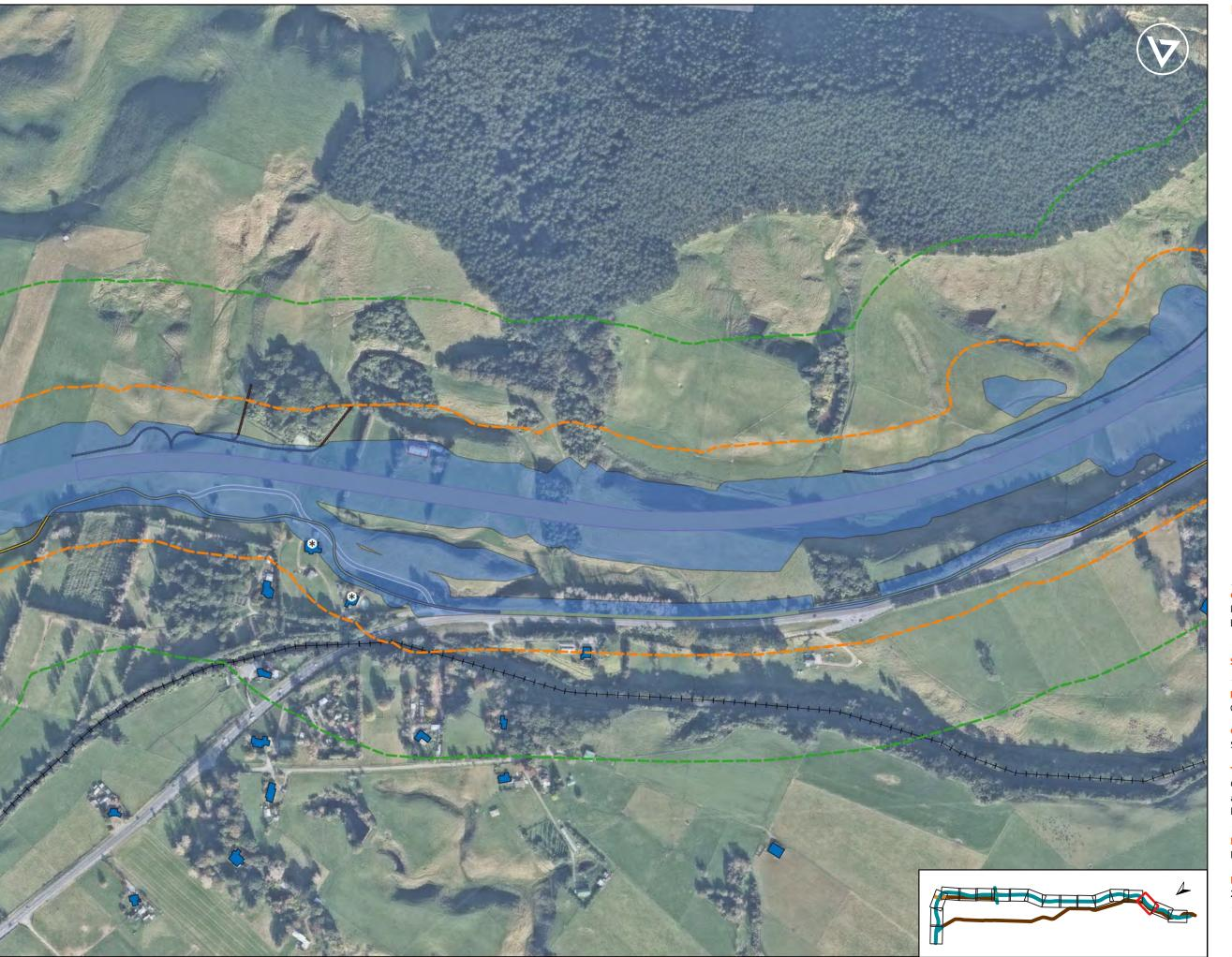
Construction activities and effects areas Figure NV315

Drawn

MS

Date





Proposed Designation

Buildings

* Crown owned

PPFs removed

Activities

Earthworks

Local roads used for site access

Bridges

Yards

Effects areas

Construction buffer (50m)



Construction buffer (200m)

Comments

Imagery (C) Nearmap 2022 Building outlines (C) LINZ 2022

Scale 1:5000

Project

Ōtaki to North of Levin

Stantec (for Waka Kotahi)

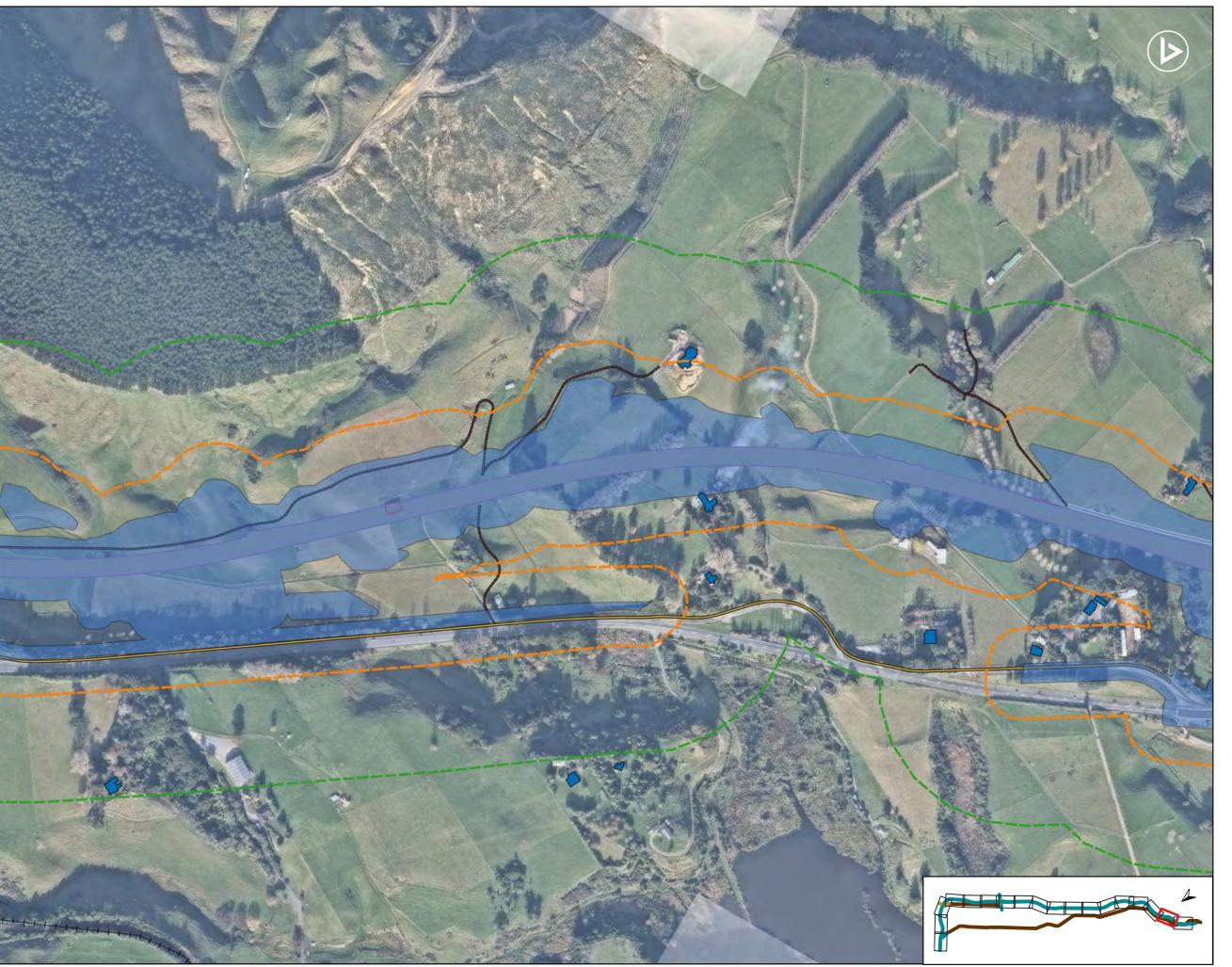
Construction activities and effects areas Figure NV316

Drawn

MS

Date





Proposed Designation

Buildings

* Crown owned

PPFs removed

Activities

Earthworks

Local roads used for site access

Bridges

Yards

Effects areas

Construction buffer (50m)

Construction buffer (200m)

Comments

Imagery (C) Nearmap 2022 Building outlines (C) LINZ 2022

Scale 1:5000

Project

Ōtaki to North of Levin

Stantec (for Waka Kotahi)

Title

Construction activities and effects areas Figure NV317

Drawn

MS

Date





Proposed Designation

Buildings

* Crown owned

PPFs removed

Activities

Earthworks

Local roads used for site access

Bridges Yards

Effects areas

Construction buffer (50m)

Construction buffer (200m)

Comments

Imagery (C) Nearmap 2022 Building outlines (C) LINZ 2022

Scale 1:5000

Project

Ōtaki to North of Levin

Stantec (for Waka Kotahi)

Title

Construction activities and effects areas Figure NV318

Drawn

MS

Date

