

B TYPICAL CROSS SECTION (900 HOLLOWCORE)

405-C1000 SCALE 1 : 100 (A1) 1 : 200 (A3)



GENERAL NOTE

DESIGN SHOWN IS A CONCEPT FOR PURPOSES OF ASSESSING ACTUAL AND POTENTIAL EFFECTS ON THE ENVIRONMENT. ALL INFORMATION SHOWN IS SUBJECT TO FURTHER DESIGN AND THE DETAILS MAY CHANGE WITHIN THE PARAMETERS OF ANY RMA APPROVALS. AREAS AND MEASUREMENTS SUBJECT TO SURVEY.

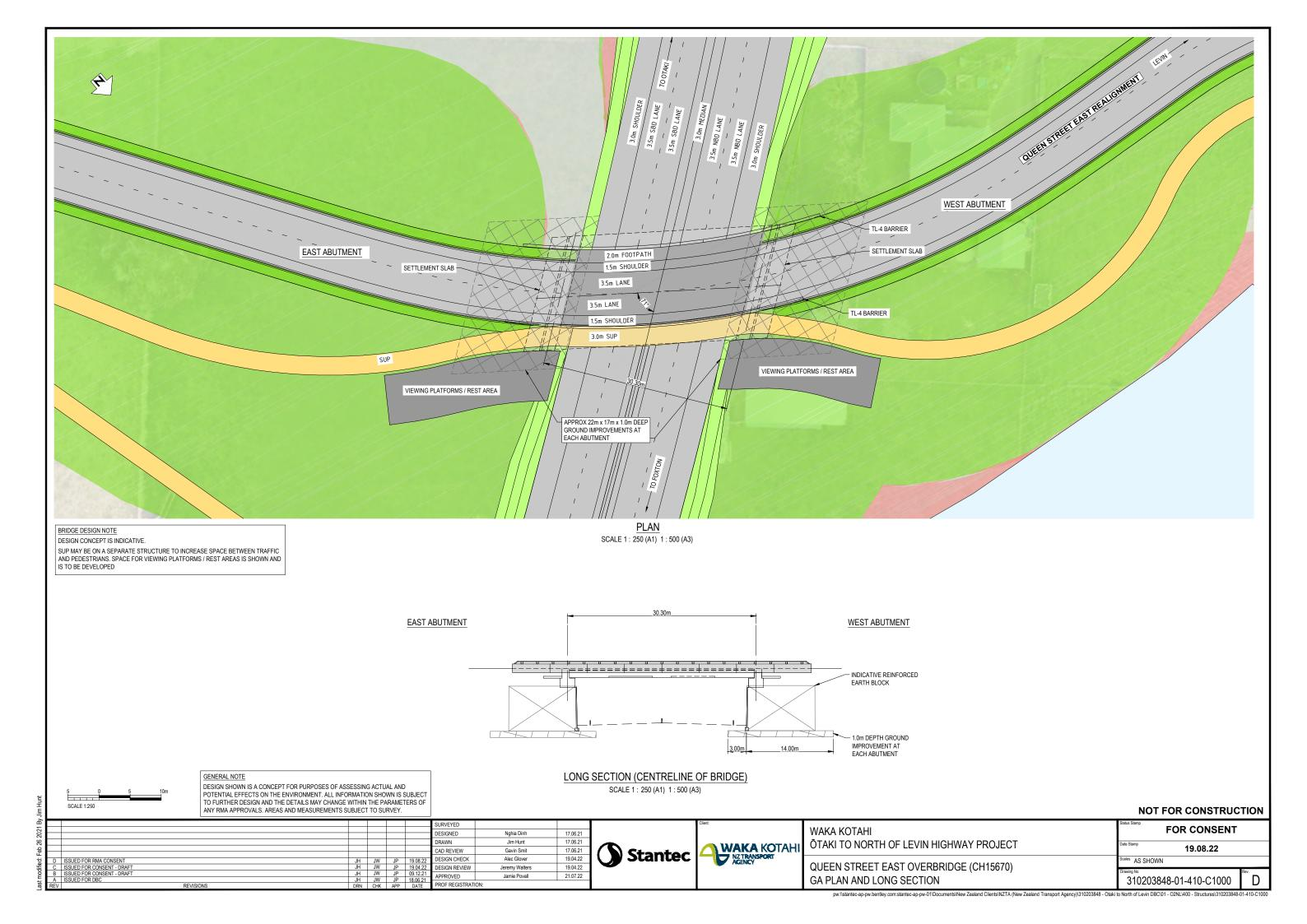
						SURVEYED		
						DESIGNED	Nghia Dinh	17.06.21
						DRAWN	Jim Hunt	17.06.21
						CAD REVIEW	Gavin Smit	17.06.21
D	ISSUED FOR RMA CONSENT	JH	JW	JP	19.08.22	DESIGN CHECK	Alec Glover	19.04.22
С	ISSUED FOR CONSENT - DRAFT	JH	JW	JP		DESIGN REVIEW	Jeremy Walters	19.04.22
В	ISSUED FOR CONSENT - DRAFT ISSUED FOR DBC	JH	JW	JP JP	09.12.21 18.06.21	APPROVED	Jamie Povall	21.07.22
A REV	REVISIONS	DRN	CHK	APP	DATE	PROF REGISTRATI	ON:	

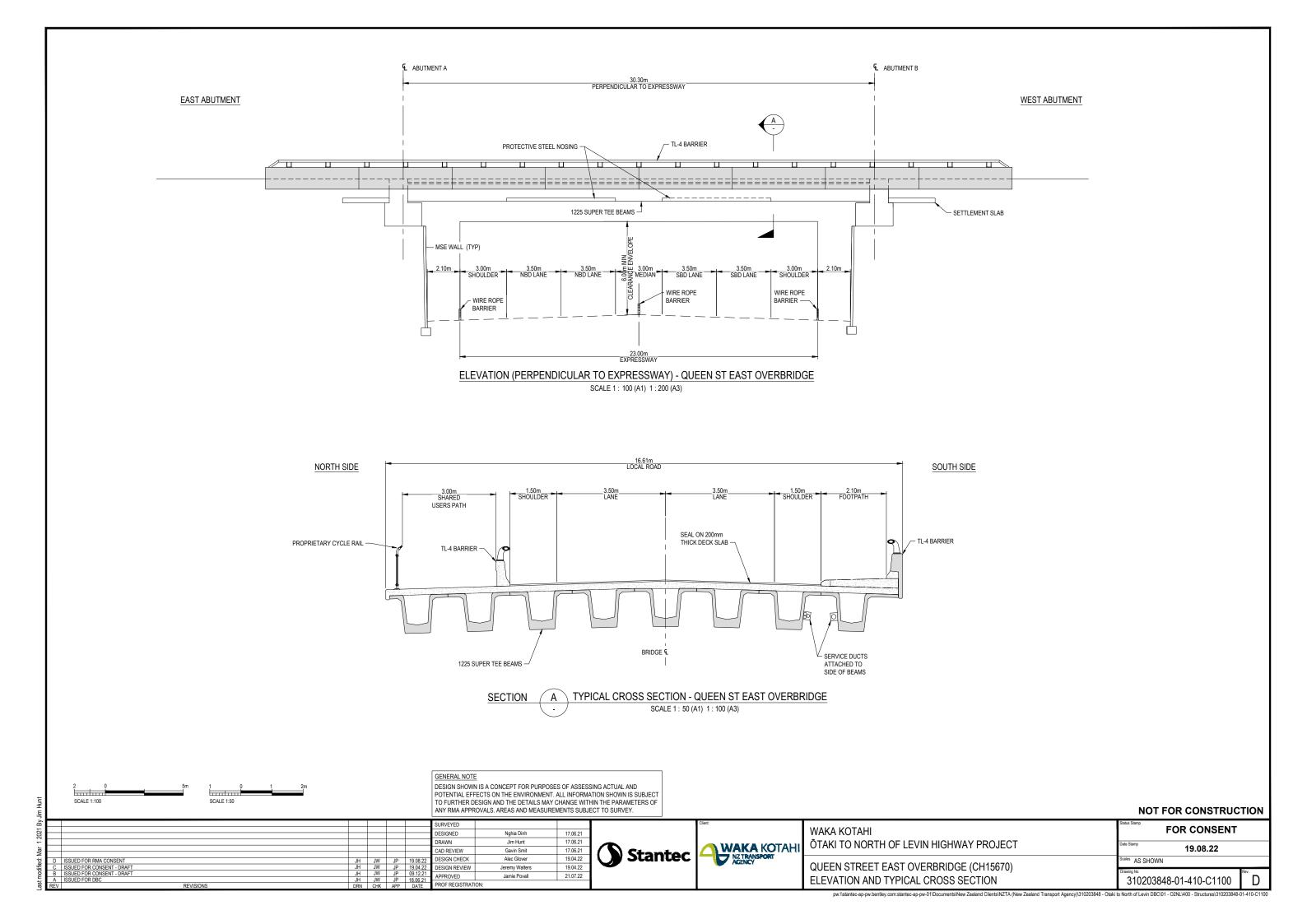


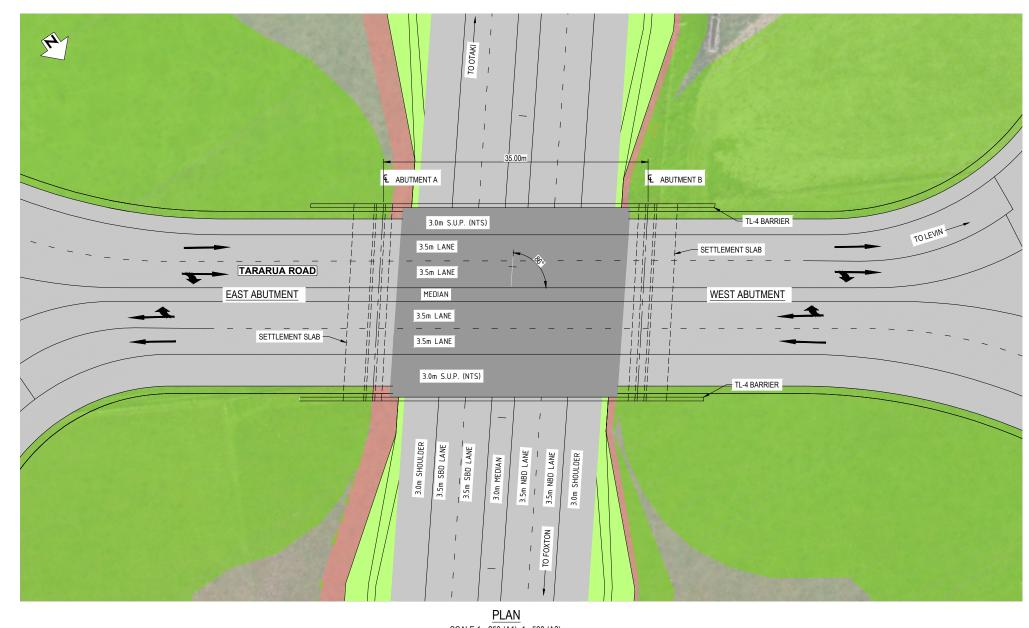


WAKA KOTAHI	FOR CONSENT				
ŌTAKI TO NORTH OF LEVIN HIGHWAY PROJECT	19.08.22				
NIMT RAIL OVERBRIDGE (CH10700)	Scales AS SHOWN				
ELEVATION AND TYPICAL CROSS SECTION	310203848-01-405-C1100 Rev.				

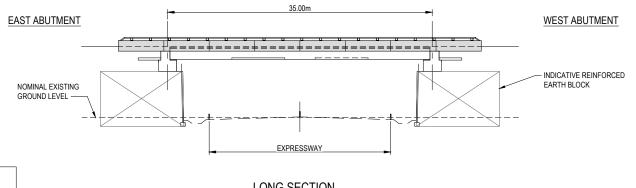
NOT FOR CONSTRUCTION







SCALE 1 : 250 (A1) 1 : 500 (A3)



GENERAL NOTE DESIGN SHOWN IS A CONCEPT FOR PURPOSES OF ASSESSING ACTUAL AND POTENTIAL EFFECTS ON THE ENVIRONMENT. ALL INFORMATION SHOWN IS SUBJECT TO FURTHER DESIGN AND THE DETAILS MAY CHANGE WITHIN THE PARAMETERS OF ANY RMA APPROVALS. AREAS AND MEASUREMENTS SUBJECT TO SURVEY.

LONG SECTION SCALE 1 : 250 (A1) 1 : 500 (A3)

WAKA KOTAHI ŌTAKI TO NORTH OF LEVIN HIGHWAY PROJECT

TARARUA ROAD OVERBRIDGE (CH18250) GA PLAN AND LONG SECTION

Status Stamp	FOR CONSENT							
Date Stamp	19.08.22							
Scales AS SHOWN								

310203848-01-415-C1000

NOT FOR CONSTRUCTION

17.06.21 17.06.21 17.06.21 19.04.22 19.04.22

ESIGNED

CAD REVIEW

DESIGN REVIEW

APPROVED

RAWN

Nghia Dinh

Jim Hunt

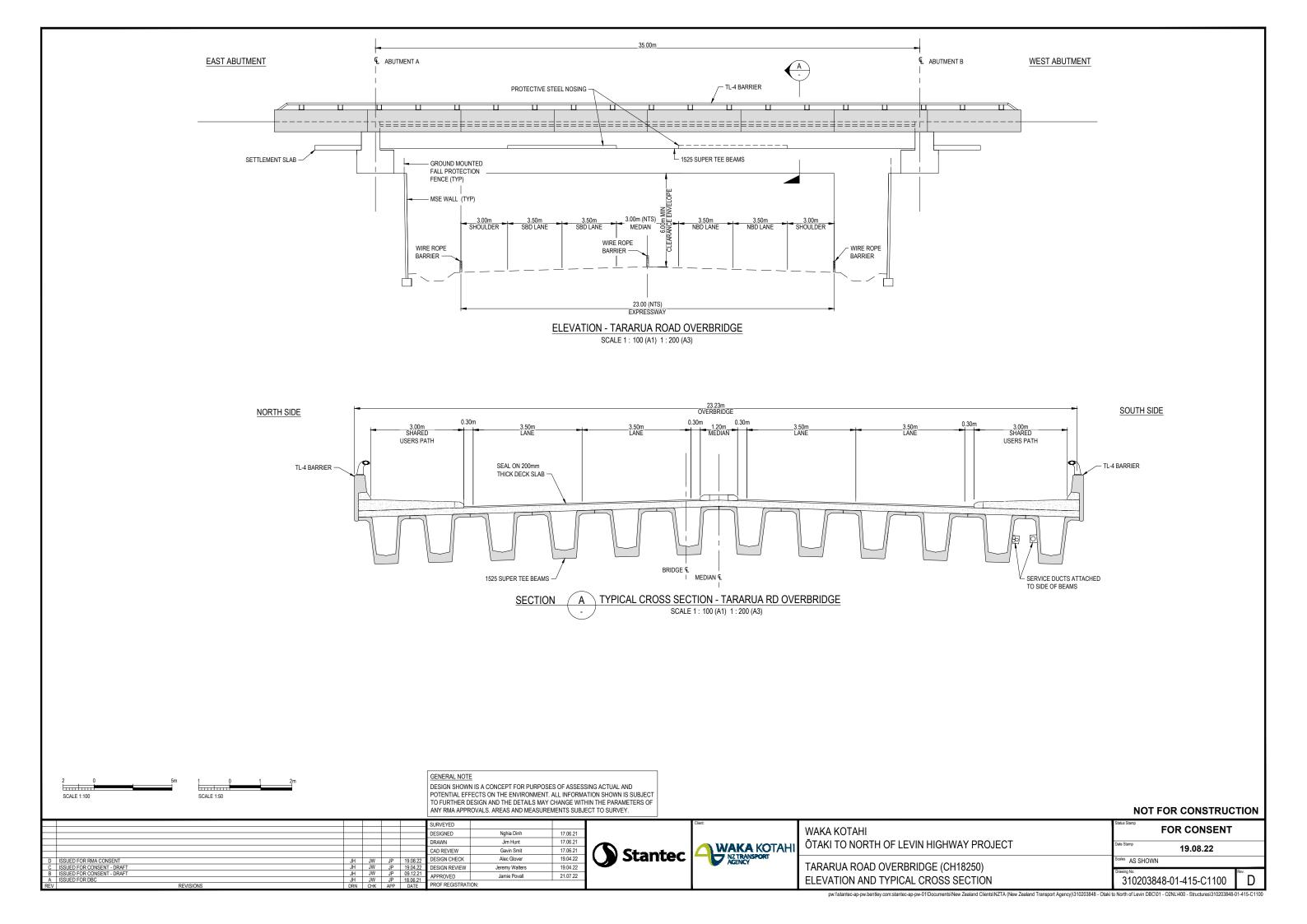
Gavin Smit

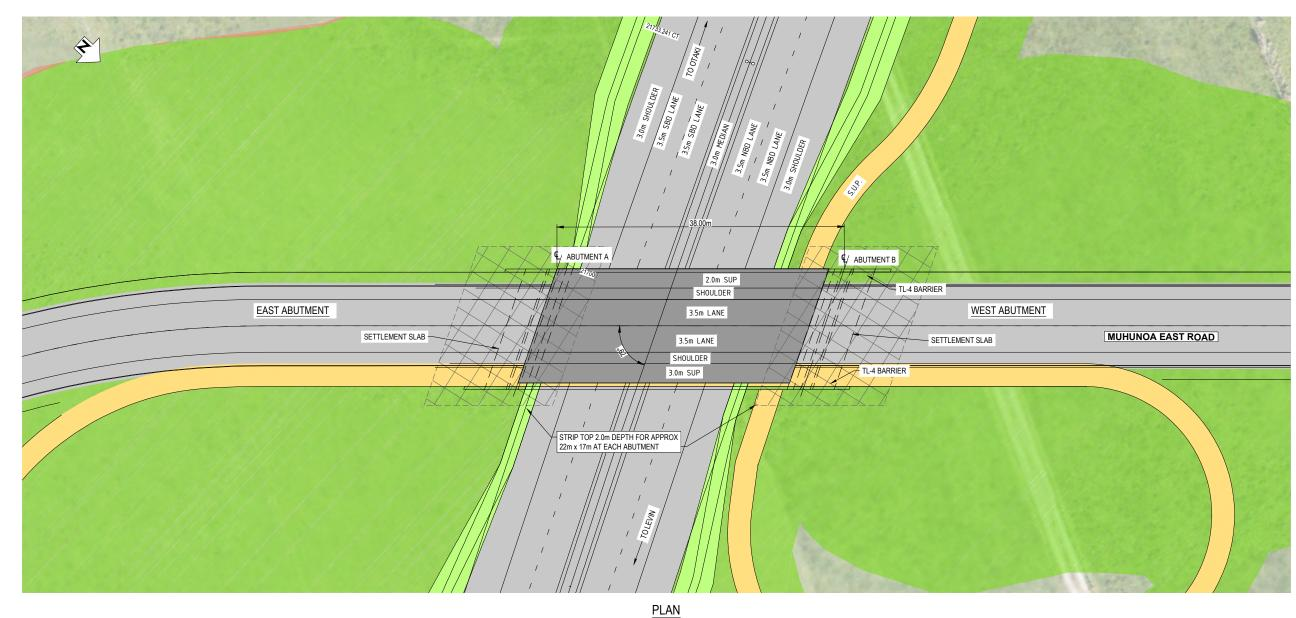
Alec Glover

Jeremy Walters

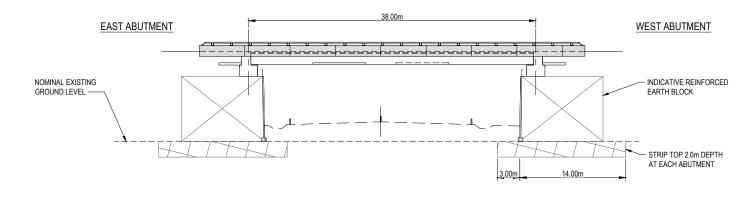
Jamie Povall







SCALE 1 : 250 (A1) 1 : 500 (A3)





GENERAL NOTE DESIGN SHOWN IS A CONCEPT FOR PURPOSES OF ASSESSING ACTUAL AND POTENTIAL EFFECTS ON THE ENVIRONMENT. ALL INFORMATION SHOWN IS SUBJECT TO FURTHER DESIGN AND THE DETAILS MAY CHANGE WITHIN THE PARAMETERS OF ANY RMA APPROVALS. AREAS AND MEASUREMENTS SUBJECT TO SURVEY.

LONG SECTION SCALE 1: 250 (A1) 1:500 (A3)

WAKA KOTAHI ŌTAKI TO NORTH OF LEVIN HIGHWAY PROJECT

MUHUNOA EAST ROAD OVERBRIDGE (CH21500) GA PLAN AND LONG SECTION

FOR CONSENT						
Date Stamp	19.08.22					
Scales AS SHOWN						
Drawing No.		Rev.				

310203848-01-420-C1000

NOT FOR CONSTRUCTION

17.06.21 17.06.21 17.06.21 19.04.22 **Stantec** 19.04.22

ESIGNED

CAD REVIEW

DESIGN REVIEW

APPROVED

RAWN

Nghia Dinh

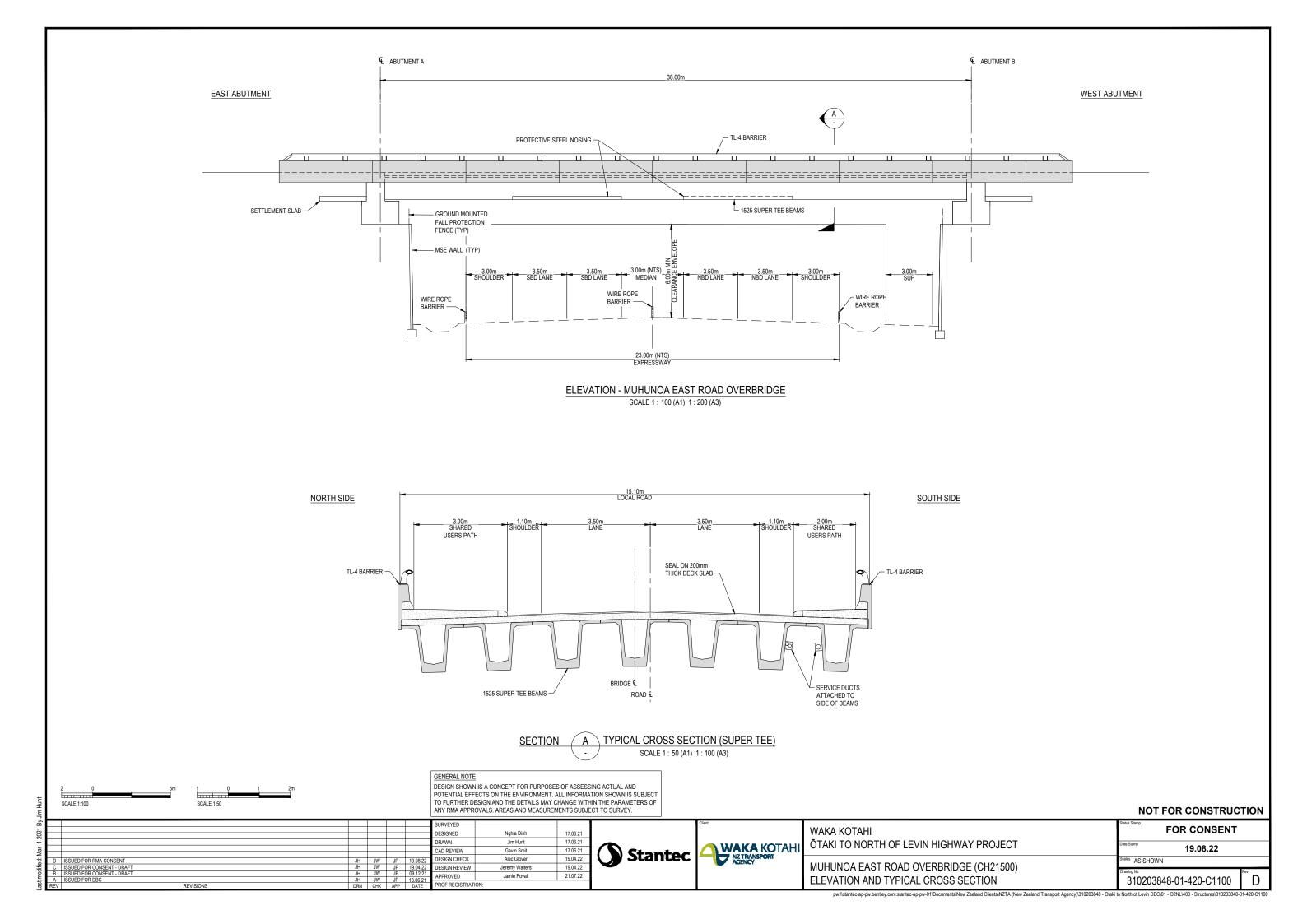
Jim Hunt

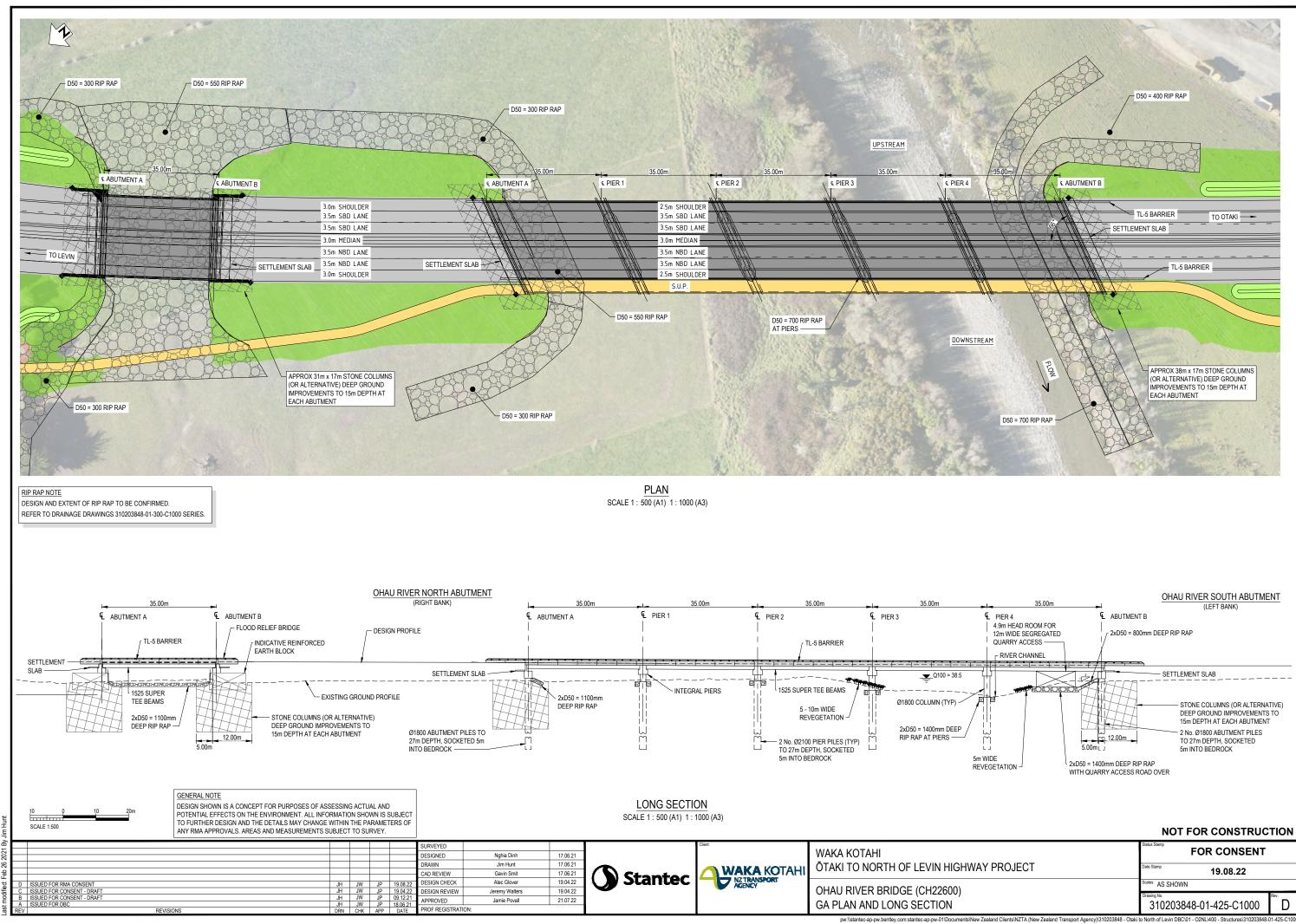
Gavin Smit

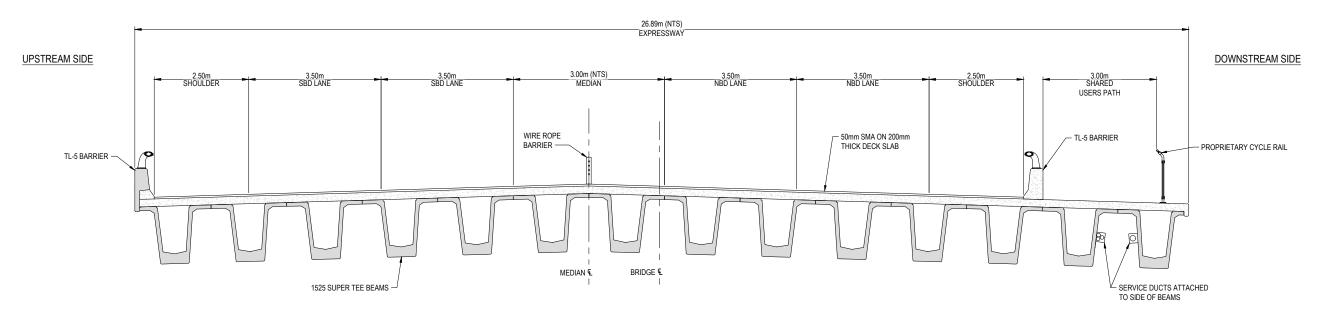
Alec Glover

Jeremy Walters

Jamie Povall

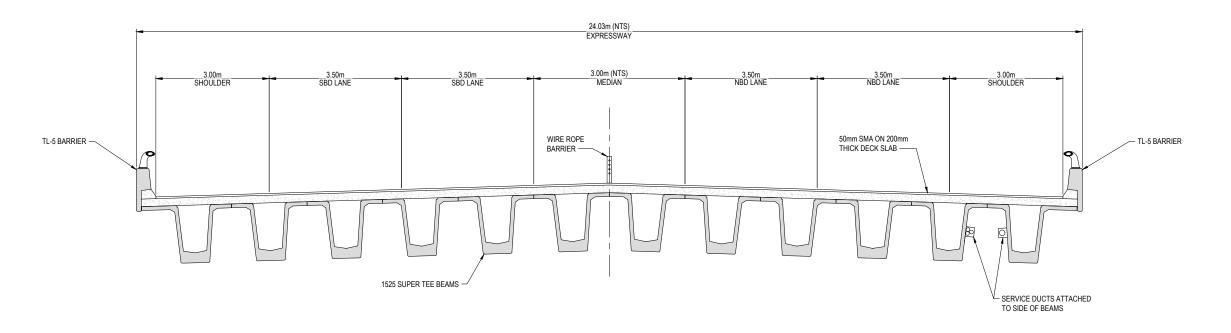






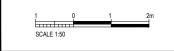
TYPICAL CROSS SECTION - OHAU RIVER BRIDGE

SCALE 1: 50 (A1) 1:100 (A3)



TYPICAL CROSS SECTION - OHAU RIVER FLOOD RELIEF BRIDGE

SCALE 1: 50 (A1) 1:100 (A3)



GENERAL NOTE

DESIGN SHOWN IS A CONCEPT FOR PURPOSES OF ASSESSING ACTUAL AND POTENTIAL EFFECTS ON THE ENVIRONMENT. ALL INFORMATION SHOWN IS SUBJECT TO FURTHER DESIGN AND THE DETAILS MAY CHANGE WITHIN THE PARAMETERS OF ANY RMA APPROVALS. AREAS AND MEASUREMENTS SUBJECT TO SURVEY.

17.06.21	
17.06.21	
17.06.21	
19.04.22	1
19.04.22	
21.07.22	

Nghia Dinh

Jim Hunt

Alec Glover

Jeremy Walters

Jamie Povall

Gavin Smit

DESIGNED

CAD REVIEW

DESIGN REVIEW

APPROVED

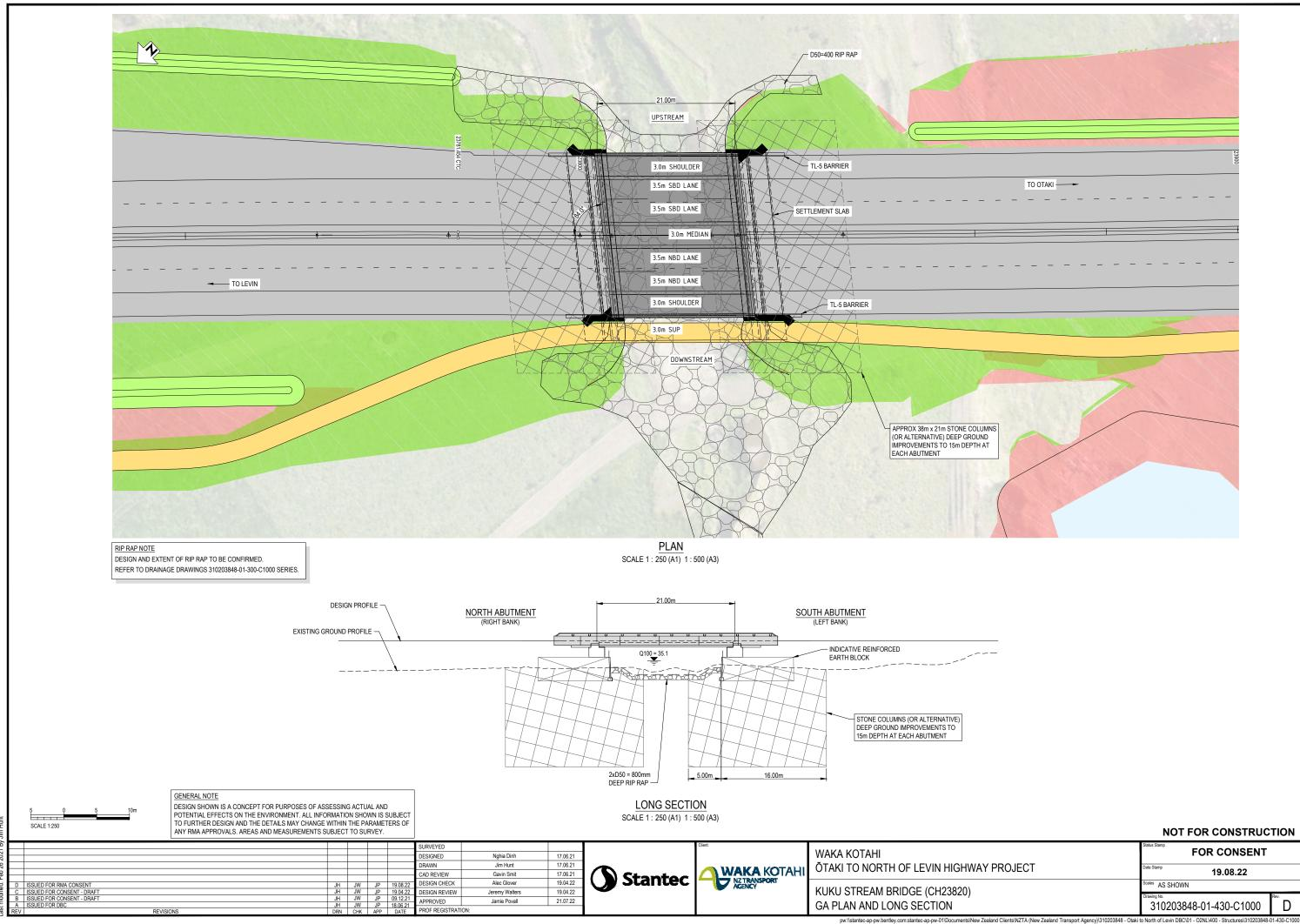
RAWN

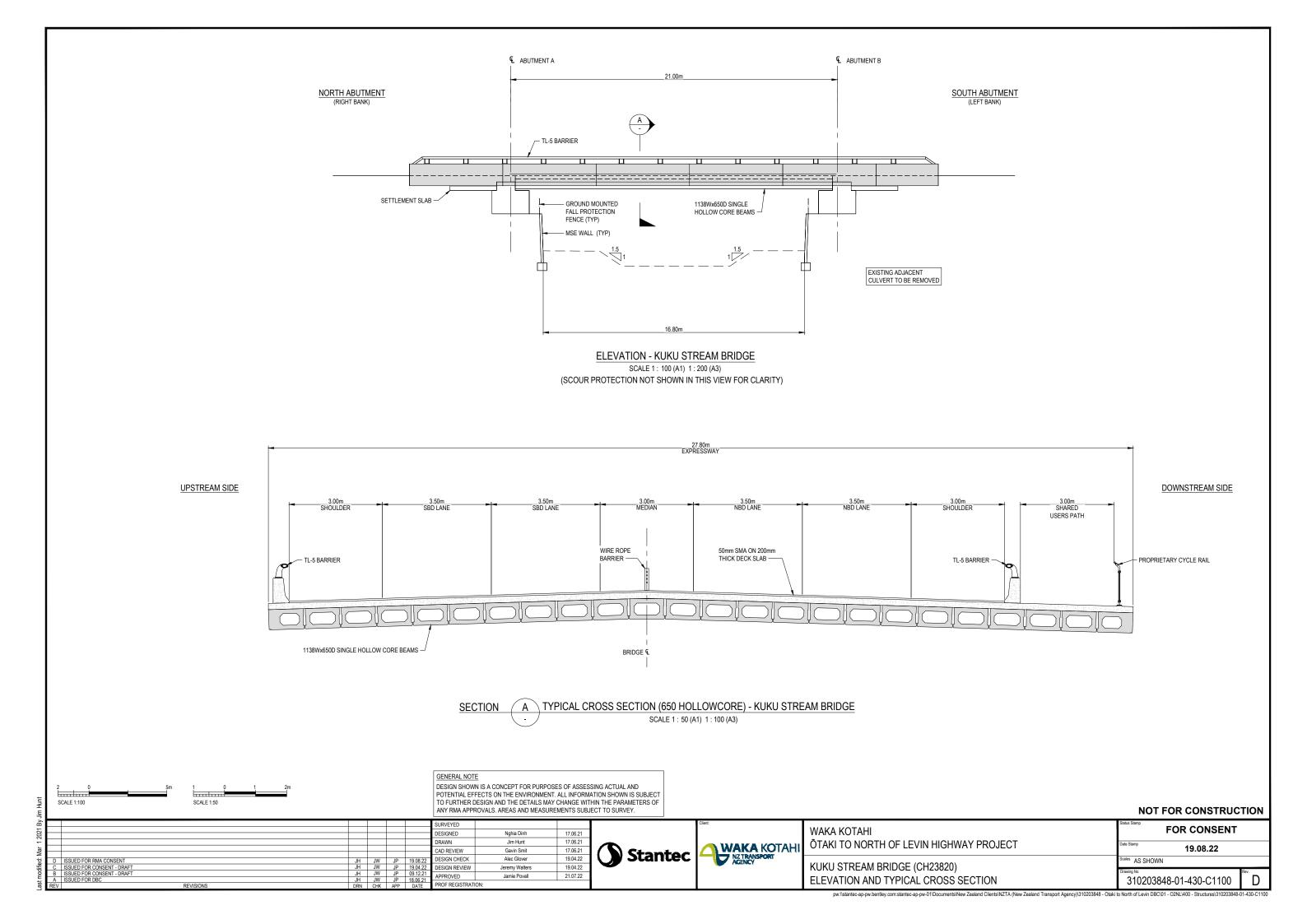
∑ Stantec ∠

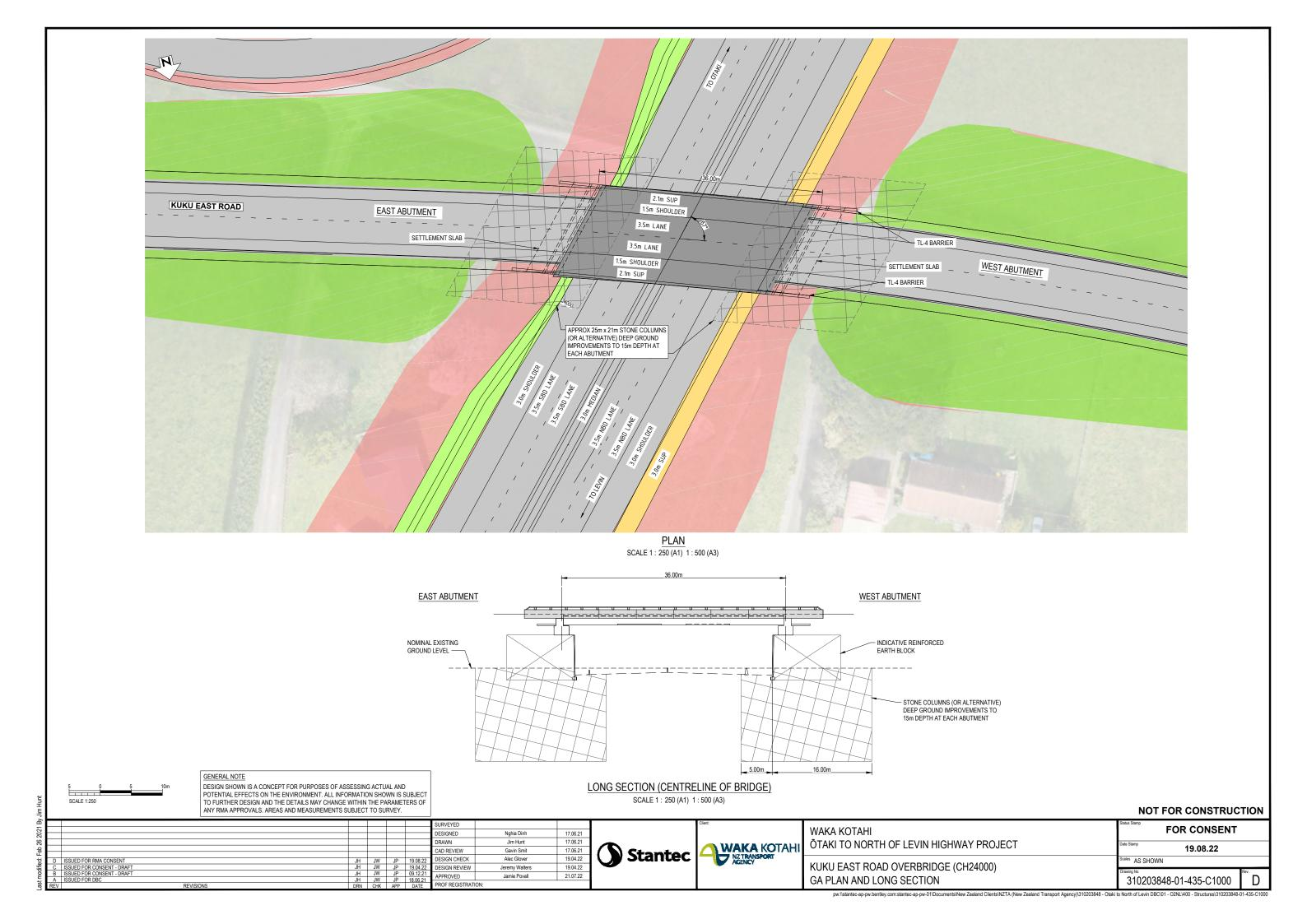
:	WAKA KOTAHI NZTRANSPORT AGENCY
---	--------------------------------------

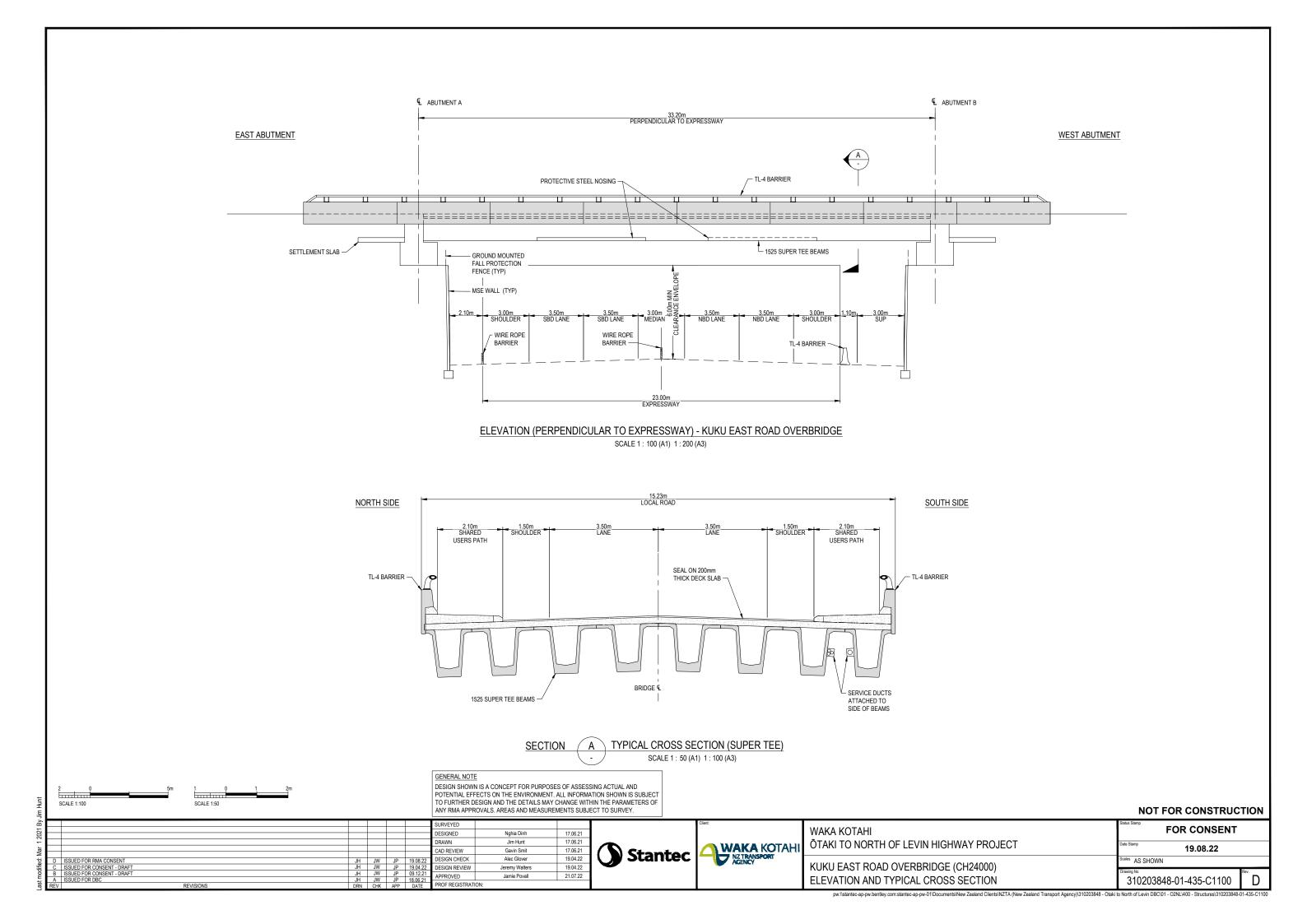
1	WAKA KOTAHI	FOR CONSENT			
I	ŌTAKI TO NORTH OF LEVIN HIGHWAY PROJECT	Date Stamp	19.08.22		
	OHAU RIVER BRIDGE (CH22600)	Scales AS S	HOWN		
	TYPICAL CROSS SECTION	Drawing No. 3102	03848-01-425-C1100	Rev.	

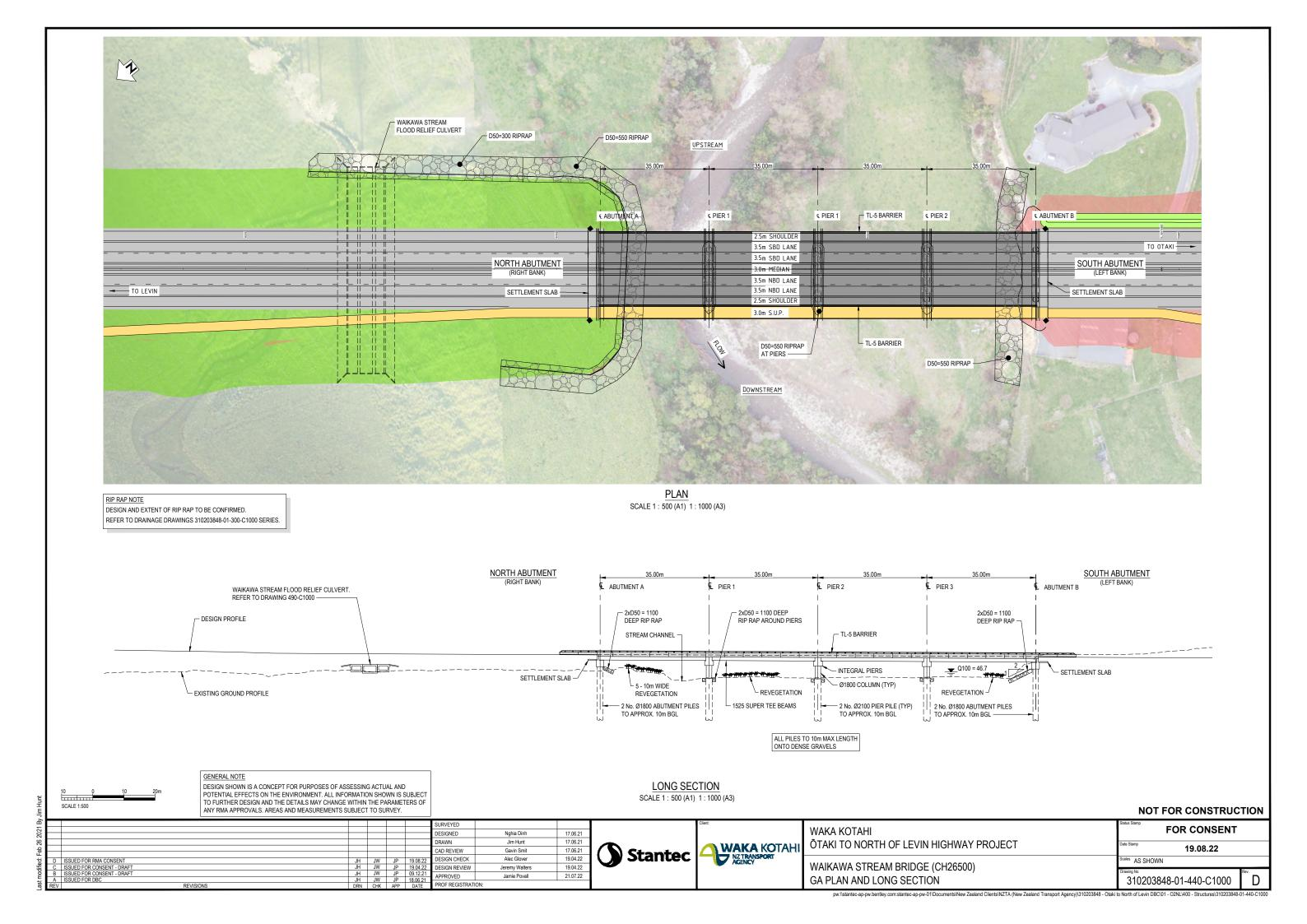
NOT FOR CONSTRUCTION

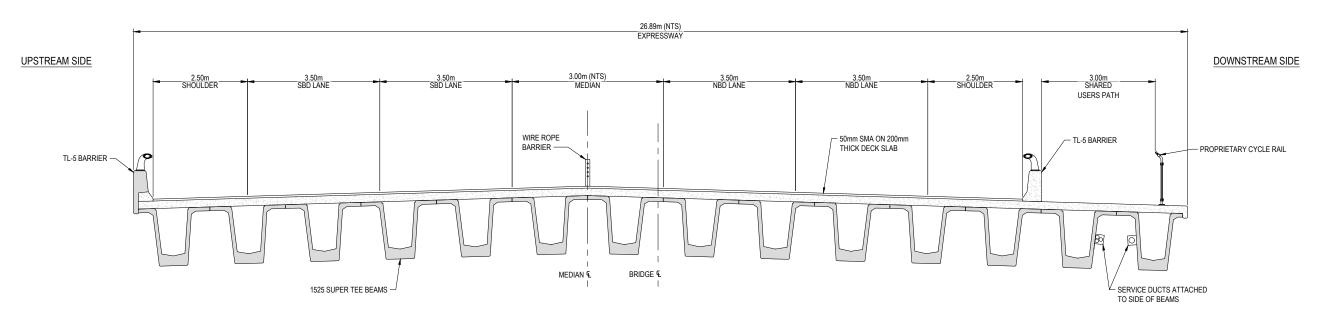












TYPICAL CROSS SECTION - WAIKAWA STREAM BRIDGE

SCALE 1: 50 (A1) 1:100 (A3)



GENERAL NOTE

DESIGN SHOWN IS A CONCEPT FOR PURPOSES OF ASSESSING ACTUAL AND POTENTIAL EFFECTS ON THE ENVIRONMENT. ALL INFORMATION SHOWN IS SUBJECT TO FURTHER DESIGN AND THE DETAILS MAY CHANGE WITHIN THE PARAMETERS OF ANY RMA APPROVALS. AREAS AND MEASUREMENTS SUBJECT TO SURVEY.

						SURVEYED		
						DESIGNED	Nghia Dinh	17.06.21
						DRAWN	Jim Hunt	17.06.21
						CAD REVIEW	Gavin Smit	17.06.21
D	ISSUED FOR RMA CONSENT	JH	JW	JP	19.08.22	DESIGN CHECK	Alec Glover	19.04.22
	ISSUED FOR CONSENT - DRAFT	JH	JW	JP	19.04.22	DESIGN REVIEW	Jeremy Walters	19.04.22
	ISSUED FOR CONSENT - DRAFT	JH	JW	JP	09.12.21	APPROVED	Jamie Povall	21.07.22
REV	ISSUED FOR DBC REVISIONS	DRN	JW	JP APP	18.06.21 DATE	PROF REGISTRATI	ON:	





	NOT FOR CONSTRUCTION
WAKA KOTAHI	FOR CONSENT
ŌTAKI TO NORTH OF LEVIN HIGHWAY PROJECT	Date Stamp 19.08.22
WAIKAWA STREAM BRIDGE (CH26500)	Scales AS SHOWN
TYPICAL CROSS SECTION	310203848-01-440-C1100 D

